



#### **PREPARED FOR:**

WESTERVELT ECOLOGICAL SERVICES 3636 AMERICAN RIVER DRIVE, SUITE 120 SACRAMENTO, CALIFORNIA 95864

PREPARED BY:

GEOCON CONSULTANTS, INC. 3160 GOLD VALLEY DRIVE, SUITE 800 RANCHO CORDOVA, CALIFORNIA 95742 Westervelt Ecological services



DECEMBER 2023

GEOCON PROJECT NO. S1701-07-03

GEOTECHNICAL 🔳 ENVIRONMENTAL 🔳 MATERIALS 📉

Project No. S1701-07-03 December 19, 2023

Westervelt Ecological Services, LLC 3636 American River Drive, Suite 120 Sacramento, CA 95864

Attn: Angela Lagneaux, Senior Conservation Planner

#### Subject: PHASE I ENVIRONMENTAL SITE ASSESSMENT UPDATE REPORT CACHE SLOUGH MITIGATION BANK SOLANO COUNTY, CALIFORNIA

Reference: *Phase I Environmental Site Assessment, Powell Property, Solano County, California,* Geocon Project No. S1701-03-01, February 12, 2019.

Phase I Environmental Site Assessment Update, Proposed Cache Slough Mitigation Bank, Solano County, California, Geocon Project No. S1701-03-02, August 26, 2022 (Revised October 3, 2022).

Ms. Lagneaux:

In accordance with *Consultant Services Agreement* between Westervelt Ecological Services, LLC (WES) and Geocon Consultants, Inc. (Geocon), executed on November 16, 2023, Geocon has performed a Phase I Environmental Site Assessment (ESA) Update of the "Cache Slough Mitigation Bank" (the site) located along State Route 84 in Solano County, California. We performed an initial Phase I ESA of the site in February 2019 and a Phase I ESA Update in August 2022 (revised October 2022), and presented our findings in the referenced Phase I ESA and update reports. The enclosed report describes the Phase I ESA Update and presents our findings, opinions, and conclusions.

We performed the Phase I ESA Update for WES to assess the site for the potential presence of recognized environmental conditions (REC) as defined by ASTM International (ASTM) *Designation E1527-21 – Standard Practice for Environmental Site Assessments: Phase I Environmental Site Assessment Process.* The Code of Federal Regulations (CFR) *Standards and Practices for All Appropriate Inquiries* (AAI; CFR Title 40, Part 312) identifies ASTM *Designation E1527-21* as an acceptable guidance document for performing a Phase I ESA that satisfies the federal requirements for AAI under Sections 101(35)(B)(ii) and (iii) of the Comprehensive Environmental Response, Compensation, and Liability Act. We understand that searches for recorded environmental cleanup liens (required by CFR Title 40 312.25) will be performed by a title company or other real estate professional and not as part of this Phase I ESA Update.

We appreciate the opportunity to have performed this Phase I ESA Update for WES. Please contact us if you have any questions concerning the report and our findings or if we may be of further service.

Sincerely,

GEOCON CONSULTANTS, INC.

Kristopher Williams, GIT Staff Geologist

John Juhrend, PE, CEG Senior Engineer

#### TABLE OF CONTENTS

PHAS	SE I EN	VIRONMENTAL SITE ASSESSMENT UPDATE REPORT	PAGE
1.0	INTR 1.1 1.2 1.3 1.4 1.5	CODUCTION Purpose and Definitions Phase I ESA Principles Scope of Services Report Limitations Data Gaps and Significant Data Gaps	
2.0	SITE 2.1 2.2 2.3 2.4 2.5	<ul> <li>DESCRIPTION</li> <li>Location and Legal Description</li> <li>Site and Vicinity General Characteristics</li> <li>2.2.1 Topography</li> <li>2.2.2 Geologic Conditions</li> <li>2.2.3 Soil Conditions</li> <li>2.2.4 Hydrologic and Hydrogeologic Conditions</li> <li>Current and Planned Uses of the Site</li> <li>Descriptions of Structures, Roads, Other Improvements on the Site</li> <li>Current Uses of Adjoining and Adjacent Properties</li> </ul>	5 6 6 6 7 7 7 8
3.0	USEF 3.1 3.2 3.3 3.4 3.5 3.6 3.7 3.8	R-PROVIDED INFORMATION Title, Appraisal and Sale Agreement Records Environmental Liens or Activity and Use Limitations Specialized Knowledge Commonly Known or Reasonably Ascertainable Information Valuation Reduction for Environmental Issues Owner, Property Manager, and Occupant Information Reason for Performing Phase I ESA Update Previous Documents	8 8 9 9 9 9 9 9 9 9 9 9
4.0	REC0 4.1 4.2 4.3	ORDS REVIEW	10 11 11 12 12 12 12 13 13 13
5.0	HIST 5.1 5.2 5.3	ORICAL USE Aerial Photographs Topographic Maps City Directories	
6.0	SITE 6.1 6.2 6.3	RECONNAISSANCE Methodology and Limiting Conditions Site Setting Onsite Survey 6.3.1 Open Space and Rangeland 6.3.2 Natural Gas Well 6.3.3 Monitoring Wells	

#### TABLE OF CONTENTS (continued)

	6.4	Offsite Survey	
	6.5	Features, Activities, Uses, and Conditions Not Observed To Be Present	19
7.0	INTE	RVIEWS	20
8.0	FIND	INGS AND CONCLUSIONS	
9.0	REFE	RENCES	22
10.0	QUA	LIFICATIONS	

#### FIGURES

- Site Location Map 1.
- 2. Site Plan

PHOTOGRAPHS (1 through 26)

#### APPENDICES

- Assessor's Parcel Maps User Questionnaire A.
- B.
- C.
- EDR Radius Map with GeoCheck EDR Historical Aerial Photographs EDR Historical Topographic Maps D.
- E.
- F.
- City Directories Owner/Occupant Questionnaire G.

## PHASE I ENVIRONMENTAL SITE ASSESSMENT UPDATE REPORT

## 1.0 INTRODUCTION

Geocon Consultants, Inc. (Geocon) has performed a Phase I Environmental Site Assessment (ESA) Update of the "Cache Slough Mitigation Bank" (the site) located along State Route 84 in Solano County, California. We performed the Phase I ESA Update for Westervelt Ecological Services, LLC (WES) to assess the site for the potential presence of recognized environmental conditions (REC) pursuant to guidelines established by ASTM International (ASTM) Designation *E1527-21 – Standard Practice for Environmental Site Assessments: Phase I Environmental Site Assessment Process* and to identify any changes in site uses and conditions since our previous Phase I ESA Update in August 2022 (Geocon, 2022). We performed the Phase I ESA Update as part of WES's environmental due diligence prior to WES incorporating the Phase I ESA Update report into WES' prospectus for the Cache Slough mitigation bank on the site.

This report describes the Phase I ESA methodology and presents our findings, opinions, and conclusions. The report is organized as follows:

- Section 1.0 describes the purpose and objectives of the Phase I ESA Update, defines terms, and describes the Phase I ESA Update services, limitations, and identified data gaps;
- Section 2.0 describes the site's physical setting and conditions;
- Section 3.0 summarizes information provided by WES as the "user" of the Phase I ESA Update;
- Section 4.0 summarizes readily available records for the site and surrounding properties that we obtained from regulatory and administrative agencies and other sources;
- Section 5.0 describes the historical use of the site and surrounding area ascertained from historical records and information sources;
- Section 6.0 describes the site and surrounding properties and facilities from our observations during the site reconnaissance;
- Section 7.0 summarizes information obtained from interviews of persons familiar with the site;
- Section 8.0 presents our findings and conclusions regarding RECs and recommendations for further environmental assessment, if any;
- Section 9.0 lists the references cited in this Phase I ESA Update report; and
- Section 10.0 provides a qualifications statement from the environmental professional responsible for the Phase I ESA Update and report.

#### 1.1 Purpose and Definitions

The purpose of the Phase I ESA Update was to identify evidence or indications of RECs, or other qualified RECs, at the site as defined by ASTM *Designation E1527-21*. ASTM *Designation E1527-21* defines an REC as "(1) the presence of hazardous substances or petroleum products in, on, or at the subject property due to a release to the environment; (2) the likely presence of hazardous substances or

petroleum products in, on, or at the subject property due to a release or likely release to the environment; or (3) the presence of hazardous substances or petroleum products in, on, or at the subject property under conditions that pose a material threat of a future release to the environment. A de minimis condition is not a recognized environmental condition." "Release" refers to an unauthorized release of a petroleum product or hazardous substance to the environment - i.e., the ground surface, soil, soil vapor, groundwater, or surface water on the site. De minimis conditions are further described as "a condition related to a release that generally does not present a threat to human health or the environment and that generally would not be the subject of an enforcement action if brought to the attention of appropriate governmental agencies. A condition determined to be a de minimis condition."

ASTM *Designation E1527-21* also defines "historical" and "controlled" RECs (HREC and CREC, respectively). An HREC is defined as "a previous release of hazardous substances or petroleum products affecting the subject property that has been addressed to the satisfaction of the applicable regulatory authority or authorities and meeting unrestricted use criteria established by the applicable regulatory authority or authorities without subjecting the subject property to any controls (for example, activity and use limitations or other property use limitations)." A CREC is defined as "recognized environmental condition affecting the subject property that has been addressed to the satisfaction of the applicable regulatory authority or authorities with hazardous substances or petroleum products allowed to remain in place subject to implementation of required controls (for example, activity and use limitations)." An HREC is not an REC if a property meets current standards for unrestricted residential use. A CREC remains an REC by definition when a property does not meet the unrestricted residential use requirement unconditionally.

We define a "potential environmental concern" as a past use of the site or adjoining or adjacent property that may have involved the use, storage, and/or release of hazardous substances or petroleum products that could have impacted the site, but for which there are no records or other information to confirm that use, storage, or release. An example would be the possible application of pesticides to an agricultural field (i.e., irrigated row crop or orchard), but for which there are no records of such application or confirmation from a knowledgeable person (i.e., site owner/occupant/operator) that pesticides were used at the site.

The Code of Federal Regulations (CFR) *Standards and Practices for All Appropriate Inquiries* (AAI; CFR Title 40, Part 312) identifies ASTM *Designation E1527-21* as an acceptable guidance document for performing a Phase I ESA update that satisfies the federal requirements for AAI under Sections 101(35)(B)(ii) and (iii) of the Comprehensive Environmental Response, Compensation, and Liability Act (CERCLA). The purpose of AAI is to meet some of the requirements to qualify for certain landowner liability protections under CERCLA. We understand that a title company or other real estate professional will search for recorded environmental cleanup liens and activity and use limitations (AUL) as required by CFR Title 40 312.25, as we did not search for them as part of this Phase I ESA Update.

#### 1.2 Phase I ESA Principles

The following principles are an integral part of ASTM Designation E1527-21:

- "Uncertainty Not Eliminated No environmental site assessment can wholly eliminate uncertainty regarding the potential for recognized environmental conditions in connection with a subject property. Performance of this practice is intended to reduce, but not eliminate, uncertainty regarding the potential for recognized environmental conditions in connection with a subject property, and this practice recognizes reasonable limits of time and cost."
- "Not Exhaustive All Appropriate Inquiries does not mean an exhaustive assessment of a property. There is a point at which the cost of information obtained or the time required to gather it outweighs the usefulness of the information and, in fact, may be a material detriment to the orderly completion of transactions. One of the purposes of this practice is to identify a balance between the competing goals of limiting the costs and time demands inherent in performing an environmental site assessment and the reduction of uncertainty about unknown conditions resulting from additional information."
- "Level of Inquiry is Variable Not every property will warrant the same level of assessment. Consistent with good commercial and customary standards and practices as defined at 42 [United States Code] § 9601(35)(B), the appropriate level of environmental site assessment will be guided by the type of property subject to assessment, the expertise and risk tolerance of the user, future intended uses of the subject property disclosed to the environmental professional, and the information developed in the course of the inquiry."
- **"Comparison with Subsequent Inquiry** It should not be concluded or assumed that an inquiry was not all appropriate inquiries merely because the inquiry did not identify recognized environmental conditions in connection with a subject property. Environmental site assessments must be evaluated based on the reasonableness of judgments made at the time and under the circumstances in which they were made. Subsequent environmental site assessments should not be considered valid standards to judge the appropriateness of any prior assessment based on hindsight, new information, use of developing technology or analytical techniques, or other factors."
- **"Point in Time** The environmental site assessment is based upon conditions at the time of completion of the individual environmental site assessment elements." The following table lists the Phase I ESA elements and the date they were completed:

Phase I ESA Element	Report Section	Completion Date
Physical Setting Resources	2.0	December 18, 2023
User's Responsibilities	3.0	November 16, 2023
Government Records	4.0	December 18, 2023
Historical Records	5.0	December 18, 2023
Site Reconnaissance	6.0	November 28, 2023
<b>Owner/Operator/Occupant Interviews</b>	7.0	November 28, 2023
Local Government Official Interviews	4.0	November 27, 2023
Evaluation and Report	8.0	December 19, 2023

Note: **Bold** = Phase I ESA elements that are included in the presumed viability of this report as defined by ASTM *Designation E1527-21* Section 4.6.

Therefore, the information contained herein is valid as of November 28, 2023, and will require an update after 180 days to reflect updated records and another site reconnaissance to assess current site conditions.

# 1.3 Scope of Services

Geocon's Proposal No. LS-23-451 dated November 15, 2023, (included as an attachment to WES's *Consultant Services Agreement*, executed on November 16, 2023) describes the services for this Phase I ESA Update. We performed the services as outlined in our proposal with the exception that we did not review Sanborn Fire Insurance Maps (Sanborn maps) as Environmental Data Resources, Inc. (EDR) indicated that Sanborn map coverage does not exist for the site and vicinity. The main components of a Phase I ESA Update and their objectives, pursuant to ASTM *Designation E1527-21*, include the following:

- **Physical Setting:** We reviewed various references to obtain information concerning the topographic, geologic, and hydrologic/hydrogeologic characteristics of the site and vicinity. Such information may be indicative of the direction and/or extent that a contaminant could be transported in the event of a spill or release on or near the site.
- **Records Review:** We reviewed publicly available federal, state, and local regulatory agency records to obtain information that could potentially help identify RECs at or potentially affecting the site.
- Site History: We reviewed historical information sources to assess previous uses of the site and surrounding area and identify those that could have led to RECs on the site. Those information sources included historical aerial photographs, topographic maps, and city directories. In addition, we conducted interviews with persons who were expected to be reasonably knowledgeable about historical and/or current uses and conditions at of the site.
- Site Reconnaissance: We performed a site reconnaissance to observe site uses and conditions for evidence or indications of RECs. We viewed adjoining and adjacent offsite properties and features solely from the vantage of the site and public thoroughfares.

# 1.4 Report Limitations

We prepared this Phase I ESA Update report exclusively for WES. The information obtained is only relevant for the latest of the dates of the records reviewed, the latest site visit, and completion of interviews with governmental officials and/or site owner(s), occupant(s), and/or operator(s) as cited in Section 1.2.

WES should recognize that a Phase I ESA Update is not a comprehensive site characterization and should not be construed as such. The findings and conclusions presented in this report are predicated on the site reconnaissance, information in the specified regulatory records, and information regarding the historical usage of the site, as presented in this report. WES should also understand that we did not assess the site for wetlands or perform testing (sample collection and laboratory analysis) for asbestos-containing building materials, lead-containing paint, lead in drinking water, radon, mercury and other contaminants related to mining, methane, mold, per- and polyfluoroalkyl substances, or potential naturally occurring hazards such as asbestos and arsenic as part of this Phase I ESA Update. The Phase I ESA Update did not include sample collection and laboratory analysis, nor did it include the evaluation of regulatory compliance, cultural and historical resources, industrial hygiene, health and safety, ecological resources, endangered species, air quality or geologic hazards. The information provided in this report is not meant to eliminate the risk involved in property transactions. No guarantee or warranty of the results of the Phase I ESA Update is expressed or implied by this report or any subsequent reports, correspondence, or consultation. We strived to conduct the services summarized herein in accordance with the local standard of care in the geographic region at the time the services were rendered.

#### 1.5 Data Gaps and Significant Data Gaps

A data gap is defined by ASTM *Designation E1527-21* as "a lack of or inability to obtain information required by this practice despite good faith efforts by the environmental professional to gather such information." Data gaps could include such things as insufficient historical information, the inability to interview persons with direct site knowledge (e.g., the owner(s), past owner(s), tenants, workers, etc.) or the lack of access to all parts of a site during the site reconnaissance. As described in Section 1.3, we did not review Sanborn maps for the site as EDR indicated that Sanborn map coverage does not exist for the site and vicinity. However, we were able to review other sufficient historical information and therefore do not consider the lack of Sanborn map coverage a data gap. We identified no data gaps during this Phase I ESA Update.

A "significant" data gap is defined by ASTM *Designation E1527-21* as "a data gap that affects the ability of the environmental professional to identify a recognized environmental condition." These data gaps are significant if "other information and/or professional experience raises reasonable concerns involving the effects of that data gap on the ability of the environmental professional to render an opinion regarding whether conditions exist that are indicative of recognized environmental conditions or controlled recognized environmental conditions." We identified no significant data gaps during this Phase I ESA Update.

#### 2.0 SITE DESCRIPTION

This section describes the location and physical characteristics of the site including its size, topography, geologic, soil, and hydrogeologic conditions.

#### 2.1 Location and Legal Description

The site is adjacent to the northwest of State Route (SR) 84/River Road in Solano County, California. The site is situated on the northwestern side of Cache Slough and straddles the eastern city limit of the City of Rio Vista west and southwest of the site (Figure 1).

Within the Public Land Survey System of California, the site is in the southwest quarter of Section 17, the southeast quarter of Section 18, the northeast quarter of Section 19, and the northwest quarter of Section 20 of Township 4 North, Range 3 East, Mount Diablo Base and Meridian.

The site is identified by Solano County assessor's parcel numbers 0177-110-260, 0177-150-010, and 0177-110-130; currently owned by WES. Parcel maps depicting the site are in Appendix A.

# 2.2 Site and Vicinity General Characteristics

The approximate 363-acre site is predominately livestock grazing land (rangeland) and marshland. The site is in the western portion of the Sacramento-San Joaquin River Delta (the delta). The site is surrounded by similar wetland and delta farmland, and commercial/industrial development on the adjoining and adjacent properties west and southwest of the site (Figure 2). The confluence of the Sacramento River and Cache Slough is adjacent to the southeast of the site.

# 2.2.1 Topography

The topography of the site is characterized as generally flat-lying with elevations ranging from approximately mean sea level (MSL, 0 feet) to approximately 10 feet above MSL (United States Geological Survey [USGS], 2022). Onsite levees are depicted along a canal and along the western and southeastern site boundaries with top-of-levee elevations up to approximately 20 feet above MSL (USGS, 1993).

# 2.2.2 Geologic Conditions

We obtained site geologic information from a variety of sources including:

- CalGEM online mapping system (CalGEM, 2023);
- California Geology (Harden, 2003);
- Geologic Map of the Sacramento Quadrangle, (California Division of Mines and Geology [CDMG], 1981);
- Note 36, California Geomorphic Provinces (California Geological Survey [CGS], 2002); and
- 2010 Fault Activity Map of California (CGS, 2010).

Following are summaries of pertinent information obtained.

# 2.2.2.1 Geomorphic Region

The site is located in the southern Sacramento Valley, which is in the northern portion of the Great Valley geomorphic province of California. The Great Valley is a sedimentary basin between the Sierra Nevada mountains and Cascade Range on the east and the Coast Ranges on the west. The Great Valley is filled with a thick sequence of Jurassic- to Recent-age sedimentary deposits both continental and marine in origin (CGS, 2002 and Harden, 2003).

# 2.2.2.2 Geologic Formations/Stratigraphy

The referenced geologic map indicates that the site is primarily underlain by Quaternary intertidal deposits (map symbol Qi) and alluvium (map symbol Qo) (CDMG, 1981). The California Geologic Energy Management Division's (CalGEM) Well Finder online petroleum (oil and gas) field and well mapping

system, shows a plugged well, *Amerada Hess Corp. "RVGU" 41*, approximately 650 feet north of the site. The boring log for this well indicates that approximately 70 feet beneath the surface are interbedded layers of shale and sandstone with thicknesses ranging from tens to hundreds of feet (CalGEM, 2023).

## 2.2.2.3 Faulting

The Quaternary Midland Fault extends northwest-southeast across the eastern portion of the site (CDMG, 1981 and CGS, 2010).

# 2.2.3 Soil Conditions

The United States Department of Agriculture – Natural Resources Conservation Service *Web Soil Survey* (http://websoilsurvey.nrcs.usda.gov/app/WebSoilSurvey.aspx) indicates that surficial soil on the site is primarily classified as:

- **Pescadero silty clay loam:** clay loam to silty clay loam alluvium weathered from igneous, metamorphic, and sedimentary rock; and
- Valdez silt loam: silty loam to very fine sandy loam from fine-silty alluvium weathered from igneous, metamorphic, and sedimentary rock.

# 2.2.4 Hydrologic and Hydrogeologic Conditions

An irrigation canal is present in the northern and eastern portions of the site and the central portion is flooded. Cache Slough and the Sacramento River are adjacent to the southeast of the site.

*Data Logger (DL) 14*, *DL 15* (abandoned), and *DL 16.2* monitoring wells located in the northern, western, and southern portions of the site, respectively. During our previous Phase I ESA Update, Dayna Cormany, with WES, indicated that depth to groundwater in *DL 14* ranged from 0 to 7.5 feet from February 2020 to June 2022, and 1.9 to 4.7 feet in *DL 16.2* from March to June 2022.

Depth to groundwater at the site may fluctuate due to seasonal fluctuations in river and slough levels and rainfall, and can also be affected by localized pumping and irrigation practices, including seasonal variations of those practices. Groundwater flow direction beneath the site is likely to vary due to the above-mentioned reasons and in particular, the stage of the river and slough. During high river stages, groundwater flow may be away from the river and during low stages, may be towards the river.

# 2.3 Current and Planned Uses of the Site

The site is used for livestock grazing and waterfowl hunting. WES plans to use the site for livestock grazing and wetland restoration.

#### 2.4 Descriptions of Structures, Roads, Other Improvements on the Site

A corral is in the western portion of the site. A natural gas well with an associated shed is in the northern portion of the site. Information pertaining to this well is provided in Section 4.3.4. Monitoring wells are in the northern, western, and southern portions of the site and unimproved roads are in the western, northern, and eastern portions. Levees are present along the canal and the western and southeastern site boundaries. Further description of site conditions is in Section 6.0.

### 2.5 Current Uses of Adjoining and Adjacent Properties

Delta farmland is north and northeast of the site. The Sacramento River and Cache Slough are southeast of the site beyond which is delta farmland. Commercial/industrial structures are southwest of the site. Rock stockpiles are present on the adjoining property southwest of the site. These stockpiles were placed in February 2008 for the Delta Emergency Rock and Transfer Facilities Project, which is designed to provide materials for flood protection in the event of a levee failure (AECOM, 2011). Rio Vista Sand Pit, a construction sand and gravel (or aggregate mining) facility, operated by Asta Construction Co., Inc. is on the adjoining property west of the site.

#### 3.0 USER-PROVIDED INFORMATION

This section summarizes information regarding the site that Angela Lagneaux with WES (the "user" of this Phase I ESA Update) provided to us. We provided Ms. Lagneaux with a User Questionnaire to obtain information regarding the past and present use of the site and the potential for RECs related to the use, storage, or disposal of hazardous substances and/or petroleum products on the site. A copy of Ms. Lagneaux's responses to the User Questionnaire is in Appendix B.

#### 3.1 Title, Appraisal and Sale Agreement Records

Ms. Lagneaux provided us with a *Preliminary Report* regarding the title (title report) for the site prepared by Placer Title Company dated April 25, 2023. The *Preliminary Report* notes no items indicating or suggesting impacts to the environmental conditions of the site. WES did not provide us with an appraisal or sale agreement records for the site.

# 3.2 Environmental Liens or Activity and Use Limitations

Ms. Lagneaux indicated that there are two easements on the site with the Sacramento San Joaquin Flood Control District (SSFCD); one to convey flood waters across the site, and the other to convey flood waters, restrict the building of permanent structures, and restrict the growth of "certain plants and crops" in "a portion of the site."

#### 3.3 Specialized Knowledge

Ms. Lagneaux indicated that WES reached out to a local resident of Rio Vista, whose family member was a former farmer of the site in the 1950s and 1960s. The local resident stated that the site appeared to contain dredge materials from the river, and that the site was alkaline; only alfalfa and safflower was cultivated on the site. WES also interviewed a former hunter of the site, who stated areas in the northern portion of the site were dug to create ponding and attempts were made to dig irrigational ditches in the southern portion of the site but were unsuccessful. The site was then irrigated for grazing when cultivation ended.

We also asked Ms. Lagneaux if she had knowledge of legal or administrative proceedings involving the site and she indicated that she did not.

# 3.4 Commonly Known or Reasonably Ascertainable Information

Ms. Lagneaux indicated she is aware the past use of the site was for agriculture and hunting purposes.

# 3.5 Valuation Reduction for Environmental Issues

Ms. Lagneaux is not aware of any environmental conditions on the site that could lead to a potential valuation reduction for the site.

# 3.6 Owner, Property Manager, and Occupant Information

WES is the owner of the site. Ms. Lagneaux also completed a Site Owner/Occupant Questionnaire for the site. Information from the questionnaire is summarized in Section 7.0.

# 3.7 Reason for Performing Phase I ESA Update

WES requested the Phase I ESA Update to obtain information regarding the potential presence of RECs at the site prior to WES incorporating the Phase I ESA Update report into WES' prospectus for the proposed Cache Slough mitigation bank on the site.

# 3.8 **Previous Documents**

We also asked Ms. Lagneaux if she knew of previous environmental reports or documents that may exist and, if so, whether copies could be provided. She indicated that she is aware of our 2019 Phase I ESA and 2022 Phase I ESA Update reports for the site prepared for WES.

Our previous Phase I ESA and update reports revealed that the site had been used for agricultural purposes from sometime prior to 1964 until sometime prior to 1993. Pesticides applied during the 1950s to the 1970s may have included environmentally persistent pesticides such as organochlorine pesticides (OCP) and may be present in site soil as a result. The potential presence of OCPs and associated metals in site soil is a potential environmental concern. However, we recommended no

further assessment at that time since WES planned to continue the agricultural and wetland restoration uses of the site. However, if the planned use of the site were to change, then we would recommend that shallow soil on the site be assessed for the potential presence of OCPs and associated metals.

The Phase I ESA report revealed that an active natural gas well, *California Resources Production Corporation "RVGU" 45*, is located in the northwestern portion of the site and a plugged natural gas well, *Amerada Hess Corp. "RVGU" 41*, is reported to have been in the northern portion of the site. During our 2022 Phase I ESA Update, the "*RVGU" 45* well was listed as idle (CalGEM, 2022). This well currently has an approved Notice of Intention (NOI) to be abandoned (CalGEM, 2023). Ms. Lagneaux indicated that this well will be abandoned in 2024.

#### 4.0 RECORDS REVIEW

This section summarizes information we obtained from readily available agency records pertaining to the site and properties and facilities in the vicinity of the site.

## 4.1 Standard Environmental Record Sources

EDR searched federal, state, and local environmental databases for listings pertaining to the site and properties/facilities within one mile of the site. The following table shows the databases that list the site and/or offsite properties/facilities and the total number of listed properties/facilities for each database. Databases that list no properties/facilities within one mile of the site are not included in the table. A copy of *The EDR Radius Map Report with Geocheck* (radius report), dated November 22, 2023, is in Appendix C.

Database Name	Search Radius (Miles)	Number of Listings		
FEDERAL DATABASES				
Resource Conservation and Recovery Act – Small Quantity Generator (RCRA-SQG)	0.25	1		
STATE, LOCAL, AND TRIBAL DATABA	SES			
Solid Waste Information System (SWF/LF)	0.5	1		
Leaking Underground Storage Tank (LUST)	0.5	1		
Cleanup Program Sites-Spills, Leaks, Investigations, and Cleanups sites (CPS-SLIC)	0.5	1		
Aboveground Storage Tank (AST)	0.25	1		
ADDITIONAL ENVIRONMENTAL RECORDS				
Waste Management Unit Database (WMUDS/SWAT)	0.5	1		
California Environmental Reporting System Hazardous Waste (CERS HAZ WASTE)	0.25	1		
SWEEPS UST (Statewide Environmental Evaluation and Planning System – UST Listing)	0.25	1		

Database Name	Search Radius (Miles)	Number of Listings
RCRA Non Generators (NonGen)/No Longer Regulated (NLR)	0.25	3
Cortese ("Cortese" Hazardous Waste & Substances Sites List)	0.5	1
HIST CORTESE	0.5	1
MINES (Mines Site Location Listing)	0.25	1
Proposition 65 Records (Notify 65)	1.0	1

## 4.1.1 Site

The site is not listed on any of the databases searched by EDR.

#### 4.1.2 Offsite Properties

Two properties within 1/8 mile of the site are listed on various non-release-related databases<sup>1</sup>. Following are summaries of information for properties/facilities less than 1/8 mile from the site (or 1/4 mile for LUST facilities) that are listed on one or more release-related databases, the status of their listings, and their potential, if any, to cause (or have caused) an REC at the site.

<sup>&</sup>lt;sup>1</sup> "Release" refers to an unauthorized release of a petroleum product or hazardous substance to the environment i.e. the ground surface, soil, soil vapor, groundwater, or surface water on a property. "Release-related database" refers to those which provide information regarding an unauthorized release. "Non-release-related database" refers to those that may report use, storage, or disposal of hazardous substances and/or petroleum products or other environmental conditions, but do not report releases of such.

Business	Address	Approximate Distance from the Site	Database	Pertinent Information/Potential to Cause an REC at the Site
Rio Vista Sand Pit	PO BOX 758	0 feet west (adjoining property upgradient)	MINES	The MINES database lists the DWR State Reclamation Board as the owner of this property, and operated by Asta Construction Company, Inc As of 2021, 408 acres of fill dirt was permitted for mining at this property. The lack of reported releases and/or violations suggest this facility is unlikely to have caused an REC at the site.
	Boad southwest (up	1,050 feet	AST, CERS HAZ WASTE, CERS, RCRA-SQG,	The AST database indicates that a 7,500-gallon aboveground storage tank (AST) (contents not listed) was installed at this facility.
Paul Graham Drilling & Service				The CERS database lists several compliance violations in 2014 and 2022; neither of which indicate a release of hazardous substances or petroleum products.
Service Co./Weatherfo rd US LP		southwest (up- to cross-gradient)	FINDS, ECHO, RCRA NonGen/NLR	The lack of inclusion of this facility on any release-related databases and the distance of this facility from the site suggest that this facility is unlikely to have caused an REC at the site.
				The CERS HAZ WASTE, RCRA- SQG, FINDS, ECHO, and RCRA NonGen/NLR databases provide no pertinent information.

#### 4.2 Orphan Summary

The Orphan Summary identifies properties and facilities that have incomplete address information and therefore could not be accurately plotted. The Orphan Summary lists two facilities, former Five Star Petroleum and former BC Stocking Bulk Terminal, both of which are greater than <sup>1</sup>/<sub>4</sub> mile from the site. The distance of these facilities from the site suggests that they are unlikely to have caused an REC at the site.

#### 4.3 Other Environmental Record Sources

#### 4.3.1 GeoTracker and EnviroStor

We reviewed information available on the State Water Resources Control Board's (SWRCB) GeoTracker (http://geotracker.waterboards.ca.gov) and the California Department of Toxic Substance Control's (DTSC) EnviroStor (http://www.envirostor.dtsc.ca.gov/public/) online environmental data management systems for information regarding documented environmental assessment and cleanup at the site and/or properties/facilities within <sup>1</sup>/<sub>4</sub> mile of the site. No information pertaining to the site or properties/facilities within <sup>1</sup>/<sub>4</sub> mile of the site is available on GeoTracker or EnviroStor.

# 4.3.2 Solano County Environmental Health Division

We submitted a request to the Solano County Environmental Health Division (SCEHD) for records pertaining to the use, storage, disposal, or any releases of or violations related to hazardous substances and/or petroleum products at the site. SCEHD staff provided us with a memorandum and parcel map, dated May 15, 2006, regarding an adjustment to property boundaries at the site, and a boring permit pertaining to Hultgren-Tillis Engineers advancing eight soil borings at the site for a geotechnical investigation.

## 4.3.3 Solano County Department of Agriculture/Weights & Measures

We submitted a request to the Solano County Department of Agriculture/Weights & Measures (SCDAWM) for records pertaining to permitted pesticide use at the site. SCDAWM staff communicated that they did not have any permitted pesticide use records pertaining to the site.

#### 4.3.4 California Geologic Energy Management Division

The California Geologic Energy Management Division's (CalGEM) Well Finder, an online petroleum (oil and natural gas) field and well mapping system, shows one idle well, *California Resources Production Corporation "RVGU" 45*, located in the northwestern portion of the site (Figure 2). This well was reported to have been active from January 1977 to May 2017 (CalGEM, 2023). During our site reconnaissance, the well and associated equipment appeared to be inactive (Section 6.0). As summarized in Section 3.8, this well currently has an approved NOI (Permit No. 7039827) to be abandoned (CalGEM, 2023); which Ms. Lagneaux indicated will occur in 2024.

There are 24 gas wells within one mile of the site, which are described in a separate report regarding mineral resources on and near the site. This report is entitled *Minerals Assessment Update Report* dated August 26, 2022 (revised October 7, 2022).

#### 4.3.5 National Pipeline Mapping System

The National Pipeline Mapping System online pipeline mapping system does not show any natural gas or liquid petroleum pipelines on or within <sup>1</sup>/<sub>4</sub> mile of the site (USDOT, 2023).

#### 5.0 HISTORICAL USE

We evaluated the historical use of the site and adjoining and adjacent properties through review of historical aerial photographs, topographic maps, and city directories provided by EDR. This section summarizes information obtained from these sources.

#### 5.1 Aerial Photographs

We reviewed historical aerial photographs for the years 1937, 1952, 1957, 1964, 1968, 1972, 1984, 1993, 2006, 2009, 2012, and 2016 (Appendix D) and 2021, 2022, and 2023 (available on Google Earth) for indications of past land uses that had the potential to have impacted the site through the use, storage or disposal of hazardous substances and/or petroleum products. The following table summarizes our observations of the site and adjoining and adjacent properties on the historical aerial photographs.

Veen	Observations		
Year	Site	Adjoining and Adjacent Properties	
1937 (1"=875')	The site was flooded marshland with an unimproved road, structure, and rangeland in the northern portion of the site.	The adjoining and adjacent properties were similar flooded marshland and open rangeland. Structures were southeast of the site beyond which were an improved road (SR 84), Cache Slough and the Sacramento River. Structures and an unimproved road were southwest of the site.	
1952 (1" = 875')	The site appears to have been largely filled/graded and in possible use for dry and irrigated farming. Two linear features (berms or ditches) extended northeast-southwest across the central portion of the site. The current canal was present and extended east-west in the northern portion of the site, then turned and extended northwest-southeast in the eastern portion. A structure and additional unimproved roads were in the northern and western portions of the site.	Structures southeast of the site were no longer present; however, additional commercial/industrial structures were present on the adjoining and adjacent properties southwest of the site. The canal extended west from the western portion of the site, then turned and extended north-south along the adjacent property northwest of the site. Remnants of wetlands that appear to have been filled extended east and north of the canal.	
1957 (1" = 875')	Conditions were similar to those observed on the 1952 photograph.	Conditions were similar to those observed on the 1952 photograph except farmland was present northeast of the site and additional commercial/industrial structures and a farmed area were present on adjoining and adjacent properties southwest of the site. An area of disturbed land (possible aggregate mining) was approximately 1,700 feet southwest of the site.	

Year	Observations			
Tear	Site	Adjoining and Adjacent Properties		
1964 (1" = 875')	The areas of the site south of the canal appears to have been irrigated farmland with four linear features (berms or ditches) extending northeast-southwest. The pad and access road to the existing natural gas well ( <i>California Resources</i> <i>Production Corporation "RVGU" 45</i> ) were present in the northwestern portion of the site. Unimproved roads were present along the canal, berms, and the western and southwestern site boundaries.	Conditions were similar to those observed on the 1957 photograph except additional commercial/industrial structures, roads, irrigated farmland, and more disturbed land (possible aggregate mining) were present southwest of the site.		
1968 (1" = 875')	Conditions were similar to those observed on the 1964 photograph.	Conditions were similar to those observed on the 1964 photograph except additional farmland was present northeast of the site and additional commercial/industrial structures and more disturbed land (possible aggregate mining) were present southwest of the site.		
1972 (1" = 875')	Conditions were similar to those observed on the 1968 photograph.	Conditions were similar to those observed on the 1968 photograph.		
1984 (1" = 875')	Conditions were similar to those observed on the 1972 photograph.	Conditions were similar to those observed on the 1972 photograph except additional farmland was present on the adjoining properties north and northeast of the site. Disturbed land (Rio Vista Sand Pit) was present west of the site.		
1993 (1" = 875')	Conditions were similar to those observed on the 1984 photograph except areas south of the canal consisted of mostly fallow land with marshland present in the northwestern portion of the site.	Conditions were similar to those observed on the 1984 photograph except additional disturbed areas (aggregate mining) were present on the adjoining property west of the site.		
2006 (1" = 875')	Conditions were similar to those observed on the 1993 photograph except additional marshland was present throughout the site.	Conditions were similar to those observed on the 1993 photograph except the aggregate mining facility southwest and west of the site appeared to be inactive.		
2009 (1'' = 875')	Conditions were similar to those observed on the 2006 photograph.	Conditions were similar to those observed on the 2006 photograph except the aggregate mining facility west of the site appeared to be active. Rock stockpiles were present southwest of the site.		
2012 and 2016 (1" = 875') and 2021, 2022, and 2023 (Google Earth)	Conditions were similar to those observed on the 2009 photograph.	Conditions were similar to those observed on the 2009 photograph.		

The site appears to have been cultivated from as early as 1964 to sometime prior to 1993. Agricultural chemicals, if applied during the 1950s to 1970s, may have included environmentally persistent pesticides such as the OCPs (and associated metals such as arsenic and lead). As a result, OCPs and metals may be present in site soil and are a potential environmental concern for the site.

The aerial photographs do not show other features or land uses that directly suggest the presence of conditions or features on the site or on adjoining and adjacent properties likely to have caused an REC at the site.

### 5.2 Topographic Maps

We reviewed historical topographic maps provided by EDR for the years 1910, 1952, 1953, 1968, 1978, 1993, and 2012 (Appendix E). The following table summarizes our observations of the site and adjoining and adjacent properties on the historical topographic maps.

Year	Observations		
i eai	Site	Adjoining and Adjacent Properties	
1910 (1: 31,680)	The site is depicted as mostly flooded marshland.	Similar marshland is depicted north, northeast, southwest, and west of the site. The Sacramento River is depicted southeast of the site. Two structures are depicted southeast and southwest of the site and a road (SR 84) extending northeast-southwest is depicted southeast of the site.	
1952 and 1953 (1:62,500) and (1:24,000)	A canal is depicted in the northern and eastern portions of the site, with a levee depicted along the northern side of the canal. An unimproved road extending northwest-southeast is depicted along the southern side of the canal.	Windmills are depicted north and northeast of the site. A gas well and additional structures are depicted southwest of the site. Other gas wells are depicted approximately 0.3 and 0.6 miles west and northwest of the site, respectively. Levees are depicted extending northeast-southwest adjacent to the southeast and southwest of the site, and north-south adjacent to the north of the site.	
1968 (1:24,000)	Four linear features (berms or ditches) are depicted extending northeast- southwest across the site. A structure and an unimproved road are depicted in the northwestern portion of the site.	Conditions depicted are similar to those on the 1952 and 1953 maps except an additional structure is depicted southwest of the site and SR 84 is depicted as a secondary highway. "Pits" are depicted southwest of the site.	
1978 (1:24,000)	Conditions depicted are similar to those on the 1968 map except the structure is no longer depicted in the northwestern portion of the site.	Conditions depicted are similar to those on the 1968 map.	
1993 (1:24,000)	Conditions depicted are similar to those on the 1978 map.	Conditions depicted are similar to those on the 1978 map.	
2012 (1:24,000)	Conditions depicted are similar to those on the 1993 map except no structures or roads are depicted.	Conditions depicted are similar to those on the 1993 map except no structures are depicted.	

We also reviewed the USGS 2015, 2018, and 2022 7.5-minute topographic maps, which depicted similar conditions to those on the 2012 map. The topographic maps do not depict features or land uses that directly suggest the presence of conditions on the site or on adjoining and adjacent properties likely to cause an REC at the site.

#### 5.3 City Directories

EDR prepared an abstract of city directories including city, cross-reference, and telephone directory listings (Appendix F). EDR included information from directories at approximate 5-year intervals, if available, from 1975 to 2014. The site does not have an address and, therefore, is not listed on the city directories. The adjoining property at 750 River Road southwest of the site is listed in the city directories as DCC Engineering Co., Inc. and Reclamation Services Inc. in 1995, Vintage Petroleum, Inc., Gaines Well Service, and Dutra Construction Co., Inc. in 2005, and Occidental Transaction 1 LLC in 2010. These facilities are not listed on any release-related databases and therefore, are not likely to have caused an REC at the site. No other entities listed on the city directories directly suggest the presence of RECs on the site or uses or conditions on adjoining and adjacent properties likely to cause an REC at the site.

#### 6.0 SITE RECONNAISSANCE

This section summarizes our observations of the site and surrounding properties during the site reconnaissance.

#### 6.1 Methodology and Limiting Conditions

Kris Williams, Staff Geologist with Geocon, performed the site reconnaissance on November 28, 2023, by driving and walking throughout the site to observe site features and conditions. He was accompanied by Ms. Cormany, with WES, who provided access to all areas of the site. Mr. Williams performed the offsite survey by observing adjoining and adjacent properties from the site and public roads. Weather on the day of the site reconnaissance was sunny with temperatures in the high-50s°F. Photographs of various site features and offsite properties are appended.

#### 6.2 Site Setting

The site is situated in an area of delta farmland and waterways, commercial/industrial businesses, and undeveloped land.

#### 6.3 Onsite Survey

The site is predominantly open space and rangeland (Photos 1 and 2) with an irrigation canal (Photo 3) along the northern and northeastern site boundaries. We observed the natural gas well (Photo 4) in the northwestern portion of the site. Monitoring wells are present in the northern, western, and southern portions of the site. Unimproved roads (Photo 5) extend northwest-southeast in the southwestern and northeastern portions of the site and northeast-southwest in the western portion. Levees are present along the irrigation canal (Photo 6) and along the western and southern site boundaries. Overhead electrical transmission lines (Photo 7) extend northeast-southwest in the northern portion of the site and along the southeastern site boundary. Barbed-wire fencing is present along the western and southern site boundaries.

#### 6.3.1 Open Space and Rangeland

A corral (Photo 8) is in the western portion of the site. We observed an empty approximate 1,000-gallon water aboveground storage tank (AST) (Photo 9) and a water trough at the corral. A dilapidated cargo truck is adjacent to an unimproved road (Photo 10) in the southern portion of the site. We did not observe any de minimis staining beneath the cargo truck. Concrete and sparse metal debris (Photos 11 and 12) are approximately 200 feet southeast of the cargo truck along the southern site boundary.

A water pump in the irrigation canal (Photo 13) is connected to a pole-mounted transformer adjacent to the south of the canal in the northern portion of the site. The transformer appeared to be in good condition with no evidence of leakage, and we observed a "Non-PCB" label on the transformer (Photo 14). A water flow control gate (Photo 15) that supplies water to an irrigation ditch is approximately 75 feet east of the irrigation pump and appeared to be open during the site reconnaissance. We observed soil stockpiles approximately 50 feet north of the irrigation ditch and approximately 90 feet west of the pole-mounted transformer in the northern portion of the site (Photo 16). We did not observe any staining or trash on the ground or around the stockpiles. Another water flow control gate (Photo 17) is located approximately 1,500 feet southwest of the irrigation pump in the northern portion of the site and appeared to be open. The water flowing in from this water control gate has partially flooded the central portion of the site (Photo 18).

# 6.3.2 Natural Gas Well

The *California Resources Production Corporation "RVGU"* 45 natural gas well (Photo 4) is located approximately 550 feet east of the western site boundary and approximately 600 feet south of the canal. The well is on a pad that supports a shed with various piping, an AST labeled "Produced Water," and the well head. Piping is also present east of the shed. The well appeared to be inactive with no piping connected to the well head. We did not observe staining around the well or its related structures and piping. Ms. Lagneaux indicated that this well is scheduled to be abandoned in 2024.

# 6.3.3 Monitoring Wells

We observed monitoring wells *DL 14* (Photo 19), *DL 16.2* (Photo 20), and *DL 15* (abandoned) located approximately 625 feet northeast of the natural gas well, approximately 300 feet northwest of the southeastern site boundary, and approximately 975 feet north of the corral, respectively.

We observed no evidence of RECs or features or conditions likely to cause an REC at the site.

#### 6.4 Offsite Survey

Adjoining and adjacent properties consist of the following:

- North farmland (Photo 21);
- East SR 84/River Road beyond which is the Sacramento River, Cache Slough, and delta farmland (Photos 22 and 23);

- South an unimproved road atop a levee, beyond which are commercial structures (Photo 24) and rock stockpiles (Photo 25); and
- West Rio Vista Sand Pit (Photo 26), operated by Asta Construction Co., Inc.

The rock stockpiles adjacent to the southwest of the site were placed in February 2008 and are a part of the Delta Emergency Rock and Transfer Facilities Project, which is designed to provide materials for flood protection in the event of a levee failure (AECOM, 2011). We observed no conditions or uses on the adjoining and adjacent properties likely to cause or have caused an REC at the site.

#### 6.5 Features, Activities, Uses, and Conditions Not Observed To Be Present

*ASTM Designation E1527-21* states "During the site visit, the environmental professional (or the person under the supervision or responsible charge of the environmental professional) shall look for and identify the features, activities, uses, and conditions specified in 9.4.1 through 9.4.28. Any of the specified features, activities, uses, and conditions identified in, on, or at the subject property shall be described in the report. If any of the specified features, activities, uses and conditions that were present in, on, or at the subject property, the environmental professional shall document as such in the report." The features, activities, uses and conditions that were present during our site reconnaissance are described in Sections 6.2 through 6.4. The following are features, activities, uses and conditions that were not observed to be present during the site reconnaissance:

- Past use of site;
- Past uses of adjoining properties;
- Potable water supply/source;
- Sewage disposal system;
- Hazardous substances and petroleum products in connection with identified uses;
- Strong, pungent, or noxious odors;
- Standing surface water and pools or sumps containing liquids likely to be hazardous substances or petroleum products;
- Drums, totes, and intermediate bulk containers;
- Hazardous substance and petroleum product containers not in connection with identified uses;
- Unidentified substance containers;
- Polychlorinated biphenyls (PCB)-containing items;
- Heating/cooling;
- Stains or corrosion on floors, walls, or ceilings;
- Drains and sumps;
- Pits, ponds, or lagoons;
- Stained soil or pavement;
- Stressed vegetation; and
- Septic systems or cesspools.

#### 7.0 INTERVIEWS

We provided Ms. Lagneaux with a Site Owner/Occupant Questionnaire to obtain information regarding the past and present use of the site and the potential for impacts related to the use, storage, or disposal of hazardous substances and/or petroleum products on the site. Ms. Lagneaux indicated the past uses of the site were agriculture and natural gas exploration, and cattle grazing and waterfowl hunting had occurred at the site since approximately 1993. She also indicated that the idle natural gas well has been on the site for approximately 70 years; scheduled to be abandoned in 2024. Ms. Lagneaux indicated that the property southwest of the site is a quarry, and that the mined aggregate is potentially former dredged material from the Sacramento River and Cache Slough. A copy of Ms. Lagneaux's responses to the Site Owner/Occupant Questionnaire is in Appendix G.

#### 8.0 FINDINGS AND CONCLUSIONS

We have performed a Phase I ESA Update, in general conformance with the scope and limitations of ASTM *Designation E1527-21* of the Cache Slough Mitigation Bank located along SR 84 in Solano County, California. Exceptions to, or deletions from, this practice are described in Section 1.4 (limitations) and Section 1.5 (data gaps). The Phase I ESA Update has revealed no evidence of RECs, CRECs, or significant data gaps in connection with the site or on adjoining or adjacent properties.

The past agricultural use on the site from as early as 1964 to sometime prior to 1993 is considered a potential environmental concern for the site, as pesticides applied during the 1950s to 1970s (if any) may have included environmentally persistent pesticides such as organochlorine pesticides (and associated metals such as arsenic and lead) may be present in soil as a result. Given the planned livestock grazing and wetland restoration of the site, we do not recommend an assessment of soil for pesticides at this time. If the land use of the site is planned to change (i.e., residential, institutional, daycare), collection and chemical analysis of soil samples to assess the potential presence or absence of persistent pesticides and associated metals in shallow soil on the site may be warranted.

#### 9.0 **REFERENCES**

- AECOM, Preliminary Delineation of Waters of the United States, Including Wetlands, Rio Vista Rock Stockpile Project, prepared for the Department of Water Resources, October 2011.
- ASTM International, Designation E1527-21 Standard Practice for Environmental Site Assessments: Phase I Environmental Site Assessment Process, 2021.
- California, Department of Toxic Substances Control, EnviroStor website http://www.envirostor.dtsc.ca.gov/public/, accessed December 2023.
- California Division of Mines and Geology, *Geologic Map of the Sacramento Quadrangle, California*, by D.L. Wagner, C.W. Jennings, T.L. Bedrossian, and E.J. Bortugno, Regional Geologic Map 1A, scale 1:250,000, dated 1981.
- California Department of Water Resources Sustainable Groundwater Management Act (SGMA) *Data Viewer*, https://sgma.water.ca.gov/webgis/?appid=SGMADataViewer#gwlevels, accessed December 2023.
- California Geologic Energy Management Division, Oil and gas well information in the site vicinity, https://www.conservation.ca.gov/calgem/Pages/WellFinder.aspx, accessed December 2023.
- California Geological Survey (CGS), Note 36, California Geomorphic Provinces, 2002.
- CGS, 2010 Fault Activity Map of California, Geologic Data Map No. 6, Compilation and interpretation by Charles W. Jennings and William A. Bryant, accessed December 2023.
- California State Water Resources Control Board, GeoTracker website, http://geotracker.swrcb.ca.gov/, accessed December 2023.
- Geocon Consultants Inc., Phase I Environmental Assessment Report, Powell Property, Solano County, California, Geocon Project No. S1701-03-01, February 12, 2019.
- Geocon Consultants Inc., Phase I Environmental Site Assessment Update, Proposed Cache Slough Mitigation Bank, Solano County, California, Geocon Project No. S1701-03-02, August 26, 2022 (Revised October 3, 2022).
- Geocon Consultants Inc., Minerals Assessment Update Report, Proposed Cache Slough Mitigation Bank, Geocon Project No. S1701-07-02, August 26, 2022.
- Harden, D.R, California Geology: 2<sup>nd</sup> edition, 2003.
- United States Department of Agriculture, Natural Resources Conservation Service, http://websoilsurvey.nrcs.usda.gov/app/WebSoilSurvey.aspx, accessed December 2023.
- United States Geological Survey (USGS), *Rio Vista, California, 7.5-minute Topographic Quadrangle Map*, Scale 1:24,000, 1993.
- USGS, Rio Vista, California, 7.5-minute Topographic Quadrangle Map, Scale 1:24,000, 2022.

#### **10.0 QUALIFICATIONS**

This Phase I ESA Update report was prepared by Kristopher Williams, GIT, and reviewed by John Juhrend, PE, CEG. Mr. Williams is a Staff Geologist with a Bachelor of Science (BS) degree in Geology and has worked on a variety of environmental assessment projects.

Mr. Juhrend has over 36 years of experience in the environmental and geotechnical consulting industry in California and Nevada. Mr. Juhrend is a California Professional Engineer and Certified Engineering Geologist, with a BS degree in engineering geology and MS degree in civil engineering. His personal experience includes the performance of hundreds of environmental projects including Phase I and Phase II site assessments, remedial investigations and feasibility studies, corrective action programs and litigation support. His primary expertise includes environmental assessments of Brownfields properties, industrial, commercial and residential properties, and transportation corridors.

I declare that, to the best of my professional knowledge and belief, I meet the definition of environmental professional as defined in §312.10 of 40 CFR 312 and I have the specific qualifications based on education, training, and experience to assess a property of the nature, history, and setting of the subject property. I have developed and performed the all appropriate inquiries investigation in conformance with the standards and practices set forth in 40 CFR Part 312.

Kristopher Williams, GIT Staff Geologist

John Juhrend, PE, CEG Senior Engineer

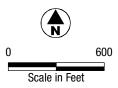




#### Legend



Site Photograph Location and Orientation Approximate Data Logger Monitoring Well Location Approximate Site Boundary





GEOCON CONSULTANTS, INC.

3160 GOLD VALLEY DR - SUITE 800 - RANCHO CORDOVA, CA 95742 PHONE 916.852.9118 - FAX 916.852.9132

Cache Slough Mitigation Bank

Solano County, California

#### SITE PLAN December 2023

S1701-07-03

Figure 2



Photo No. 1 View to the west of typical livestock grazing land (rangeland) and wetland across eastern portion of the site



Photo No. 2 View to the north of typical rangeland and wetland across southern portion of the site

# **PHOTOS NO. 1 & 2**

	FOCON	Cache Slough Mitigation Bank	
	CONSULTANTS, INC.	Solano County, California	
316	3160 GOLD VALLEY DR-SUITE 800 - RANCHO CORDOVA, CA 95742 PHONE 916.852.9118 - FAX 916.852.9132	Camornia	
		GEOCON Project No. S1701-07-03	December 2023



Photo No. 3 View to the southeast of irrigation canal in northeastern portion of the site



Photo No. 4 Natural gas well *California Resources Production Corporation "RVGU"* 45 (idle) in northwestern portion of the site

# **PHOTOS NO. 3 & 4**

	GEOCON	Cache Slough Mitigation Bank	
	CONSULTANTS, INC.	Solano County, California	
	3160 GOLD VALLEY DR-SUITE 800 - RANCHO CORDOVA, CA 95742 PHONE 916.852.9118 - FAX 916.852.9132	California	
		GEOCON Project No. S1701-07-03	December 2023



Photo No. 5 View to the northwest of unimproved road in southwestern portion of the site



Photo No. 6 View to the east of unimproved road atop a levee along southern side of irrigation canal

# **PHOTOS NO. 5 & 6**





Photo No. 7 View to the northeast of overhead electrical transmission lines extending northeast-southwest across northern portion of the site



Photo No. 8 Corral in western portion of the site

# **PHOTOS NO. 7 & 8**



GEOCON CONSULTANTS, INC. 3160 GOLD VALLEY DR-SUITE 800 - RANCHO CORDOVA, CA 95742 PHONE 916.852.9118 - FAX 916.852.9132 Cache Slough Mitigation Bank

Solano County, California GEOCON Project No. S1701-07-03



Photo No. 9 Approximate 1,000-gallon water aboveground storage tank along western side of the corral



Photo No. 10 Dilapidated cargo truck in southern portion of the site

# **PHOTOS NO.** 9 & 10





Cache Slough Mitigation Bank

Solano County, California

GEOCON Project No. S1701-07-03



Photo No. 11 Concrete debris pile along southwestern site boundary



Photo No. 12 Concrete and sparse metal debris along southwestern site boundary

# PHOTOS NO. 11 & 12 Cache Slough Mitigation Bank Solano County, California GEOCON 3160 GOLD VALLEY DR-SUITE 800 - RANCHO CORDOVA, CA 95742 PHONE 916.852.9118 - FAX 916.852.9132 GEOCON Project No. S1701-07-03 December 2023





Photo No. 13 Water supply pump in irrigation canal in northern portion of the site



Photo No. 14 Pole-mounted transformer adjacent to water supply pump

# **PHOTOS NO.** 13 & 14





Cache Slough Mitigation Bank

Solano County, California GEOCON Project No. S1701-07-03



Photo No. 15 Water flow control gate in irrigation canal (which feeds water to the northern portion of the site)



Photo No. 16 Soil stockpiles adjacent to the southwest of the pole-mounted transformer

# **PHOTOS NO. 15 & 16**



Cache Slough Mitigation Bank

Solano County, California

GEOCON Project No. S1701-07-03



Photo No. 17 Water flow control gate in northeastern portion of the site (open to actively flood northeastern portion of the site)



Photo No. 18 View to the south of flooded wetland in northeastern portion of the site

# **PHOTOS NO.** 17 & 18



CONSULTANTS, INC. 3160 GOLD VALLEY DR-SUITE 800 - RANCHO CORDOVA, CA 95742 PHONE 916.852.9118 - FAX 916.852.9132 Cache Slough Mitigation Bank

Solano County, California

GEOCON Project No. S1701-07-03



Photo No. 19 Monitoring well DL 14 in northwestern portion of the site



Photo No. 20 Monitoring well *DL 16.2* in southern portion of the site

# **PHOTOS NO. 19 & 20**



GECOCON CONSULTANTS, INC. 3160 GOLD VALLEY DR-SUITE 800 - RANCHO CORDOVA, CA 95742 PHONE 916.852.9118 - FAX 916.852.9132 Cache Slough Mitigation Bank

Solano County, California

GEOCON Project No. S1701-07-03



Photo No. 21 View to the northwest of farmland on adjacent property northeast of the site



Photo No. 22 View to the east of the Sacramento River and Cache Slough adjacent to the southeast beyond State Route 84/River Road

### **PHOTOS NO. 21 & 22**





Cache Slough Mitigation Bank



Photo No. 23 View to the southeast of the Sacramento River and Cache Slough adjacent to the southeast of the site



Photo No. 24 View to the southwest of commercial structures on adjoining property southwest of the site beyond a levee along the southwestern site boundary

### **PHOTOS NO. 23 & 24**



GEOCON CONSULTANTS, INC.	
3160 GOLD VALLEY DR-SUITE 800 - RANCHO CORDOVA, CA 95742 PHONE 916.852.9118 - FAX 916.852.9132	

Cache Slough Mitigation Bank

Solano County, California

GEOCON Project No. S1701-07-03



Photo No. 25 View to the southwest of rock stockpiles on the adjacent property southwest of the site



Photo No. 26 View to the southwest of Rio Vista Sand Pit on adjoining property west of the site

# **PHOTOS NO. 25 & 26**



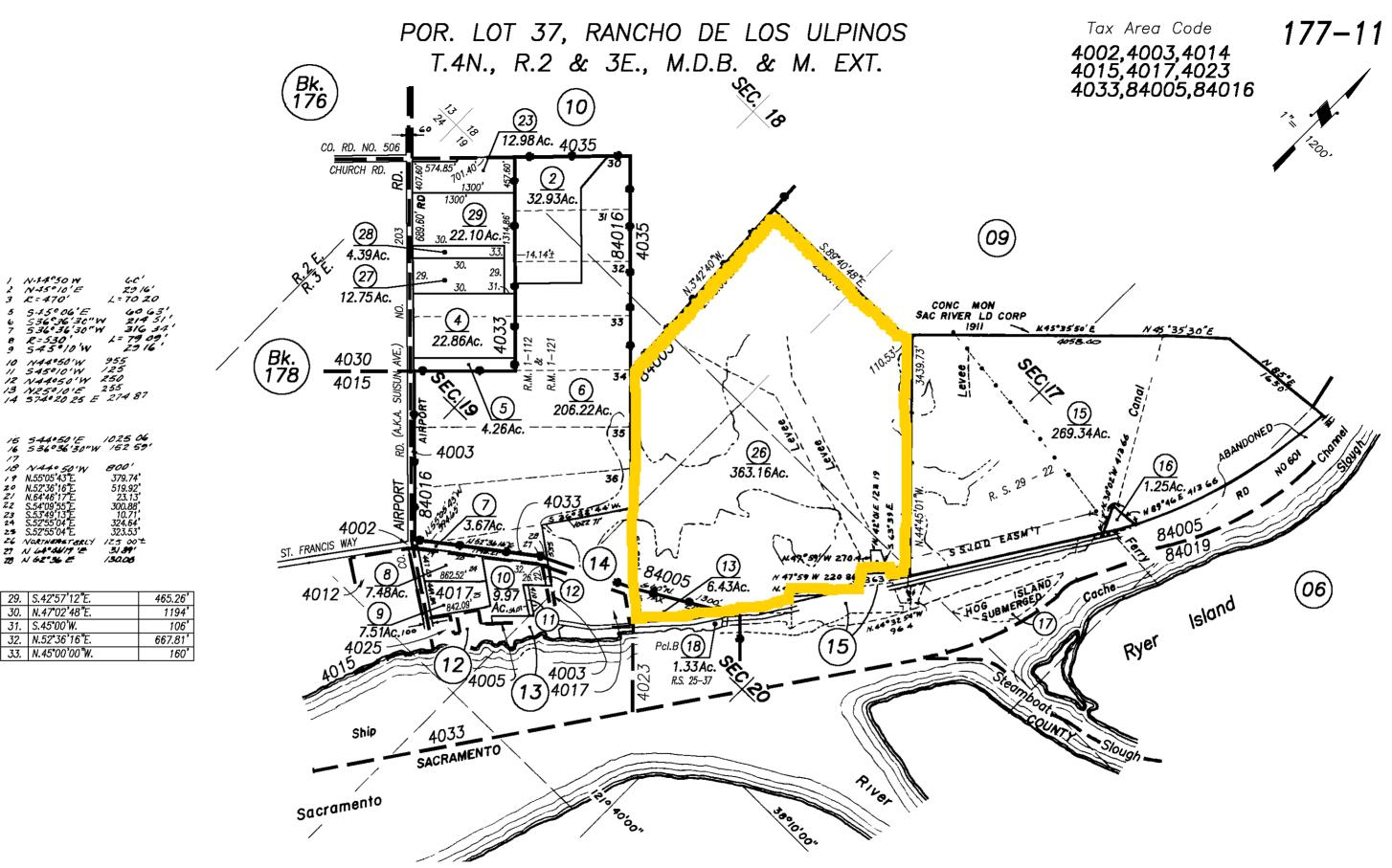
H CONSULTANTS, INC. 3160 GOLD VALLEY DR-SUITE 800 - RANCHO CORDOVA, CA 95742 PHONE 916.852.9118 - FAX 916.852.9132 GEOCON Project No. S1701-07-03

Cache Slough Mitigation Bank Solano County,

California





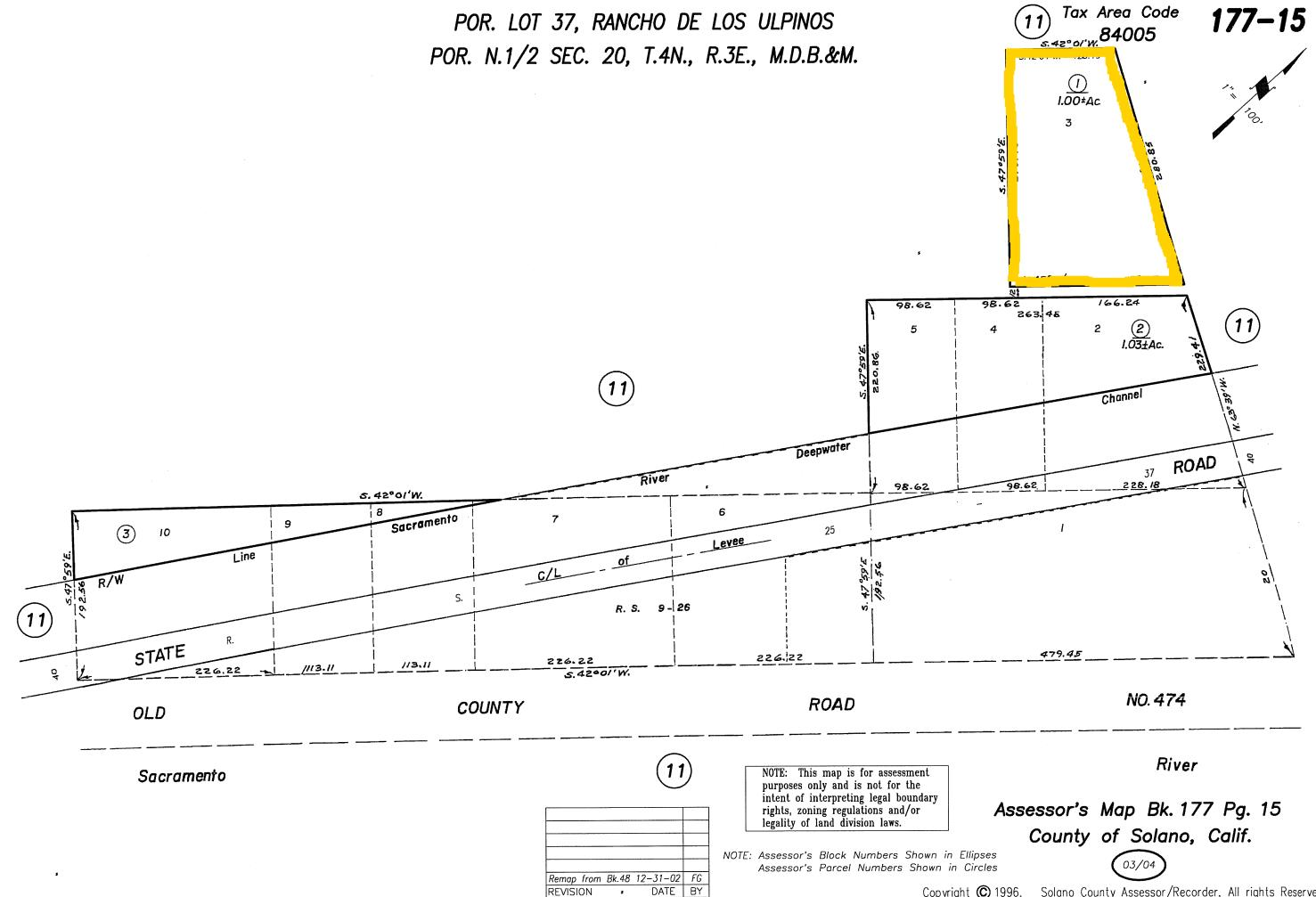


110-8,9,10 Chg(Lia) 9-17-20 DV 110-25 (Rs) 4-6-18 Cr 110-27 (Lia) 10-19-16 Cr	110–28&29 (Lla)	12-29-21	DV
110–27 (Lla) 10–19–16 Cr	110 <b>—8,9,</b> 10 Chg(Lla	)9-17-20	DV
	110–25 (Rs)	4-6-18	Cr
	110–27 (Lla)	10-19-16	Cr
REVISION DATE   BY	REVISION	DATE	BY

NOTE: This map is for assessment purposes only. It is not intended to define legal boundary rights or imply compliance with land division laws.

Assessor's Block Numbers Shown in Ellipses, Assessor's Parcel Numbers Shown in Circles

CITY OF RIO VISTA & VICINITY Assessor's Map Bk. 177 Pg. 11 County of Solano, Calif.



\$

Solano County Assessor/Recorder, All rights Reserved



### **User Questionnaire**

- 1. What is the purpose of the Phase I Environmental Site Assessment? What is the planned use? Mitigation Bank Agency Reviews
- 2. Who is the property owner(s)? Westervelt Ecological Services
- 3. Are you aware of any environmental cleanup liens against the property that are filed or recorded under federal, tribal, state, or local law?
- 4. Are you aware of any activity and land use limitations, such as engineering controls, land use restrictions or institutional controls that are in place for the site and/or have been filed or recorded in a registry under federal, tribal, state, or local law? There is an easement to convey flood waters across the site dedicated to the Sacramento San Joaquin Flood Control District (SSFCD). There is a second easement over a portion of the site dedicated to SSFCD to convey flood waters, and to restrict the building of permanent structures and the growth of certain plants or crops.
- 5. Do you have any specialized knowledge related to the property or nearby properties? The property has been used for grazing and private wildlife hunting for the last approximately 30 years. Prior crop production was primarily hay with some safflower. Site contain dredge fill from the river when the river was widening. Likely consisted of hydraulic mining deposits.
- 6. Does the purchase price reasonably reflect the fair market value of the property? Yes – Purchased in 2019.
- 7. Do you know the past uses of the property? Agriculture/waterfowl hunting

Westervelt reached out to Louie Lira who is a local and whose father previously farmed the property in the 50's/60's. He said that the site was fairly rocky (maybe some dredge materials from river) and alkaline and not great for farming but they did grow alfalfa on the front two fields (near river). Last time they grew alfalfa he thinks was the late 60's. After that they grew some safflower for a time. We also reached out to Harry Gamaza who hunted on the property for about 6 years when Walter Powell owned it. Harry said they dug out a little on the north end of the property to create some ponding and installed a blind. He recalled that they tried to dig some ditches to get water across to the south side of the property but that was not very effective. He also said the property was irrigated for grazing after cultivation ended.

- 8. What is the planned use of the property? Wetland restoration
- Do you know of specific chemicals that are present or once were present at the property? No
- 10. Do you know of spills or other chemical releases that have taken place at the property? No
- 11. Do you know of any environmental cleanups that have taken place at the property? No

12. Do you know whether any helpful documents exist and, if so, whether copies can and will be provided for this assessment? These documents may include: Phase I or II Environmental Site Assessment reports, environmental compliance audit reports, environmental permits, registrations for underground or aboveground storage tanks, registrations for underground injection systems, or any other documents related to the property.

A Phase I was completed by GEOCON for the property under project name Powell Property in February 2019 and updated in 2022 (Project No. S1701-03-01)

This questionnaire was completed by:

Name:	Angela Lagneaux
Title:	Senior Conservation Planner
Phone	916-622-7898
number:	
Date:	November 16, 2023
Signature:	Ayle Jagner



# **Cache Slough**

Not Reported Rio Vista, CA 94571

Inquiry Number: 7504317.2s November 22, 2023

# The EDR Radius Map<sup>™</sup> Report with GeoCheck®



6 Armstrong Road, 4th floor Shelton, CT 06484 Toll Free: 800.352.0050 www.edrnet.com

FORM-LBE-KKT

# TABLE OF CONTENTS

### SECTION

### PAGE

Executive Summary	ES1
Overview Map	2
Detail Map	3
Map Findings Summary	4
Map Findings	9
Orphan Summary	42
Government Records Searched/Data Currency Tracking	GR-1

### **GEOCHECK ADDENDUM**

Physical Setting Source Addendum	A-1
Physical Setting Source Summary	A-2
Physical Setting SSURGO Soil Map	A-5
Physical Setting Source Map	A-8
Physical Setting Source Map Findings	A-10
Physical Setting Source Records Searched	PSGR-1

*Thank you for your business.* Please contact EDR at 1-800-352-0050 with any questions or comments.

### **Disclaimer - Copyright and Trademark Notice**

This Report contains certain information obtained from a variety of public and other sources reasonably available to Environmental Data Resources, LLC. It cannot be concluded from this Report that coverage information for the target and surrounding properties does not exist from other sources. This Report is provided on an "AS IS", "AS AVAILABLE" basis. NO WARRANTY EXPRESS OR IMPLIED IS MADE WHATSOEVER IN CONNECTION WITH THIS REPORT. ENVIRONMENTAL DATA RESOURCES, LLC AND ITS SUBSIDIARIES, AFFILIATES AND THIRD PARTY SUPPLIERS DISCLAIM ALL WARRANTIES, OF ANY KIND OR NATURE, EXPRESS OR IMPLIED, ARISING OUT OF OR RELATED TO THIS REPORT OR ANY OF THE DATA AND INFORMATION PROVIDED IN THIS REPORT, INCLUDING WITHOUT LIMITATION, ANY WARRANTIES REGARDING ACCURACY, QUALITY, CORRECTNESS, COMPLETENESS, COMPREHENSIVENESS, SUITABILITY, MERCHANTABILITY, FITNESS FOR A PARTICULAR PURPOSE, TITLE, NON-INFRINGEMENT, MISAPPROPRIATION, OR OTHERWISE. ALL RISK IS ASSUMED BY THE USER. IN NO EVENT SHALL ENVIRONMENTAL DATA RESOURCES, LLC OR ITS SUBSIDIARIES, AFFILIATES OR THIRD PARTY SUPPLIERS BE LIABLE TO ANYONE FOR ANY DATA RESOURCES, LLC OR ITS SUBSIDIARIES, AFFILIATES OR THIRD PARTY SUPPLIERS BE LIABLE TO ANYONE FOR ANY DIRECT, INCIDENTAL, INDIRECT, SPECIAL, CONSEQUENTIAL OR OTHER DAMAGES OF ANY TYPE OR KIND (INCLUDING BUT NOT LIMITED TO LOSS OF PROFITS, LOSS OF USE, OR LOSS OF DATA) INFORMATION PROVIDED IN THIS REPORT. Any analyses, estimates, ratings, environmental risk levels, or risk codes provided in this Report are provided for illustrative purposes only, and are not intended to provide, nor should they be interpreted as provided in this Report are provided for illustrative purposes only, and are not intended to provide, nor should they be interpreted as provided in this Report are provided for juliustrative purposes only, and are not intended to provide, nor should they be interpreted as providing any facts regarding, or prediction or forecast of, any environmental risk for any property. Only an assessment performed by a qualif

Copyright 2023 by Environmental Data Resources, LLC. All rights reserved. Reproduction in any media or format, in whole or in part, of any report or map of Environmental Data Resources, LLC, or its affiliates, is prohibited without prior written permission.

EDR and its logos (including Sanborn and Sanborn Map) are trademarks of Environmental Data Resources, LLC or its affiliates. All other trademarks used herein are the property of their respective owners.

A search of available environmental records was conducted by Environmental Data Resources, Inc (EDR). The report was designed to assist parties seeking to meet the search requirements of EPA's Standards and Practices for All Appropriate Inquiries (40 CFR Part 312), the ASTM Standard Practice for Environmental Site Assessments (E1527 - 21), the ASTM Standard Practice for Environmental Site Assessments for Forestland or Rural Property (E2247 - 16), the ASTM Standard Practice for Limited Environmental Due Diligence: Transaction Screen Process (E1528 - 22) or custom requirements developed for the evaluation of environmental risk associated with a parcel of real estate.

### TARGET PROPERTY INFORMATION

### ADDRESS

NOT REPORTED RIO VISTA, CA 94571

### COORDINATES

Latitude (North):	38.1834530 - 38° 11' 0.43''
Longitude (West):	121.6756070 - 121° 40' 32.18"
Universal Tranverse Mercator:	Zone 10
UTM X (Meters):	615993.2
UTM Y (Meters):	4226792.5
Elevation:	6 ft. above sea level

### USGS TOPOGRAPHIC MAP ASSOCIATED WITH TARGET PROPERTY

Target Property Map: Version Date: 50007645 RIO VISTA, CA 2022

### AERIAL PHOTOGRAPHY IN THIS REPORT

Portions of Photo from: Source:

20200528 USDA

### Target Property Address: NOT REPORTED RIO VISTA, CA 94571

Click on Map ID to see full detail.

MAP			F	RELATIVE	DIST (ft. & mi.)
ID	SITE NAME	ADDRESS	DATABASE ACRONYMS E	LEVATION	DIRECTION
A1	COBALT FLEET MAINTEN	750 RIVER RD	RCRA NonGen / NLR	Higher	352, 0.067, South
A2	TAMI MITCHELL	750 RIVER ROAD	RCRA NonGen / NLR	Higher	352, 0.067, South
3	RIO VISTA SAND PIT	PO BOX 758	MINES	Higher	690, 0.131, West
B4	HALLIBURTON	700 RIVER RD	SWEEPS UST	Higher	945, 0.179, South
<b>B</b> 5	WEATHERFORD	680 RIVER RD	CERS HAZ WASTE, CERS	Higher	1136, 0.215, South
<b>B</b> 6	WEATHERFORD US LP	680 RIVER RD	RCRA-SQG, FINDS, ECHO	Higher	1136, 0.215, South
B7	WEATHERFORD US LP	680 RIVER RD	RCRA NonGen / NLR	Higher	1136, 0.215, South
B8	PAUL GRAHAM DRILLING	680 RIVER RD.	AST	Higher	1136, 0.215, South
9	FISHER BROS. INC.	550 RIVER RD	LUST, SWEEPS UST, HIST UST, Cortese, HIST CORTESE	, Higher	2081, 0.394, SSW
10	FORMER CITY OF RIO V	301 AIRPORT ROAD	SWF/LF, Financial Assurance, NPDES, CERS	Higher	2563, 0.485, SSW
11	RIO VISTA LANDFILL	AIRPORT RD	CPS-SLIC, WMUDS/SWAT, WDS	Higher	2638, 0.500, SSW
12	D.C.I. & B.S.I.	101 BLACKWELDER DRIV	EMI, Notify 65	Higher	5220, 0.989, SSW

#### TARGET PROPERTY SEARCH RESULTS

The target property was not listed in any of the databases searched by EDR.

### DATABASES WITH NO MAPPED SITES

No mapped sites were found in EDR's search of available ("reasonably ascertainable ") government records either on the target property or within the search radius around the target property for the following databases:

#### STANDARD ENVIRONMENTAL RECORDS

#### Lists of Federal NPL (Superfund) sites

NPL	National Priority List
Proposed NPL	Proposed National Priority List Sites
NPL LIENS	

### Lists of Federal Delisted NPL sites

Delisted NPL\_\_\_\_\_ National Priority List Deletions

### Lists of Federal sites subject to CERCLA removals and CERCLA orders

FEDERAL FACILITY\_\_\_\_\_\_ Federal Facility Site Information listing SEMS\_\_\_\_\_\_ Superfund Enterprise Management System

#### Lists of Federal CERCLA sites with NFRAP

SEMS-ARCHIVE\_\_\_\_\_ Superfund Enterprise Management System Archive

### Lists of Federal RCRA facilities undergoing Corrective Action

CORRACTS..... Corrective Action Report

### Lists of Federal RCRA TSD facilities

RCRA-TSDF..... RCRA - Treatment, Storage and Disposal

#### Lists of Federal RCRA generators

RCRA-LQG\_\_\_\_\_\_RCRA - Large Quantity Generators RCRA-VSQG\_\_\_\_\_\_RCRA - Very Small Quantity Generators (Formerly Conditionally Exempt Small Quantity Generators)

### Federal institutional controls / engineering controls registries

LUCIS	Land Use Control Information System
US ENG CONTROLS	Engineering Controls Sites List

US INST CONTROLS..... Institutional Controls Sites List

### Federal ERNS list

ERNS..... Emergency Response Notification System

Lists of state- and tribal (Superfund) equivalent sites

RESPONSE...... State Response Sites

Lists of state- and tribal hazardous waste facilities ENVIROSTOR\_\_\_\_\_EnviroStor Database

Lists of state and tribal leaking storage tanks INDIAN LUST...... Leaking Underground Storage Tanks on Indian Land

### Lists of state and tribal registered storage tanks

FEMA UST	Underground Storage Tank Listing
UST	
INDIAN UST	Underground Storage Tanks on Indian Land

### Lists of state and tribal voluntary cleanup sites

INDIAN VCP	Voluntary Cleanup Priority Listing
VCP	Voluntary Cleanup Program Properties

### Lists of state and tribal brownfield sites

BROWNFIELDS..... Considered Brownfieds Sites Listing

### ADDITIONAL ENVIRONMENTAL RECORDS

### Local Brownfield lists

US BROWNFIELDS..... A Listing of Brownfields Sites

### Local Lists of Landfill / Solid Waste Disposal Sites

SWRCY	Recycler Database
HAULERS	Registered Waste Tire Haulers Listing
INDIAN ODI	Report on the Status of Open Dumps on Indian Lands
ODI	Open Dump Inventory
DEBRIS REGION 9	Torres Martinez Reservation Illegal Dump Site Locations
	Open Dumps on Indian Land

### Local Lists of Hazardous waste / Contaminated Sites

US HIST CDL	Delisted National Clandestine Laboratory Register
HIST Cal-Sites	Historical Calsites Database
SCH	School Property Evaluation Program
CDL	Clandestine Drug Labs

Toxic Pits	Toxic Pits Cleanup Act Sites
US CDL	National Clandestine Laboratory Register

### Local Lists of Registered Storage Tanks

HIST UST	Hazardous Substance Storage Container Database
CERS TANKS	California Environmental Reporting System (CERS) Tanks
CA FID UST	- Facility Inventory Database

### Local Land Records

LIENS	Environmental Liens Listing
LIENS 2	
DEED	Deed Restriction Listing

### Records of Emergency Release Reports

HMIRS	Hazardous Materials Information Reporting System
	California Hazardous Material Incident Report System
LDS	Land Disposal Sites Listing
MCS	Military Cleanup Sites Listing
	SPILLS 90 data from FirstSearch

### Other Ascertainable Records

DOD. SCRD DRYCLEANERS. US FIN ASSUR. EPA WATCH LIST. 2020 COR ACTION. TSCA. TRIS. SSTS. ROD. RMP. RAATS. PRP. PADS. ICIS.	<ul> <li>2020 Corrective Action Program List</li> <li>Toxic Substances Control Act</li> <li>Toxic Chemical Release Inventory System</li> <li>Section 7 Tracking Systems</li> <li>Records Of Decision</li> <li>Risk Management Plans</li> <li>RCRA Administrative Action Tracking System</li> <li>Potentially Responsible Parties</li> <li>PCB Activity Database System</li> <li>Integrated Compliance Information System</li> </ul>
FTTS	- FIFRA/ TSCA Tracking System - FIFRA (Federal Insecticide, Fungicide, & Rodenticide Act)/TSCA (Toxic Substances Control Act) Material Licensing Tracking System
MLTS	Material Licensing Tracking System
COAL ASH DOE	Steam-Electric Plant Operation Data
	Coal Combustion Residues Surface Impoundments List
	PCB Transformer Registration Database
	Radiation Information Database
HIST FITS	- FIFRA/TSCA Tracking System Administrative Case Listing
INDIAN RESERV	Superfund (CERCLA) Consent Decrees
	Formerly Utilized Sites Remedial Action Program
UMTRA.	
LEAD SMELTERS	Lead Smelter Sites
	Aerometric Information Retrieval System Facility Subsystem
•••	

US MINES	
ABANDONED MINES	
	Mineral Resources Data System
FINDS	Facility Index System/Facility Registry System
	Enforcement & Compliance History Information
UXO	
DOCKET HWC	Hazardous Waste Compliance Docket Listing
FUELS PROGRAM	EPA Fuels Program Registered Listing
PFAS NPL	Superfund Sites with PFAS Detections Information
PFAS FEDERAL SITES	Federal Sites PFAS Information
	List of PFAS Added to the TRI
	PFAS Manufacture and Imports Information
	PFAS Transfers Identified In the RCRA Database Listing
PFAS ATSDR	PFAS Contamination Site Location Listing
	Ambient Environmental Sampling for PFAS
	Clean Water Act Discharge Monitoring Information
	Facilities in Industries that May Be Handling PFAS Listing
	Facilities in Industries that May Be Handling PFAS Listing
	All Certified Part 139 Airports PFAS Information Listing
	Aqueous Foam Related Incidents Listing
	ICIS-NPDES Biosolids Facility Data
	PFAS Contamination Site Location Listing
CA BOND EXP. PLAN	Former Fire Training Facility Assessments Listing
	Chrome Plating Facilities Listing
CUPA Listings DRYCLEANERS	Cleaner Excilition
EMI ENF	
	Financial Assurance Information Listing
	Inspection, Compliance and Enforcement
	EnviroStor Permitted Facilities Listing
	Registered Hazardous Waste Transporter Database
	Hazardous Waste Tracking System
HAZNET	
	Medical Waste Management Program Listing
NPDES	
	Pesticide Regulation Licenses Listing
	Certified Processors Database
HAZMAT	
UIC	UIC Listing
UIC GEO	UIC GEO (GEOTRACKER)
WASTEWATER PITS	
WDS	
	Well Investigation Program Case List
	MILITARY PRIV SITEŠ (GEOTRACKER)
PROJECT	
	Waste Discharge Requirements Listing
CIWQS	California Integrated Water Quality System
CERS	CERS
NON-CASE INFO	NON-CASE INFO (GEOTRACKER)
OTHER OIL GAS	OTHER OIL & GAS (GEOTRACKER)
PROD WATER PONDS	PROD WATER PONDS (GEOTRACKER)
SAMPLING POINT	SAMPLING POINT (GEOTRACKER)
WELL STIM PROJ	Well Stimulation Project (GEOTRACKER)

### EDR HIGH RISK HISTORICAL RECORDS

### **EDR Exclusive Records**

EDR MGP	EDR Proprietary Manufactured Gas Plants
EDR Hist Auto	EDR Exclusive Historical Auto Stations
EDR Hist Cleaner	EDR Exclusive Historical Cleaners

#### EDR RECOVERED GOVERNMENT ARCHIVES

#### **Exclusive Recovered Govt. Archives**

RGA LF	Recovered Government Archive Solid Waste Facilities List
RGA LUST	Recovered Government Archive Leaking Underground Storage Tank

### SURROUNDING SITES: SEARCH RESULTS

Surrounding sites were identified in the following databases.

Elevations have been determined from the USGS Digital Elevation Model and should be evaluated on a relative (not an absolute) basis. Relative elevation information between sites of close proximity should be field verified. Sites with an elevation equal to or higher than the target property have been differentiated below from sites with an elevation lower than the target property. Page numbers and map identification numbers refer to the EDR Radius Map report where detailed data on individual sites can be reviewed.

Sites listed in **bold italics** are in multiple databases.

Unmappable (orphan) sites are not considered in the foregoing analysis.

### STANDARD ENVIRONMENTAL RECORDS

### Lists of Federal RCRA generators

RCRA-SQG: RCRAInfo is EPA's comprehensive information system, providing access to data supporting the Resource Conservation and Recovery Act (RCRA) of 1976 and the Hazardous and Solid Waste Amendments (HSWA) of 1984. The database includes selective information on sites which generate, transport, store, treat and/or dispose of hazardous waste as defined by the Resource Conservation and Recovery Act (RCRA). Small quantity generators (SQGs) generate between 100 kg and 1,000 kg of hazardous waste per month.

A review of the RCRA-SQG list, as provided by EDR, and dated 07/24/2023 has revealed that there is 1 RCRA-SQG site within approximately 0.25 miles of the target property.

Equal/Higher Elevation	Address	Direction / Distance	Map ID	Page
WEATHERFORD US LP	680 RIVER RD	S 1/8 - 1/4 (0.215 mi.)	B6	20
EPA ID:: CAD982403974				

#### Lists of state and tribal landfills and solid waste disposal facilities

SWF/LF: The Solid Waste Facilities/Landfill Sites records typically contain an inventory of solid waste disposal facilities or landfills in a particular state. The data come from the Integrated Waste Management Board's Solid Waste Information System (SWIS) database.

A review of the SWF/LF list, as provided by EDR, has revealed that there is 1 SWF/LF site within approximately 0.5 miles of the target property.

Equal/Higher Elevation	Address	Direction / Distance	Map ID	Page
FORMER CITY OF RIO V	301 AIRPORT ROAD	SSW 1/4 - 1/2 (0.485 mi.)	10	31
Database: SWF/LF (SWIS), Date of	Government Version: 08/07/2023			
Facility ID: 48-AA-0004				
Operational Status: Closed				
Regulation Status: Permitted				

#### Lists of state and tribal leaking storage tanks

LUST: Leaking Underground Storage Tank (LUST) Sites included in GeoTracker. GeoTracker is the Water Boards data management system for sites that impact, or have the potential to impact, water quality in California, with emphasis on groundwater.

A review of the LUST list, as provided by EDR, has revealed that there is 1 LUST site within approximately 0.5 miles of the target property.

Equal/Higher Elevation	Address	Direction / Distance	Map ID	Page
FISHER BROS. INC.	550 RIVER RD	SSW 1/4 - 1/2 (0.394 mi.)	9	27
Database: LUST REG 5, Date of Go	overnment Version: 07/01/2008			
Database: SOLANO CO. LUST, Da	te of Government Version: 06/04/2019			
Database: LUST, Date of Governme	ent Version: 06/05/2023			
Status: Completed - Case Closed				
Status: Case Closed				
Facility Id: 70013				
Global Id: T0609500340				
Facility Status: I				

CPS-SLIC: Cleanup Program Sites (CPS; also known as Site Cleanups [SC] and formerly known as Spills, Leaks, Investigations, and Cleanups [SLIC] sites) included in GeoTracker. GeoTracker is the Water Boards data management system for sites that impact, or have the potential to impact, water quality in California, with emphasis on groundwater.

A review of the CPS-SLIC list, as provided by EDR, has revealed that there is 1 CPS-SLIC site within approximately 0.5 miles of the target property.

Equal/Higher Elevation	Address	Direction / Distance	Map ID	Page
RIO VISTA LANDFILL	AIRPORT RD	SSW 1/4 - 1/2 (0.500 mi.)	11	36
Database: SLIC REG 5, Date of G	overnment Version: 04/01/2005			

### Lists of state and tribal registered storage tanks

AST: A listing of aboveground storage tank petroleum storage tank locations.

A review of the AST list, as provided by EDR, has revealed that there is 1 AST site within approximately 0.25 miles of the target property.

Equal/Higher Elevation	Address	Direction / Distance	Map ID	Page
PAUL GRAHAM DRILLING	680 RIVER RD.	S 1/8 - 1/4 (0.215 mi.)	B8	26
Database: AST, Date of Government Ver	sion: 07/06/2016			

### ADDITIONAL ENVIRONMENTAL RECORDS

### Local Lists of Landfill / Solid Waste Disposal Sites

WMUDS/SWAT: The Waste Management Unit Database System is used for program tracking and inventory of waste management units. The source is the State Water Resources Control Board.

A review of the WMUDS/SWAT list, as provided by EDR, and dated 04/01/2000 has revealed that there is 1 WMUDS/SWAT site within approximately 0.5 miles of the target property.

Equal/Higher Elevation	Address	Direction / Distance	Map ID	Page
RIO VISTA LANDFILL	AIRPORT RD	SSW 1/4 - 1/2 (0.500 mi.)	11	36

### Local Lists of Hazardous waste / Contaminated Sites

CERS HAZ WASTE: List of sites in the California Environmental Protection Agency (CalEPA) Regulated Site Portal which fall under the Hazardous Chemical Management, Hazardous Waste Onsite Treatment, Household Hazardous Waste Collection, Hazardous Waste Generator, and RCRA LQ HW Generator programs.

A review of the CERS HAZ WASTE list, as provided by EDR, and dated 07/17/2023 has revealed that there is 1 CERS HAZ WASTE site within approximately 0.25 miles of the target property.

Equal/Higher Elevation	Address	Direction / Distance	Map ID	Page
WEATHERFORD	680 RIVER RD	S 1/8 - 1/4 (0.215 mi.)	B5	14

### Local Lists of Registered Storage Tanks

SWEEPS UST: Statewide Environmental Evaluation and Planning System. This underground storage tank listing was updated and maintained by a company contacted by the SWRCB in the early 1990's. The listing is no longer updated or maintained. The local agency is the contact for more information on a site on the SWEEPS list.

A review of the SWEEPS UST list, as provided by EDR, and dated 06/01/1994 has revealed that there is 1 SWEEPS UST site within approximately 0.25 miles of the target property.

Equal/Higher Elevation	Address	Direction / Distance	Map ID	Page
HALLIBURTON Comp Number: 70016	700 RIVER RD	S 1/8 - 1/4 (0.179 mi.)	B4	14

### Other Ascertainable Records

RCRA NonGen / NLR: RCRAInfo is EPA's comprehensive information system, providing access to data supporting the Resource Conservation and Recovery Act (RCRA) of 1976 and the Hazardous and Solid Waste Amendments (HSWA) of 1984. The database includes selective information on sites which generate, transport, store, treat and/or dispose of hazardous waste as defined by the Resource Conservation and Recovery Act (RCRA). Non-Generators do not presently generate hazardous waste.

A review of the RCRA NonGen / NLR list, as provided by EDR, and dated 07/24/2023 has revealed that there are 3 RCRA NonGen / NLR sites within approximately 0.25 miles of the target property.

Equal/Higher Elevation	Address	Direction / Distance	Map ID	Page
COBALT FLEET MAINTEN EPA ID:: CAL000456888	750 RIVER RD	S 0 - 1/8 (0.067 mi.)	A1	9
TAMI MITCHELL EPA ID:: CAC002974696	750 RIVER ROAD	S 0 - 1/8 (0.067 mi.)	A2	11
WEATHERFORD US LP EPA ID:: CAL000443621	680 RIVER RD	S 1/8 - 1/4 (0.215 mi.)	B7	24

Cortese: The sites for the list are designated by the State Water Resource Control Board (LUST), the Integrated Waste Board (SWF/LS), and the Department of Toxic Substances Control (Cal-Sites).

A review of the Cortese list, as provided by EDR, and dated 06/14/2023 has revealed that there is 1 Cortese site within approximately 0.5 miles of the target property.

Equal/Higher Elevation	Address	Direction / Distance	Map ID	Page
FISHER BROS. INC.	550 RIVER RD	SSW 1/4 - 1/2 (0.394 mi.)	9	27
Cleanup Status: COMPLETED - CASE	CLOSED			

HIST CORTESE: The sites for the list are designated by the State Water Resource Control Board [LUST], the Integrated Waste Board [SWF/LS], and the Department of Toxic Substances Control [CALSITES]. This listing is no longer updated by the state agency.

A review of the HIST CORTESE list, as provided by EDR, and dated 04/01/2001 has revealed that there is 1 HIST CORTESE site within approximately 0.5 miles of the target property.

Equal/Higher Elevation	Address	Direction / Distance	Map ID	Page
FISHER BROS. INC. Reg Id: 480052	550 RIVER RD	SSW 1/4 - 1/2 (0.394 mi.)	9	27

MINES: A listing of mine site locations from the Office of Mine Reclamation.

A review of the MINES list, as provided by EDR, and dated 06/02/2023 has revealed that there is 1 MINES site within approximately 0.25 miles of the target property.

Equal/Higher Elevation	Address	Direction / Distance	Map ID	Page
RIO VISTA SAND PIT	PO BOX 758	W 1/8 - 1/4 (0.131 mi.)	3	13

Notify 65: Listings of all Proposition 65 incidents reported to counties by the State Water Resources Control Board and the Regional Water Quality Control Board. This database is no longer updated by the reporting agency.

A review of the Notify 65 list, as provided by EDR, and dated 06/06/2023 has revealed that there is 1 Notify 65 site within approximately 1 mile of the target property.

Equal/Higher Elevation	Address	Direction / Distance	Map ID	Page
D.C.I. & B.S.I.	101 BLACKWELDER DRIV	SSW 1/2 - 1 (0.989 mi.)	12	38

Due to poor or inadequate address information, the following sites were not mapped. Count: 2 records.

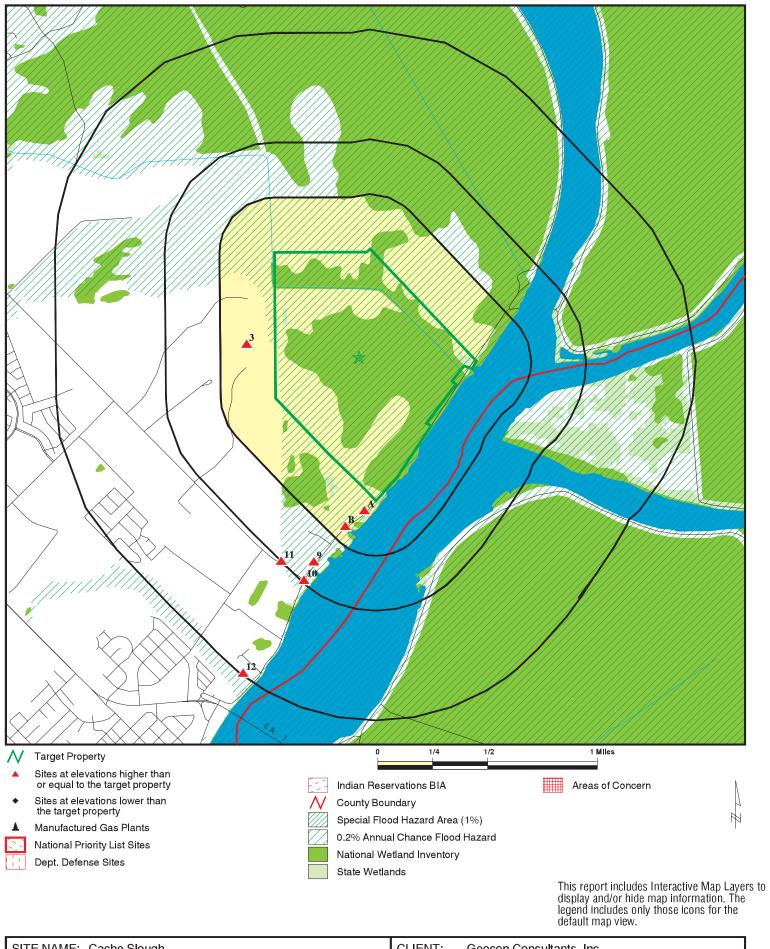
Site Name

FORMER BC STOCKING BULK TERMINAL FORMER FIVE STAR PETROLEUM, PARCEL

Database(s)

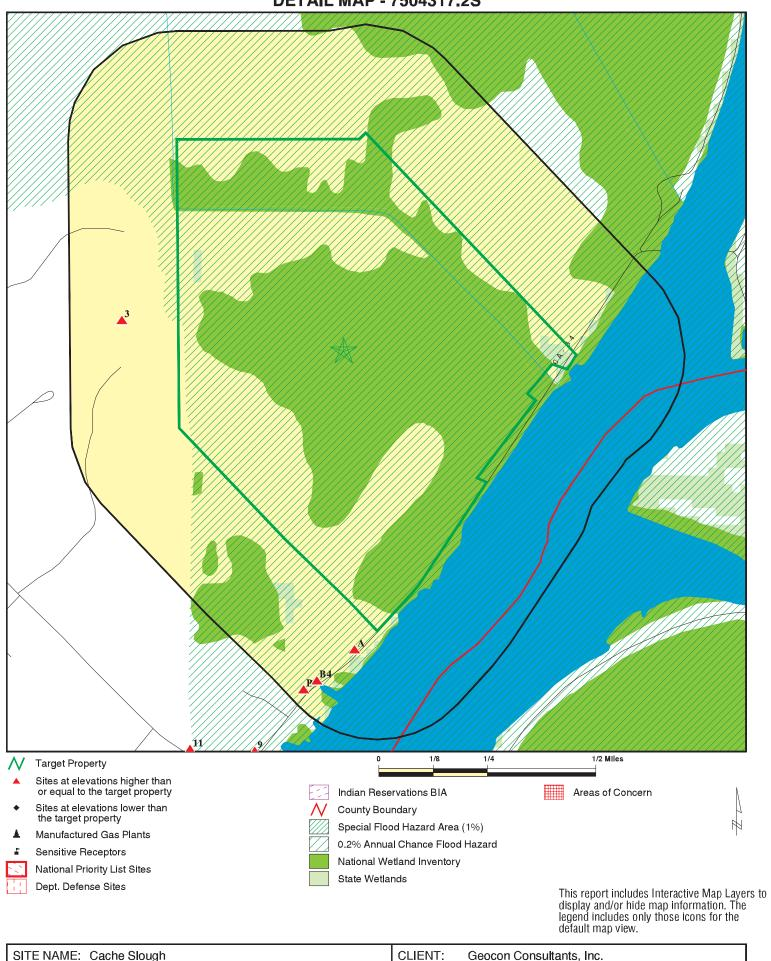
CPS-SLIC Sacramento Co. CS

## **OVERVIEW MAP - 7504317.2S**



Cache Slough Not Reported		Geocon Consultants, Inc. Kris Williams
Rio Vista CA 94571	INQUIRY #:	7504317.2s November 22, 2023 2:32 pm

**DETAIL MAP - 7504317.2S** 



	ouono olougii		
ADDRESS:	Not Reported	CONTACT:	Kris Williams
	Rio Vista CA 94571	INQUIRY #:	7504317.2s
LAT/LONG:	38.183453 / 121.675607	DATE:	November 22, 2023 2:33 pm

Copyright © 2023 EDR, Inc. © 2015 TomTom Rel. 2015.

Database	Search Distance (Miles)	Target Property	< 1/8	1/8 - 1/4	1/4 - 1/2	1/2 - 1	> 1	Total Plotted
STANDARD ENVIRONMEN	STANDARD ENVIRONMENTAL RECORDS							
Lists of Federal NPL (Su	uperfund) site	s						
NPL Proposed NPL NPL LIENS	1.000 1.000 1.000		0 0 0	0 0 0	0 0 0	0 0 0	NR NR NR	0 0 0
Lists of Federal Delisted	d NPL sites							
Delisted NPL	1.000		0	0	0	0	NR	0
Lists of Federal sites su CERCLA removals and		ers						
FEDERAL FACILITY SEMS	0.500 0.500		0 0	0 0	0 0	NR NR	NR NR	0 0
Lists of Federal CERCL	A sites with N	FRAP						
SEMS-ARCHIVE	0.500		0	0	0	NR	NR	0
Lists of Federal RCRA f undergoing Corrective								
CORRACTS	1.000		0	0	0	0	NR	0
Lists of Federal RCRA TSD facilities								
RCRA-TSDF	0.500		0	0	0	NR	NR	0
Lists of Federal RCRA g	enerators							
RCRA-LQG RCRA-SQG RCRA-VSQG	0.250 0.250 0.250		0 0 0	0 1 0	NR NR NR	NR NR NR	NR NR NR	0 1 0
Federal institutional cor engineering controls re								
LUCIS US ENG CONTROLS US INST CONTROLS	0.500 0.500 0.500		0 0 0	0 0 0	0 0 0	NR NR NR	NR NR NR	0 0 0
Federal ERNS list								
ERNS	0.001		0	NR	NR	NR	NR	0
Lists of state- and tribal (Superfund) equivalent								
RESPONSE	1.000		0	0	0	0	NR	0
Lists of state- and tribal hazardous waste faciliti								
ENVIROSTOR	1.000		0	0	0	0	NR	0
Lists of state and tribal and solid waste disposa								
SWF/LF	0.500		0	0	1	NR	NR	1

Database	Search Distance (Miles)	Target Property	< 1/8	1/8 - 1/4	1/4 - 1/2	1/2 - 1	> 1	Total Plotted
Lists of state and tribal	l leaking stora	ge tanks						
LUST INDIAN LUST CPS-SLIC	0.500 0.500 0.500		0 0 0	0 0 0	1 0 1	NR NR NR	NR NR NR	1 0 1
Lists of state and tribal	registered sto	orage tanks						
FEMA UST UST AST INDIAN UST	0.250 0.250 0.250 0.250		0 0 0	0 0 1 0	NR NR NR NR	NR NR NR NR	NR NR NR NR	0 0 1 0
Lists of state and tribal	voluntary clea	anup sites						
INDIAN VCP VCP	0.500 0.500		0 0	0 0	0 0	NR NR	NR NR	0 0
Lists of state and tribal	brownfield si	tes						
BROWNFIELDS	0.500		0	0	0	NR	NR	0
ADDITIONAL ENVIRONME	NTAL RECORD	<u>s</u>						
Local Brownfield lists								
US BROWNFIELDS	0.500		0	0	0	NR	NR	0
Local Lists of Landfill / Waste Disposal Sites			-	-	-			-
WMUDS/SWAT SWRCY HAULERS INDIAN ODI ODI DEBRIS REGION 9 IHS OPEN DUMPS	0.500 0.500 0.500 0.500 0.500 0.500 0.500		0 0 0 0 0 0	0 0 NR 0 0 0 0	1 0 NR 0 0 0 0	NR NR NR NR NR NR	NR NR NR NR NR NR	1 0 0 0 0 0 0
Local Lists of Hazardou Contaminated Sites	us waste /							
US HIST CDL HIST Cal-Sites SCH CDL CERS HAZ WASTE Toxic Pits US CDL	0.001 1.000 0.250 0.001 0.250 1.000 0.001		0 0 0 0 0 0	NR 0 0 NR 1 0 NR	NR 0 NR NR 0 NR	NR 0 NR NR 0 NR	NR NR NR NR NR NR	0 0 0 1 0 0
Local Lists of Register	•	nks						
SWEEPS UST HIST UST CERS TANKS CA FID UST	0.250 0.250 0.250 0.250		0 0 0	1 0 0 0	NR NR NR NR	NR NR NR NR	NR NR NR NR	1 0 0 0
Local Land Records								
LIENS	0.001		0	NR	NR	NR	NR	0

Database	Search Distance (Miles)	Target Property	< 1/8	1/8 - 1/4	1/4 - 1/2	1/2 - 1	> 1	Total Plotted
LIENS 2 DEED	0.001 0.500		0 0	NR 0	NR 0	NR NR	NR NR	0 0
Records of Emergency F	Release Repo	orts						
HMIRS CHMIRS LDS MCS SPILLS 90	0.001 0.001 0.001 0.001 0.001		0 0 0 0	NR NR NR NR NR	NR NR NR NR NR	NR NR NR NR NR	NR NR NR NR NR	0 0 0 0 0
Other Ascertainable Rec	ords							
RCRA NonGen / NLR FUDS DOD SCRD DRYCLEANERS US FIN ASSUR EPA WATCH LIST 2020 COR ACTION TSCA TRIS SSTS ROD RMP RAATS PRP PADS ICIS FTTS MLTS COAL ASH DOE COAL ASH DOE COAL ASH EPA PCB TRANSFORMER RADINFO HIST FTTS DOT OPS CONSENT INDIAN RESERV FUSRAP UMTRA LEAD SMELTERS US AIRS US MINES ABANDONED MINES MINES MRDS FINDS ECHO	0.250 1.000 1.000 0.500 0.001 0.001 0.250 0.001 0		$\begin{array}{c} 2\\ 0\\ 0\\ 0\\ 0\\ 0\\ 0\\ 0\\ 0\\ 0\\ 0\\ 0\\ 0\\ 0\\$	1 0 0 0 RR 0 RR R 0 RR RR RR RR 0 RR RR 0 0 0 0 0 RR 0 0 0 0 0 RR 0 0 0 0 RR 0 0 0 0 0 RR 0 0 0 0 0 RR 0 0 0 0 RR 0 0 0 0 0 RR 0 0 0 0 0 RR 0 0 0 0 0 0 RR 0 0 0 0 0 0 RR 0 0 0 0 0 RR 0 0 0 0 0 0 0 0 RR 0	NR 0 0 0 RR RR R 0 RR RR RR RR RR RR RR R	NR 0 0 NR NR N NR N 0 NR NR NR NR NR NR NR NR 0 0 0 NR NR NR NR NR NR NR NR NR NR 0 0 0 NR NR N	NR	3         0         0         0
UXO DOCKET HWC FUELS PROGRAM PFAS NPL PFAS FEDERAL SITES	1.000 0.001 0.250 0.250 0.250		0 0 0 0 0	0 NR 0 0 0	0 NR NR NR NR	0 NR NR NR NR	NR NR NR NR NR	0 0 0 0 0

Databasa	Search Distance	Target	. 1/0	1/8 - 1/4	1/4 1/0	1/0 1	. 1	Total
Database	(Miles)	Property	< 1/8	1/0 - 1/4	1/4 - 1/2	1/2 - 1	> 1	Plotted
PFAS TRIS	0.250		0	0	NR	NR	NR	0
PFAS TSCA	0.250		0	0	NR	NR	NR	0
PFAS RCRA MANIFEST	0.250		0	0	NR	NR	NR	0
PFAS ATSDR	0.250		0	0	NR	NR	NR	0
PFAS WQP	0.250		0	0	NR	NR	NR	0
PFAS NPDES	0.250		0	0	NR	NR	NR	0
PFAS ECHO	0.250		0	0	NR	NR	NR	0
PFAS ECHO FIRE TRAINI			0	0	NR	NR	NR	0
PFAS PART 139 AIRPORT AQUEOUS FOAM NRC	0.250		0 0	0 0	NR NR	NR NR	NR NR	0 0
BIOSOLIDS	0.250		0	NR	NR	NR	NR	0
PFAS	0.250		0	0	NR	NR	NR	0
AQUEOUS FOAM	0.250		0	0	NR	NR	NR	0
CA BOND EXP. PLAN	1.000		0	0	0	0	NR	Ö
CHROME PLATING	0.500		Õ	Õ	Õ	NR	NR	Ö
Cortese	0.500		Ō	Ō	1	NR	NR	1
CUPA Listings	0.250		0	0	NR	NR	NR	0
DRYCLEANERS	0.250		0	0	NR	NR	NR	0
EMI	0.001		0	NR	NR	NR	NR	0
ENF	0.001		0	NR	NR	NR	NR	0
Financial Assurance	0.001		0	NR	NR	NR	NR	0
ICE	0.001		0	NR	NR	NR	NR	0
HIST CORTESE	0.500		0	0	1	NR	NR	1
HWP	1.000		0	0	0	0	NR	0
HWT	0.250		0	0	NR	NR	NR	0
HWTS	0.001		0	NR	NR	NR NR	NR NR	0
HAZNET MINES	0.001 0.250		0 0	NR 1	NR NR	NR	NR	0 1
MWMP	0.250		0	0	NR	NR	NR	0
NPDES	0.001		0	NR	NR	NR	NR	0
PEST LIC	0.001		Ő	NR	NR	NR	NR	õ
PROC	0.500		Õ	0	0	NR	NR	Õ
Notify 65	1.000		0	0	0	1	NR	1
HAZMAT	0.250		0	0	NR	NR	NR	0
UIC	0.001		0	NR	NR	NR	NR	0
UIC GEO	0.001		0	NR	NR	NR	NR	0
WASTEWATER PITS	0.500		0	0	0	NR	NR	0
WDS	0.001		0	NR	NR	NR	NR	0
	0.250		0	0	NR	NR	NR	0
MILITARY PRIV SITES	0.001		0	NR	NR			0
PROJECT WDR	0.001 0.001		0 0	NR NR	NR NR	NR NR	NR NR	0 0
CIWQS	0.001		0	NR	NR	NR	NR	0
CERS	0.001		0	NR	NR	NR	NR	0
NON-CASE INFO	0.001		Ő	NR	NR	NR	NR	Õ
OTHER OIL GAS	0.001		Ő	NR	NR	NR	NR	õ
PROD WATER PONDS	0.001		Ō	NR	NR	NR	NR	0
SAMPLING POINT	0.001		0	NR	NR	NR	NR	0
WELL STIM PROJ	0.001		0	NR	NR	NR	NR	0
EDR HIGH RISK HISTORICA	L RECORDS							
EDR Exclusive Records								
EDR MGP	1.000		0	0	0	0	NR	0

Database	Search Distance (Miles)	Target Property	< 1/8	1/8 - 1/4	1/4 - 1/2	1/2 - 1	> 1	Total Plotted
EDR Hist Auto EDR Hist Cleaner	0.125 0.125		0 0	NR NR	NR NR	NR NR	NR NR	0 0
EDR RECOVERED GOVERNMENT ARCHIVES								
Exclusive Recovered Go	vt. Archives							
RGA LF RGA LUST	0.001 0.001		0 0	NR NR	NR NR	NR NR	NR NR	0 0
- Totals		0	2	6	6	1	0	15

### NOTES:

TP = Target Property

NR = Not Requested at this Search Distance

Sites may be listed in more than one database

### MAP FINDINGS

Database(s)

EDR ID Number EPA ID Number

A1 South	COBALT FLEET MAINTENANCE LLC	RCRA NonGen / NLR	1026492110 CAL000456888
< 1/8	750 RIVER RD RIO VISTA, CA 94571		CAL000450888
0.067 mi. 352 ft.	Site 1 of 2 in cluster A		
Relative:			
Higher	RCRA Listings: Date Form Received by Agency:	20200921	
-	Handler Name:	Cobalt Fleet Maintenance Llc	
Actual: 12 ft.	Handler Address:	750 RIVER RD	
1210.	Handler City,State,Zip:	RIO VISTA, CA 94571	
	EPA ID:	CAL000456888	
	Contact Name:	JUAN CARLOS CORONADO	
	Contact Address:	10 ESPERSON COURT	
	Contact City,State,Zip:	RIO VISTA, CA 94571	
	Contact Telephone:	707-580-6527	
	Contact Fax:	707-374-5638	
	Contact Email:	COBALTFM@GMAIL.COM	
	Contact Title:	Not reported	
	EPA Region:	09	
	Land Type:	Not reported	
	Federal Waste Generator Description:	Not a generator, verified	
	Non-Notifier:	Not reported	
	Biennial Report Cycle:	Not reported	
	Accessibility:	Not reported	
	Active Site Indicator: State District Owner:	Not reported	
	State District:	Not reported Not reported	
	Mailing Address:	PO BOX 1122	
	Mailing City,State,Zip:	RIO VISTA, CA 94571	
	Owner Name:	Cobalt Fleet Maintenance Llc	
	Owner Type:	Other	
	Operator Name:	Juan Carlos Coronado	
	Operator Type:	Other	
	Short-Term Generator Activity:	No	
	Importer Activity:	No	
	Mixed Waste Generator:	No	
	Transporter Activity:	No	
	Transfer Facility Activity:	No	
	Recycler Activity with Storage:	No	
	Small Quantity On-Site Burner Exemption:	No	
	Smelting Melting and Refining Furnace Exemption: Underground Injection Control:	No No	
	Off-Site Waste Receipt:	No	
	Universal Waste Indicator:	No	
	Universal Waste Destination Facility:	No	
	Federal Universal Waste:	No	
	Active Site State-Reg Handler:		
	Federal Facility Indicator:	Not reported	
	Hazardous Secondary Material Indicator:	N	
	Sub-Part K Indicator:	Not reported	
	2018 GPRA Permit Baseline:	Not on the Baseline	
	2018 GPRA Renewals Baseline:	Not on the Baseline	
	202 GPRA Corrective Action Baseline:	No	
	Subject to Corrective Action Universe:	No	
	Non-TSDFs Where RCRA CA has Been Imposed Universe:	No	
	Corrective Action Priority Ranking:	No NCAPS ranking	
	Environmental Control Indicator:	No	
	Institutional Control Indicator:	No	

Database(s)

EDR ID Number EPA ID Number

### COBALT FLEET MAINTENANCE LLC (Continued)

Llumon Evincoura Controla Indiactori	N1/A
Human Exposure Controls Indicator:	N/A
Groundwater Controls Indicator:	N/A
Significant Non-Complier Universe:	No
Unaddressed Significant Non-Complier Universe:	No
Addressed Significant Non-Complier Universe:	No
Significant Non-Complier With a Compliance Schedule Universe:	No
Financial Assurance Required:	Not reported
Handler Date of Last Change:	20200927
Recognized Trader-Importer:	No
Recognized Trader-Exporter:	No
Importer of Spent Lead Acid Batteries:	No
Exporter of Spent Lead Acid Batteries:	No
Recycler Activity Without Storage:	No
Manifest Broker:	No
Sub-Part P Indicator:	No

Handler - Owner Operator:	
Owner/Operator Indicator:	Owner
Owner/Operator Name: COBALT FLEET MAINTENAN	NCE LLC
Legal Status:	Other
Date Became Current:	Not reported
Date Ended Current:	Not reported
Owner/Operator Address:	10 ESPERSON COURT
Owner/Operator City,State,Zip:	RIO VISTA, CA 94571
Owner/Operator Telephone:	707-580-6527
Owner/Operator Telephone Ext:	Not reported
Owner/Operator Fax:	Not reported
Owner/Operator Email:	Not reported
Owner/Operator Indicator	Operator
Owner/Operator Indicator:	Operator
Owner/Operator Name: JUAN CARLOS CORONADO	
Legal Status:	Other
Date Became Current:	Not reported
Date Ended Current:	Not reported
Owner/Operator Address:	10 ESPERSON COURT
Owner/Operator City,State,Zip:	RIO VISTA, CA 94571
Owner/Operator Telephone:	707-580-6527
Owner/Operator Telephone Ext:	Not reported
Owner/Operator Fax:	Not reported

Historic Generators:		
Receive Date:		20200921
Handler Name:	COBALT FLEET MAINTENAN	CE LLC
Federal Waste Genera	tor Description:	Not a generator, verified
State District Owner:		Not reported
Large Quantity Handle	r of Universal Waste:	No
Recognized Trader Imp	porter:	No
Recognized Trader Ex	porter:	No
Spent Lead Acid Batter	ry Importer:	No
Spent Lead Acid Batter	ry Exporter:	No
Current Record:		Yes
Non Storage Recycler	Not reported	
Electronic Manifest Bro	oker:	Not reported

Not reported

Owner/Operator Email:

### 1026492110

Map ID	
Direction	
Distance	
Elevation	Sit

Direction				
Distance Elevation	Site	D	Database(s)	EDR ID Number EPA ID Number
	COBALT FLEET MAINTENANCE LLC (Conti	nued)		1026492110
	List of NAICS Codes and Descriptions: NAICS Code: 8111 NAICS Description: GEN	11 ERAL AUTOMOTIVE REPAIR		
Facility Has Received Notices of Violations: Violations:		No Violations Found		
	Evaluation Action Summary: Evaluations:	No Evaluations Found		
A2 South < 1/8 0.067 mi. 352 ft.	TAMI MITCHELL 750 RIVER ROAD RIO VISTA, CA 94571 Site 2 of 2 in cluster A	RCRA Non	— nGen / NLR	1024754878 CAC002974696
Relative:	RCRA Listings:			
Higher Actual: 12 ft.	Date Form Received by Agency: Handler Name: Handler Address: Handler City,State,Zip: EPA ID: Contact Name: Contact Address: Contact City,State,Zip: Contact Telephone: Contact Telephone: Contact Fax: Contact Email: Contact Title: EPA Region: Land Type: Federal Waste Generator Description: Non-Notifier: Biennial Report Cycle: Accessibility: Active Site Indicator: State District Owner: State District Owner: State District: Mailing Address: Mailing City,State,Zip: Owner Name: Owner Type: Short-Term Generator Activity: Importer Activity: Mixed Waste Generator: Transporter Activity: Transfer Facility Activity: Recycler Activity with Storage:	20180808 Tami Mitchell 750 RIVER ROAD RIO VISTA, CA 94571 CAC002974696 TAMI MITCHELL, EST, 200 CANYON CREEK SAN RAMON, CA 9458 925-819-4822 Not reported TAMI.MITCHELL.26@C Not reported 09 Not reported Not reported Not reported Not reported Not reported Not reported Not reported Not reported Not reported Not reported CANYON CREEK SAN RAMON, CA 9458 Charles Scholting (Dec Other Tami Mitchell, Estate A Other No No No No No No No No No	COURT 33 GMAIL.COM d COURT 33 xeased)	STRATOR
	Small Quantity On-Site Burner Exemption: Smelting Melting and Refining Furnace Ex Underground Injection Control: Off-Site Waste Receipt: Universal Waste Indicator:	No		

Database(s)

EDR ID Number **EPA ID Number** 

### TAMI MITCHELL (Continued)

Universal Waste Destination Facility:	Yes
Federal Universal Waste:	No
Active Site State-Reg Handler:	
Federal Facility Indicator:	Not reported
Hazardous Secondary Material Indicator:	N
Sub-Part K Indicator:	Not reported
2018 GPRA Permit Baseline:	Not on the Baseline
2018 GPRA Renewals Baseline:	Not on the Baseline
202 GPRA Corrective Action Baseline:	No
Subject to Corrective Action Universe:	No
Non-TSDFs Where RCRA CA has Been Imposed Universe:	No
Corrective Action Priority Ranking:	No NCAPS ranking
Environmental Control Indicator:	No
Institutional Control Indicator:	No
Human Exposure Controls Indicator:	N/A
Groundwater Controls Indicator:	N/A
Significant Non-Complier Universe:	No
Unaddressed Significant Non-Complier Universe:	No
Addressed Significant Non-Complier Universe:	No
Significant Non-Complier With a Compliance Schedule Universe:	No
Financial Assurance Required:	Not reported
Handler Date of Last Change:	20180831
Recognized Trader-Importer:	No
Recognized Trader-Exporter:	No
Importer of Spent Lead Acid Batteries:	No
Exporter of Spent Lead Acid Batteries:	No
Recycler Activity Without Storage:	No
Manifest Broker:	No
Sub-Part P Indicator:	No

#### 1024754878

Handler - Owner Operator:	
Owner/Operator Indicator:	Operator
Owner/Operator Name: TAMI MITCHELL, ES	TATE ADMINISTRATOR
Legal Status:	Other
Date Became Current:	Not reported
Date Ended Current:	Not reported
Owner/Operator Address:	200 CANYON CREEK COURT
Owner/Operator City,State,Zip:	SAN RAMON, CA 94583
Owner/Operator Telephone:	925-819-4822
Owner/Operator Telephone Ext:	Not reported
Owner/Operator Fax:	Not reported
Owner/Operator Email:	Not reported
Owner/Operator Indicator:	Owner
Owner/Operator Name: CHARLES SCHOLTIN	NG (DECEASED)
Legal Status:	Other
Date Became Current:	Not reported
Date Ended Current:	Not reported
Owner/Operator Address:	750 RIVER ROAD

Owner/Operator City,State,Zip: Owner/Operator Telephone: Owner/Operator Telephone Ext:

Owner/Operator Fax:

Owner/Operator Email:

750 RIVER ROAD RIO VISTA, CA 94571 925-819-4822 Not reported Not reported

Not reported

Database(s)

EDR ID Number EPA ID Number

	TAMI MITCHELL (Continued)		1024754878
	Historic Generators: Receive Date: Handler Name: TAMI MITCI Federal Waste Generator Description State District Owner: Large Quantity Handler of Universal Recognized Trader Importer: Recognized Trader Exporter: Spent Lead Acid Battery Importer: Spent Lead Acid Battery Exporter: Current Record: Non Storage Recycler Activity: Electronic Manifest Broker:	Not a generator, verified Not reported	
	List of NAICS Codes and Descriptions: NAICS Code: NAICS Description: Facility Has Received Notices of Violations:	425110 BUSINESS TO BUSINESS ELECTRONIC MARKETS ons: No Violations Found	
	Evaluation Action Summary: Evaluations:	No Evaluations Found	
3 West 1/8-1/4 0.131 mi. 690 ft.	RIO VISTA SAND PIT PO BOX 758 , CA		MINES S117662464 N/A
Relative: Higher Actual: 30 ft.	MINES: Name: Address: City,State,Zip: Latitude: Longitude: Lead Agency identification code: Lead Agency name: Year of the operator supplied annual Type of report submitted by operator Number of acres disturbed by the min Status of mining operation: Status of mine reclamation: Mine operator: Operator Address: Operator City, State, Zip: Operator County: Mine owner: Owner Address: Owner City, State, Zip: Owner County: Reclamation plan identification numb Primary product produced by the mine Conditional use permit identification of	2 ne: 0 ACTIVE RECLAMATION NOT STARTED ASTA CONSTRUCTION CO., INC. PO BOX 758 RIO VISTA, CA 94571 Not reported DWR/STATE RECLAMATION BOARD 1725 23RD STREET, SUITE 220 SACRAMENTO, CA 95816 Not reported er: Not reported e: Fill Dirt : Not reported	D

Map ID		MAP FINDINGS			
Direction Distance Elevation	Site			Database(s)	EDR ID Number EPA ID Number
	Total amount of funds p	tinued) ted for mining disturbance: osted by the mine for reclamation: ost Estimate for reclamation:	408 Not reported Not reported -13545912.237 4605514.4304		S117662464
B4 South 1/8-1/4 0.179 mi. 945 ft.	HALLIBURTON 700 RIVER RD RIO VISTA, CA 94571 Site 1 of 5 in cluster B			SWEEPS UST	S106927030 N/A
Relative:	SWEEPS UST:				
Higher	Name:	HALLIBURTON			
Actual: 12 ft. B5	Address: City: Status: Comp Number: Number: Board Of Equalization: Referral Date: Action Date: Created Date: Owner Tank Id: SWRCB Tank Id: Tank Status: Capacity: Active Date: Tank Use: STG: Content: Number Of Tanks:	700 RIVER RD RIO VISTA Not reported 70016 Not reported Not reported Not reported Not reported Not reported 48-000-070016-000001 Not reported 1 Not reported 1 Not reported UNKNOWN PRODUCT Not reported 1		CERS HAZ WASTE	S121787990
B5 South 1/8-1/4 0.215 mi. 1136 ft.	680 RIVER RD RIO VISTA, CA 94571 Site 2 of 5 in cluster B			CERS HAZ WASTE CERS	N/A
Relative:	CERS HAZ WASTE:				
Higher Actual: 12 ft.	Name: Address: City,State,Zip: Site ID: CERS ID: CERS Description:	WEATHERFORD 680 RIVER RD RIO VISTA, CA 9457 55767 10413805 Hazardous Waste Ge			
	CERS: Name: Address: City,State,Zip: Site ID: CERS ID: CERS Description: Violations:	WEATHERFORD 680 RIVER RD RIO VISTA, CA 9457 55767 10413805 Chemical Storage Fa			

EDR ID Number Database(s) EPA ID Number

THERFORD (Continued)	S1217
Site ID:	55767
Site Name:	Weatherford
Violation Date:	04-21-2022
Citation:	HSC 6.95 Multiple - California Health and Safety Code, Chapter 6.95, Section(s) Multiple
/iolation Description: /iolation Notes:	Business Plan Program - Administration/Documentation - General Provide NFPA placard or similar notice on propane tank, and on the
	exterior of the shop. Label compressed air tank. "Compressed Air" would be sufficient. The large red metal tank and smaller auxiliary diesel tank, which are both empty at this time, shall either be marked empty with the date emptied, or placarded with the material stored inside if used as a container.
Violation Division:	Solano County Environmental Health
Violation Program:	HMRRP
Violation Source:	CERS,
Site ID:	55767
Site Name:	Weatherford
Violation Date:	10-16-2014
Citation:	HSC 6.95 25508(a)(1) - California Health and Safety Code, Chapter 6.95, Section(s) 25508(a)(1)
Violation Description:	Failure to complete and electronically submit hazardous material
Polaton Description.	inventory information for all reportable hazardous materials on site
/iolation Notes:	at or above reportable quantities.
Violation Division:	Returned to compliance on 06/16/2016. Solano County Environmental Health
Violation Program:	HMRRP
Violation Source:	CERS,
Site ID:	55767
Site Name:	Weatherford
Violation Date:	04-21-2022
Citation:	HSC 6.95 25505(a)(4) - California Health and Safety Code, Chapter 6.95, Section(s) 25505(a)(4)
Violation Description:	Failure to provide initial and annual training to all employees in
	safety procedures in the event of a release or threatened release of a hazardous material or failure to document and maintain training
	records for a minimum of three years.
Violation Notes:	The employee training plan or records shall show that all employees who handle Hazardous Waste have received training regarding Hazardous
	Waste Management and Emergency Response at least annually. The
	training document uploaded to CERS does not contain this information. Update training record with a list of who was trained, and when, and
	either resubmit to CERS or update CERS to indicate that these files
Violation Division:	are now maintained on site within 30 days (5-25-2022).
Violation Program:	Solano County Environmental Health HMRRP
Violation Source:	CERS,
Site ID:	55767
Site Name:	Weatherford
Violation Date:	10-16-2014
Citation:	HSC 6.67 25270.4.5(a) - California Health and Safety Code, Chapter 6.67, Section(s) 25270.4.5(a)
Violation Description:	Failure to perform a five-year review of the SPCC plan.
Violation Notes:	Returned to compliance on 06/16/2016. Appears to be a Tier I Qualified

EDR ID Number Database(s)

EPA ID Number

### WEATHERFORD (Continued)

ATHERFORD (Continued)	S121787990
Violation Division:	Solano County Environmental Health
Violation Program:	HMRRP
Violation Source:	CERS,
Site ID:	55767
Site Name:	Weatherford
Violation Date:	04-21-2022
Citation:	HSC 6.95 25508(a)(3) - California Health and Safety Code, Chapter
	6.95, Section(s) 25508(a)(3)
Violation Description:	Failure to complete and electronically submit a site map with all required content.
Violation Notes:	Observed large propane tank near equipment spray down pad. Update site map to include propane tank and resubmit to CERS within 30 days.
Violation Division:	Solano County Environmental Health
Violation Program:	HMRRP
Violation Source:	CERS,
Site ID:	55767
Site Name:	Weatherford
Violation Date:	04-21-2022
Citation:	HSC 6.95 25508(a)(3) - California Health and Safety Code, Chapter 6.95, Section(s) 25508(a)(3)
Violation Description:	Failure to complete and electronically submit hazardous material
	inventory information for all reportable hazardous materials on site
	at or above reportable quantities.
Violation Notes:	Observed oil soiled pads and clay stored on site. Observed large
	propane tank on site near spray down area. Update Hazardous Material
	Inventory on CERS to include oil soiled cleanup materials and propane
	tank within 30 days.
Violation Division:	Solano County Environmental Health
Violation Program:	HMRRP
Violation Source:	CERS,
Site ID:	55767
Site Name:	Weatherford
Violation Date:	04-21-2022
Citation:	22 CCR 12 66262.34(f) - California Code of Regulations, Title 22,
	Chapter 12, Section(s) 66262.34(f)
Violation Description:	Failure to properly label hazardous waste accumulation containers and portable tanks with the following requirements: "Hazardous Waste",
	name and address of the generator, physical and chemical
	characteristics of the Hazardous Waste, and starting accumulation date.
Violation Notes:	Observed hazardous waste containers with illegible labels, or without
	labels. Observed empty drums not labeled as empty. The locations of
	these containers are described below: Pole barn- Unlabeled drum of
	sludge Waste oil drums illegible 5gallon buckets of tans oil hydraulic
	oil no labels 55 gallon drum of waste pump oil no label Empty drums
	not labeled empty Shop- Label used oil filter drum Provide labels for
	all empty containers and containers with Hazardous Waste within 30
	days.
Violation Division:	Solano County Environmental Health
Violation Program:	HW
Violation Source:	CERS,
Site ID:	55767
Site Name:	Weatherford

EDR ID Number Database(s) EPA ID Number

### WEATHERFORD (Continued)

VE/	ATHERFORD (Continue	ea)	5121
	Violation Date:		10-16-2014
	Citation:		HSC 6.95 25508(a)(1) - California Health and Safety Code, Chapter
			6.95, Section(s) 25508(a)(1)
	Violation Description:		Failure to establish and electronically submit an adequate emergency
			response plan and procedures for a release or threatened release of a
			hazardous material.
	Violation Notes:		Returned to compliance on 06/16/2016.
	Violation Division:		Solano County Environmental Health
	Violation Program:		HMRRP
	Violation Source:		CERS,
	Site ID:		55767
	Site Name:		Weatherford
	Violation Date:		04-21-2022
	Citation:		HSC 6.95 25508(a)(1) - California Health and Safety Code, Chapter 6.95, Section(s) 25508(a)(1)
	Violation Description:		Failure to complete and electronically submit a business plan when
			storing/handling a hazardous material at or above reportable quantities.
	Violation Notes:		Observed the date of most recent CERS submittal as 3/24/2021 Annually
			review the Business Activities, Owner/Operator ID, Hazardous Materials
			Inventory, and Site Map information found on CERS. Revise, or certify
			as adequate, and resubmit information to CERS within 30 days.
	Violation Division:		Solano County Environmental Health
	Violation Program:		HMRRP
	Violation Source:		CERS,
_			
E	valuation:		
	Eval General Type:		Compliance Evaluation Inspection
	Eval Date:		05-01-2018
	Violations Found:		No
	Eval Type:		Routine done by local agency
	Eval Notes:	Not reported	
	Eval Division:		Solano County Environmental Health HW
	Eval Program: Eval Source:		CERS.
	Eval Source.		CERS,
	Eval General Type:		Compliance Evaluation Inspection
	Eval Date:		04-21-2022
	Violations Found:		Yes
	Eval Type:		Routine done by local agency
	Eval Notes:	A routine ins	spection was conducted on this date. Consent to inspect
			Jesus Quintero and Brandon Smith.
	Eval Division:		Solano County Environmental Health
	Eval Program:		HMRRP
	Eval Source:		CERS,
	Eval General Type:		Compliance Evaluation Inspection
	Eval Date:		04-21-2022
	Violations Found:		Yes
	Eval Type:		Routine done by local agency
	Eval Notes:	A routine inc	spection was conducted on this date. Consent to inspect
			Maria Lopez and Jesus Garcia. Copies of hazardous waste
			rovided via email.
	Eval Division:	p.	Solano County Environmental Health
	Eval Program:		HW
	Eval Source:		CERS,

Database(s)

EDR ID Number **EPA ID Number** 

#### WEATHERFORD (Continued)

#### Eval General Type: **Compliance Evaluation Inspection** 10-15-2014 Eval Date: Violations Found: No Routine done by local agency Eval Type: **Eval Notes:** Not reported Eval Division: Solano County Environmental Health Eval Program: HW Eval Source: CERS, Eval General Type: **Compliance Evaluation Inspection** Eval Date: 05-01-2018 Violations Found: No Eval Type: Routine done by local agency Eval Notes: Not reported Eval Division: Solano County Environmental Health HMRRP Eval Program: Eval Source: CERS, Eval General Type: **Compliance Evaluation Inspection** 10-16-2014 Eval Date: Violations Found: Yes Eval Type: Routine done by local agency Eval Notes: Not reported Eval Division: Solano County Environmental Health Eval Program: HMRRP Eval Source: CERS, Eval General Type: **Compliance Evaluation Inspection** Eval Date: 11-03-2015 Violations Found: No Eval Type: Routine done by local agency Eval Notes: Not reported Eval Division: Solano County Environmental Health Eval Program: HMRRP Eval Source: CERS, Coordinates: Site ID: 55767 Facility Name: Weatherford Env Int Type Code: HWG Program ID: 10413805 Coord Name: Not reported Ref Point Type Desc: Center of a facility or station., Latitude: 38.172360 Longitude: -121.677770 Affiliation: Affiliation Type Desc: **Environmental Contact** Entity Name: Robert Hassebrock Entity Title: Not reported Affiliation Address: PO Box 31 Affiliation City: Santa Paula Affiliation State: CA Affiliation Country: Not reported Affiliation Zip: 93061-0031 Affiliation Phone:

Database(s)

EDR ID Number EPA ID Number

#### WEATHERFORD (Continued)

Affiliation Type Desc: Entity Name: Entity Title: Affiliation Address: Affiliation City: Affiliation City: Affiliation State: Affiliation Country: Affiliation Zip: Affiliation Phone:

Affiliation Type Desc: Entity Name: Entity Title: Affiliation Address: Affiliation City: Affiliation State: Affiliation Country: Affiliation Zip: Affiliation Phone:

Affiliation Type Desc: Entity Name: Entity Title: Affiliation Address: Affiliation City: Affiliation State: Affiliation Country: Affiliation Zip: Affiliation Phone:

Affiliation Type Desc: Entity Name: Entity Title: Affiliation Address: Affiliation City: Affiliation State: Affiliation Country: Affiliation Zip: Affiliation Phone:

Affiliation Type Desc: Entity Name: Entity Title: Affiliation Address: Affiliation City: Affiliation State: Affiliation Country: Affiliation Zip: Affiliation Phone:

Affiliation Type Desc: Entity Name: Entity Title: Affiliation Address: Affiliation City: Affiliation State: Affiliation Country: Operator Weatherford Not reported Not reported Not reported Not reported Not reported (707) 374-6493,

CUPA District Solano County Env Health Not reported 675 Texas Street, Suite 5500 Fairfield CA Not reported 94533 (707) 784-6765,

Legal Owner Rick Benton Not reported 2816 Fruitvale Ave Bakersfield CA United States 93308-5199 (661) 328-7100,

Document Preparer Robert Hassebrock Not reported Not reported Not reported Not reported Not reported Not reported Not reported

Facility Mailing Address Mailing Address Not reported 680 River Road Rio Vista CA Not reported 94571

Identification Signer Robert Hassebrock QHSE Manager, US Pacific Area Not reported Not reported Not reported Not reported

Database(s)

EDR ID Number **EPA ID Number** 

### WEATHERFORD (Continued)

Affiliation Zip: Affiliation Phone:

Affiliation Type Desc: Entity Name: Entity Title: Affiliation Address: Affiliation City: Affiliation State: Affiliation Country: Affiliation Zip: Affiliation Phone:

## Not reported

•

Parent Corporation Weatherford Not reported Not reported Not reported . Not reported Not reported Not reported

B6 South 1/8-1/4	WEATHERFORD US LP 680 RIVER RD RIO VISTA, CA 94571	RCRA-SQG 1000274274 FINDS CAD982403974 ECHO
0.215 mi. 1136 ft.	Site 3 of 5 in cluster B	
0.215 mi. 1136 ft. Relative: Higher Actual: 12 ft.	Site 3 of 5 in cluster B RCRA Listings: Date Form Received by Agency: Handler Name: Handler Address: Handler City,State,Zip: EPA ID: Contact Name: Contact Name: Contact City,State,Zip: Contact Telephone: Contact Telephone: Contact Fax: Contact Fax: Contact Title: EPA Region: Land Type: Federal Waste Generator Description: Non-Notifier: Biennial Report Cycle: Accessibility: Active Site Indicator: State District Owner: State District Owner: State District Owner: State District Owner: Mailing Address: Mailing Address: Mailing City,State,Zip: Owner Name: Operator Name: Operator Type: Short-Term Generator Activity: Importer Activity: Mixed Waste Generator: Transfer Facility Activity: Recycler Activity with Storage: Small Quantity On-Site Burner Exemption: Smelting Melting and Refining Furnace Exemption:	20050708 Paul Graham Drilling & Service 680 RIVER RD RIO VISTA, CA 94571 CAD982403974 KEVIN GRAHAM 680 RIVER RD RIO VISTA, CA 94571 707-374-5123 Not reported KEVIN@PAULGRAHAMDRILLING.COM Not reported 09 Private Small Quantity Generator Not reported Not reported Not reported Handler Activities Ca 2 P O BOX 669 RIO VISTA, CA 94571 Kevin P Graham Private Paul Graham Drilling And Service Co Private No No No No No
	Underground Injection Control: Off-Site Waste Receipt:	No No

Database(s)

EDR ID Number EPA ID Number

### WEATHERFORD US LP (Continued)

Universal Waste Indicator:	No
Universal Waste Destination Facility:	No
Federal Universal Waste:	No
Active Site State-Reg Handler:	
Federal Facility Indicator:	Not reported
Hazardous Secondary Material Indicator:	N
Sub-Part K Indicator:	Not reported
2018 GPRA Permit Baseline:	Not on the Baseline
2018 GPRA Renewals Baseline:	Not on the Baseline
202 GPRA Corrective Action Baseline:	No
Subject to Corrective Action Universe:	No
Non-TSDFs Where RCRA CA has Been Imposed Universe:	No
Corrective Action Priority Ranking:	No NCAPS ranking
Environmental Control Indicator:	No
Institutional Control Indicator:	No
Human Exposure Controls Indicator:	N/A
Groundwater Controls Indicator:	N/A
Significant Non-Complier Universe:	No
Unaddressed Significant Non-Complier Universe:	No
Addressed Significant Non-Complier Universe:	No
Significant Non-Complier With a Compliance Schedule Universe:	No
Financial Assurance Required:	Not reported
Handler Date of Last Change:	20051208
Recognized Trader-Importer:	No
Recognized Trader-Exporter:	No
Importer of Spent Lead Acid Batteries:	No
Exporter of Spent Lead Acid Batteries:	No
Recycler Activity Without Storage:	No
Manifest Broker:	No
Sub-Part P Indicator:	No

#### Hazardous Waste Summary: Waste Code: D001 Waste Description: Ignitable Waste

Handler - Owner Operator:

Owner/Operator Indicator:	Operator	
Owner/Operator Name: PAUL GRAHAM DRILLING AND SERVICE CO		
Legal Status:	Private	
Date Became Current:	19820301	
Date Ended Current:	Not reported	
Owner/Operator Address:	Not reported	
Owner/Operator City,State,Zip:	Not reported	
Owner/Operator Telephone:	Not reported	
Owner/Operator Telephone Ext:	Not reported	
Owner/Operator Fax:	Not reported	
Owner/Operator Email:	Not reported	
Owner/Operator Indicator:	Owner	
Owner/Operator Name: PAUL J GRAHAM		
Legal Status:	Private	
Date Became Current:	Not reported	
Date Ended Current:	Not reported	
Owner/Operator Address:	NOT REQUIRED	
Owner/Operator City,State,Zip:	NOT REQUIRED, ME 99999	

#### 1000274274

WEATHERFORD US LP (Continued)

## MAP FINDINGS

Database(s)

EDR ID Number EPA ID Number

### 1000274274

Owner/Operator Telephone:	415-555-1212
Owner/Operator Telephone Ext:	Not reported
Owner/Operator Fax:	Not reported
Owner/Operator Email:	Not reported
Owner/Operator Indicator: Owner/Operator Name: KEVIN P GRAHAM Legal Status: Date Became Current: Date Ended Current: Owner/Operator Address:	Owner Private 20000229 Not reported PO BOX 370
Owner/Operator City,State,Zip:	RIO VISTA, CA 94571
Owner/Operator Telephone:	Not reported
Owner/Operator Telephone Ext:	Not reported
Owner/Operator Fax:	Not reported
Owner/Operator Email:	Not reported
Owner/Operator Indicator: Owner/Operator Name: NOT REQUIRED	Operator
Legal Status:	Private
Date Became Current:	Not reported
Date Ended Current:	Not reported
Owner/Operator Address:	NOT REQUIRED
Owner/Operator City,State,Zip:	NOT REQUIRED, ME 99999
Owner/Operator Telephone:	415-555-1212
Owner/Operator Telephone Ext:	Not reported
Owner/Operator Fax:	Not reported
Owner/Operator Email:	Not reported
Historic Generators: Receive Date:	19900226
Handler Name: PAUL GRAHAM DRILL Federal Waste Generator Description: State District Owner: Large Quantity Handler of Universal Waste: Recognized Trader Importer: Recognized Trader Exporter: Spent Lead Acid Battery Importer: Spent Lead Acid Battery Exporter: Current Record: Non Storage Recycler Activity: Electronic Manifest Broker:	Not a generator, verified Ca No No No No No Not reported Not reported
Receive Date:	20050708
Handler Name: PAUL GRAHAM DRILL	ING & SERVICE
Federal Waste Generator Description:	Small Quantity Generator
State District Owner:	Ca
Large Quantity Handler of Universal Waste:	No
Recognized Trader Importer:	No
Recognized Trader Exporter:	No
Spent Lead Acid Battery Importer:	No
Spent Lead Acid Battery Exporter:	Yes
Current Record:	Not reported
Non Storage Recycler Activity:	Not reported
Electronic Manifest Broker:	Not reported

Database(s)

EDR ID Number EPA ID Number

WEATHERFORD US L	P (Continued)		1000274274
List of NAICS Codes NAICS Code: NAICS Descriptio		213111 DRILLING OIL AND GAS WELLS	
NAICS Code: NAICS Descriptio	n:	213112 SUPPORT ACTIVITIES FOR OIL AND GAS OPERATIONS	
Facility Has Receive Violations:	d Notices of Violat	ions: No Violations Found	
Evaluation Action Su Evaluations:	ımmary:	No Evaluations Found	
FINDS: Registry ID:	110070539	387	
Click Here for FR	S Facility Detail Re	eport:	
Environmental Intere	The Resource Co (RCRAInfo) is EP Resource Conser Hazardous and S types of information	nservation and Recovery Act Information System A's comprehensive information system in support of the vation and Recovery Act (RCRA) of 1976 and the olid Waste Amendments (HSWA) of 1984. It tracks many on about generators, transporters, treaters, users of hazardous waste.	
Click Here for FR	S Facility Detail Re	aport:	
Environmental Intere	est/Information Sys The California Em- implemented a ne combines and me systems managed Environmental Re California Integrat Inventory (TRI). The Resource Co (RCRAInfo) is EP Resource Conser Hazardous and S types of information storers, and dispon California's Hazar provides information transporters, and	tem: vironmental Protection Agency (CalEPA) has recently we data warehouse system (nSite). This data warehouse rges facility and site information from five different d within CalEPA. The five systems are: California sporting System (CERS),EnviroStor, GeoTracker, ted Water Quality System (CIWQS), andToxic Release nservation and Recovery Act Information System A's comprehensive information system in support of the vation and Recovery Act (RCRA) of 1976 and the olid Waste Amendments (HSWA) of 1984. It tracks many on about generators, transporters, treaters, users of hazardous waste. dous Waste Tracking System Data Mart (HWTS-DATAMART) on on hazardous waste shipments for generators, treatment, storage, and disposal facilities.	
	•••	k while viewing on your computer to access detail in the EDR Site Report.	
ECHO: Envid: Registry ID: DFR URL: Name: Address:		1000274274 110002805340 http://echo.epa.gov/detailed-facility-report?fid=11000280534 PAUL GRAHAM DRILLING & SERVICE 680 RIVER RD	0

Map ID Direction		MAP FINDINGS
Distance Elevation	Site	
	WEATHERFORD US LP (Continued)	
	City,State,Zip:	RIO VISTA, CA 94571
B7	WEATHERFORD US LP	
South	680 RIVER RD	
1/8-1/4 0.215 mi.	RIO VISTA, CA 94571	
1136 ft.	Site 4 of 5 in cluster B	

١ſ

**Relative:** Higher

Actual: 12 ft.

**RCRA** Listings: Date Form Received by Agency: 20190213 Handler Name: Weatherford Us Lp 680 RIVER RD Handler Address: Handler City, State, Zip: RIO VISTA, CA 94571 EPA ID: CAL000443621 Contact Name: MIKE MILLS Contact Address: 680 RIVER RD Contact City, State, Zip: RIO VISTA, CA 94571 Contact Telephone: 707-689-7973 Contact Fax: Not reported MICHAEL.MILLS@WEATHFORD Contact Email: Contact Title: Not reported EPA Region: 09 Land Type: Not reported Federal Waste Generator Description: Not a generator, verified Non-Notifier: Not reported **Biennial Report Cycle:** Not reported Accessibility: Not reported Active Site Indicator: Handler Activities State District Owner: Not reported State District: Not reported Mailing Address: 2000 ST JAMES PL Mailing City, State, Zip: HOUSTON, TX 77056 **Owner Name:** Weatherford Us Lp Owner Type: Other Operator Name: Mike Mills Operator Type: Other Short-Term Generator Activity: No Importer Activity: No Mixed Waste Generator: No Transporter Activity: No Transfer Facility Activity: No Recycler Activity with Storage: No Small Quantity On-Site Burner Exemption: No Smelting Melting and Refining Furnace Exemption: No **Underground Injection Control:** No Off-Site Waste Receipt: No Universal Waste Indicator: Yes Universal Waste Destination Facility: Yes Federal Universal Waste: No Active Site State-Reg Handler: ---Federal Facility Indicator: Not reported Hazardous Secondary Material Indicator: Ν Sub-Part K Indicator: Not reported 2018 GPRA Permit Baseline: Not on the Baseline 2018 GPRA Renewals Baseline: Not on the Baseline 202 GPRA Corrective Action Baseline: No Subject to Corrective Action Universe: No

No

Non-TSDFs Where RCRA CA has Been Imposed Universe:

EDR ID Number

**EPA ID Number** 

1000274274

1024874963 CAL000443621

Database(s)

RCRA NonGen / NLR

EDR ID Number Database(s) EPA ID Number

#### WEATHERFORD US LP (Continued)

Corrective Action Priority Ranking: Environmental Control Indicator: Institutional Control Indicator: Human Exposure Controls Indicator: Groundwater Controls Indicator: Significant Non-Complier Universe: Unaddressed Significant Non-Complier Universe: Addressed Significant Non-Complier Universe: Significant Non-Complier Universe: Significant Non-Complier Universe: Significant Non-Complier With a Compliance Schedule Universe: Financial Assurance Required: Handler Date of Last Change: Recognized Trader-Importer: Recognized Trader-Exporter: Importer of Spent Lead Acid Batteries: Exporter of Spent Lead Acid Batteries: Recycler Activity Without Storage: Manifest Broker:	No NCAPS ranking No N/A N/A No No No No No reported 20190222 No No No No No No No
Sub-Part P Indicator:	No

Handler - Owner Operator:
Owner/Operator Indicator:
Owner/Operator Name: WEATHERFORD US LP
Legal Status:
Date Became Current:
Date Ended Current:
Owner/Operator Address:
Owner/Operator City,State,Zip:
Owner/Operator Telephone:
Owner/Operator Telephone Ext:
Owner/Operator Fax:
Owner/Operator Email:

Owner/Operator Indicator: Owner/Operator Name: MIKE MILLS Legal Status: Date Became Current: Date Ended Current: Owner/Operator Address: Owner/Operator City,State,Zip: Owner/Operator Telephone: Owner/Operator Telephone Ext: Owner/Operator Fax: Owner/Operator Email:

Historic Generators:

Owner

Other Not reported Not reported 2000 ST JAMES PL HOUSTON, TX 77056 713-836-4000 Not reported Not reported Not reported

#### Operator

Other Not reported Not reported 680 RIVER RD RIO VISTA, CA 94571 707-689-7973 Not reported Not reported Not reported

#### 20190213

- Receive Date: Handler Name: WEATHERFORD US LP Federal Waste Generator Description: State District Owner: Large Quantity Handler of Universal Waste: Recognized Trader Importer: Recognized Trader Exporter: Spent Lead Acid Battery Importer: Spent Lead Acid Battery Exporter: Current Record:
- Not a generator, verified Not reported No No No No Yes

#### 1024874963

Map ID Direction		MAP FINDINGS			
Distance Elevation	Site			Database(s)	EDR ID Number EPA ID Number
	WEATHERFORD US LP (Continued)				1024874963
					1024074000
	Non Storage Recycler Activity: Electronic Manifest Broker:	Not reported Not reported			
	List of NAICS Codes and Descriptions: NAICS Code:	238910			
	NAICS Description:	SITE PREPARATION CONTRA	ACTORS		
	Facility Has Received Notices of Violati Violations:	ons: No Violation	s Found		
	Evaluation Action Summary: Evaluations:	No Evaluatio	ons Found		
B8 South 1/8-1/4 0.215 mi. 1136 ft.	PAUL GRAHAM DRILLING & SERVICE 680 RIVER RD. RIO VISTA, CA Site 5 of 5 in cluster B	co.		AST	A100337854 N/A
Relative: Higher	AST: Name:	PAUL GRAHAM DRILLING & S			
-	Address:	680 RIVER RD.	SERVICE CO.		
Actual: 12 ft.	City/Zip:	RIO VISTA,			
12.10	Certified Unified Program Agencies:				
	Owner:	Not reported			
	Total Gallons:	7,500			
	CERSID:	Not reported			
	Facility ID:	Not reported			
	Business Name:	Not reported			
	Phone: Fax:	Not reported Not reported			
	Mailing Address:	Not reported			
	Mailing Address City:	Not reported			
	Mailing Address State:	Not reported			
	Mailing Address Zip Code:	Not reported			
	Operator Name:	Not reported			
	Operator Phone:	Not reported			
	Owner Phone:	Not reported			
	Owner Mail Address: Owner State:	Not reported Not reported			
	Owner Zip Code:	Not reported			
	Owner Country:	Not reported			
	Property Owner Name:	Not reported			
	Property Owner Phone:	Not reported			
		Not reported			
	Property Owner Mailing Address:				
	Property Owner City:	Not reported			
	Property Owner City: Property Owner Stat :	Not reported			
	Property Owner City: Property Owner Stat : Property Owner Zip Code:	Not reported Not reported			
	Property Owner City: Property Owner Stat :	Not reported			

Database(s)

EDR ID Number EPA ID Number

9 SSW 1/4-1/2 0.394 mi. 2081 ft.	FISHER BROS. INC. 550 RIVER RD RIO VISTA, CA 94571			LUST SWEEPS UST HIST UST Cortese HIST CORTESE	S103934429 N/A
Relative:				CERS	
Higher	SOLANO CO. LUST:				
Actual:	Name:	FISHER BF	-		
11 ft.	Address:	550 RIVER			
	City,State,Zip: Region:	RIO VISTA SOLANO	, CA 94571		
	Facility ID:	70013			
	Facility Status:				
	Facility Status Desc:	Inactive			
	Facility Phone:	Not reporte	d		
	Program:	29S			
	Inventory Number:	1			
	Inventory Type: Inventory Description:	Not reporte	ed Site (138)		
	Last service/permit exp:	•			
	Last service date:	Not reporte			
	District:	SUP-DIST			
	Inspector:	Kaltreider, I	Visty		
	Call Back:	Not reporte	d		
	LUST: Name:		FISHER BROTHERS		
	Address:		550 RIVER RD		
	City,State,Zip:		RIO VISTA, CA 94571		
	Lead Agency:		SOLANO COUNTY LOP		
	Case Type:		LUST Cleanup Site		
	Geo Track:		http://geotracker.waterboards.ca.gov/profile_rep	ort.asp?global_id=	Г0609500340
	Global Id:		T0609500340		
	Latitude:		38.1707314		
	Longitude: Status:		-121.6783841 Completed - Case Closed		
	Status Date:		05/14/1996		
	Case Worker:		Not reported		
	RB Case Number:		480052		
	Local Agency:		SOLANO COUNTY		
	File Location:		Not reported		
	Local Case Number:		70013 Soil		
	Potential Media Affect: Potential Contaminants	of Concern.	Soil Gasoline		
	EPA Region:		9		
	Coordinate Source:		Manual Entry on Screens		
	Cuf Case:		NO		
	Quantity Released Gallo	ons:	Not reported		
	Begin Date:		04/20/1988		
	Leak Reported Date: How Discovered:		01/07/1993 Tank Closure		
	How Discovered Descrip	otion.	Not reported		
	Discharge Source:		Other		
	Discharge Cause:		Unknown		
	Stop Method:		Not reported		
	Stop Description:		Not reported		
	No Further Action Date:		05/14/1996		
	CA Water Watershed Na	ame:	Sacramento Delta (510.00)		

EDR ID Number Database(s) **EPA ID Number** 

#### FISHER BROS. INC. (Continued)

Military DOD Site:

RWQCB Region:

Site History:

Contact Type:

Contact Name: Organization Name:

Phone Number:

Action Type:

Address: City:

Email:

LUST: Global Id:

Date:

Date:

Date:

Date:

Date:

Date: Action:

Date: Action:

Action: Global Id:

Action:

Global Id:

Action Type:

Action Type:

Global Id: Action Type:

Global Id:

Action Type:

Action:

Global Id:

Action Type:

Action:

Global Id:

Action Type:

Action:

Global Id:

Action Type:

LUST: Global Id:

Dwr Groundwater Subbasin Name: Sacramento Valley - Solano (5-021.66) Disadvantaged Community: Not reported CA Enviroscreen 3 Score: 81-85% CA Enviroscreen 4 Score: 75-80% No Facility Project Subtype: Not reported CENTRAL VALLEY RWQCB (REGION 5S) Not reported T0609500340 Local Agency Caseworker SOLANO COUNTY SOLANO COUNTY 675 TEXAS STREET, SUITE 2500 FAIRFIELD Not reported Not reported T0609500340 ENFORCEMENT 05/14/1996 Closure/No Further Action Letter T0609500340 Other 04/20/1988 Leak Discovery T0609500340 Other 01/07/1993 Leak Reported T0609500340 RESPONSE 02/23/1988 Correspondence T0609500340 ENFORCEMENT 01/07/1993 Unauthorized Release Form T0609500340 Other 04/20/1988 Leak Stopped T0609500340 RESPONSE 03/07/1989 Correspondence T0609500340 RESPONSE

Database(s)

EDR ID Number **EPA ID Number** 

#### FISHER BROS. INC. (Continued) Date: 05/18/1988 Action: Correspondence LUST: T0609500340 Global Id: Open - Case Begin Date Status: 04/20/1988 Status Date: Global Id: T0609500340 Status: Completed - Case Closed 05/14/1996 Status Date: LUST REG 5: FISHER BROTHERS Name: Address: 550 RIVER RD **RIO VISTA** City: Region: 5 Case Closed Status: Case Number: 480052 Soil only Case Type: Substance: GASOLINE Staff Initials: JIM Lead Agency: Local Program: LUST MTBE Code: N/A SWEEPS UST: FISHER BROS. INC. Name: Address: 550 RIVER RD City: **RIO VISTA** Status: Not reported Comp Number: 70013 Number: Not reported Board Of Equalization: Not reported Referral Date: Not reported Action Date: Not reported Not reported Created Date: Owner Tank Id: Not reported SWRCB Tank Id: 48-000-070013-000001 Tank Status: Not reported Capacity: Not reported Active Date: UNKNOWN Tank Use: STG: PRODUCT Content: Not reported Number Of Tanks: 1 HIST UST: FISHER BROS INC Name: 550 RIVER ROAD Address: City,State,Zip: RIO VISTA, CA 94571 File Number: 00021284 URL: https://documents.geotracker.waterboards.ca.gov/ustpdfs/pdf/00021284.pdf Region: Not reported

Database(s)

EDR ID Number EPA ID Number

### FISHER BROS. INC. (Continued)

Facility ID:	Not reported
Facility Type:	Not reported
Other Type:	Not reported
Contact Name:	Not reported
Telephone:	Not reported
Owner Name:	Not reported
Owner Address:	Not reported
Owner City,St,Zip:	Not reported
Total Tanks:	Not reported
Tank Num:	Not reported
Container Num:	Not reported
Year Installed:	Not reported
Tank Capacity:	Not reported
Tank Used for:	Not reported
Type of Fuel:	Not reported
Container Construction Thickness:	Not reported
Leak Detection:	Not reported

Click here for Geo Tracker PDF:

### CORTESE:

CORTESE:	
Name:	FISHER BROTHERS
Address:	550 RIVER RD
City,State,Zip:	RIO VISTA, CA 94571
Region:	CORTESE
Envirostor Id:	Not reported
Global ID:	T0609500340
Site/Facility Type:	LUST CLEANUP SITE
Cleanup Status:	COMPLETED - CASE CLOSED
Status Date:	Not reported
Site Code:	Not reported
Latitude:	Not reported
Longitude:	Not reported
Owner:	Not reported
Enf Type:	Not reported
Swat R:	Not reported
Flag:	active
Order No:	Not reported
Waste Discharge System No:	Not reported
Effective Date:	Not reported
Region 2:	Not reported
WID Id:	Not reported
Solid Waste Id No:	Not reported
Waste Management Uit Name:	Not reported
File Name:	Active Open

### HIST CORTESE:

edr_fname:	FISHER BROTHERS
edr_fadd1:	550 RIVER
City,State,Zip:	RIO VISTA, CA 94571
Region:	CORTESE
Facility County Code:	48
Reg By:	LTNKA
Reg Id:	480052

Affiliation City:

Affiliation Zip:

Affiliation State:

Affiliation Country:

Affiliation Phone:

MAP FINDINGS

Database(s)

EDR ID Number **EPA ID Number** 

#### FISHER BROS. INC. (Continued)

S103934429

CERS:	
Name:	FISHER BROTHERS
Address:	550 RIVER RD
City,State,Zip:	RIO VISTA, CA 94571
Site ID:	654101
CERS ID:	T0609500340
CERS Description:	Leaking Underground Storage Tank Cleanup Site
Affiliation:	
Affiliation Type Desc:	Local Agency Caseworker
Entity Name:	SOLANO COUNTY - SOLANO COUNTY
Entity Title:	Not reported
Affiliation Address:	675 TEXAS STREET, SUITE 2500

Local Agency Caseworker SOLANO COUNTY - SOLANO COUNTY Not reported 675 TEXAS STREET, SUITE 2500 FAIRFIELD CA Not reported Not reported

#### 10 FORMER CITY OF RIO VISTA LANDFILL SSW **301 AIRPORT ROAD** 1/4-1/2 RIO VISTA, CA 94571 0.485 mi. 2563 ft. **Relative:** SWF/LF (SWIS): Higher Name: **RIO VISTA SANITARY LANDFILL** 301 AIRPORT ROAD Address: Actual: City,State,Zip: RIO VISTA, CA 94571 12 ft. Region: STATE 48-AA-0004 Facility ID: SWIS Number: 48-AA-0004 Point of Contact: Janelle Heinzler Is Archived: No Is Closed Illegal Abandoned: Yes Is Site Inert Debris Engineered Fill: No Is Financial Assurances Responsible: Yes Absorbed On: Not reported **Operational Status:** Closed Absorbed By: Not reported **Closed Illegal Abandoned Category:** C1 110013910688 EPA Federal Registry ID: ARB District: Yolo-Solano SWRCB Region: **Central Valley** Local Government: Rio Vista Reporting Agency Legal Name: County of Solano Reporting Agency Department: Department of Resource Management Enforcing Agency Legal Name: County of Solano Enforcing Agency Department: Department of Resource Management **Regulation Status:** Permitted Activity: SWIS Number: 48-AA-0004 Site Name: Rio Vista Sanitary Landfill Activity: Solid Waste Landfill Activity Is Archived: No Disposal Category:

SWF/LF	S102362712
Financial Assurance	N/A
NPDES	
CERS	

TC7504317.2s Page 31

Database(s)

EDR ID Number EPA ID Number

#### FORMER CITY OF RIO VISTA LANDFILL (Continued)

Activity Classification: WDR Number: WDR Landfill Class: Cease Operation: Cease Operation Type: Inspection Frequency: Throughput: **Throughput Units:** Remaining Capacity: Remaining Capacity Date: Capacity: Capacity Units: **Total Acreage: Disposal Acreage:** Permitted Elevation: Permitted Elevation Type: Permitted Depth: Permitted Depth Type: Point of Contact: Site Operational Status: Site Regulatory Status: Site Is Archived: Is Closed Illegal Abandoned: Is Site Inert Debris Engineered Fill: Is Financial Assurances Responsible: Absorbed On: Absorbed By: **Closed Illegal Abandoned Category:** EPA Federal Registry ID: County: ARB District: SWRCB Region: Local Government: Street Address: City: State: ZIP Code: Reporting Agency Legal Name: Reporting Agency Department: Enforcing Agency Legal Name: Enforcing Agency Department:

SWIS Number: Site Name: Site Operational Status: Site Type: Site Regulatory Status:

Operator:

Site Regulatory Status: Latitude: Longitude: Is Archived: Operator: Started On: Contact Name: Contact Name: Contact Title: Contact Email: Contact Phone:

Solid Waste Facility Not reported Ш 10/1/1992 Actual Quarterly 15 Tons per day Not reported Not reported Not reported Not reported 20 0 Not reported Not reported Not reported Not reported Janelle Heinzler Closed Permitted No Yes No Yes Not reported Not reported C1 1.1001391069e+11 Solano Yolo-Solano Central Valley Rio Vista 301 Airport Road Rio Vista CA 94571 County of Solano Department of Resource Management County of Solano Department of Resource Management

48-AA-0004 Rio Vista Sanitary Landfill Closed Disposal Only Permitted 38.1775 -121.68944 No Rio Vista Sanitation Service Not reported Silvio Garaventa President Not reported (707) 374-5644

PO Box 607 Rio Vista

CA

94571

EDR ID Number Database(s) EPA ID Number

#### FORMER CITY OF RIO VISTA LANDFILL (Continued)

Street Address: Operator City: Operator State: Operator Zip:

#### Owner:

SWIS Number: Owner: Owner Address: Owner City: Owner State: Owner Zip: Site Name: Site Operational Status: Site Type: Site Regulatory Status: Latitude: Longitude: Is Archived: Started On: Contact Name: Contact Title: Contact Email: Contact Phone:

Waste:

SWIS Number: Site Name: Activity: Waste Type: Site Is Archived: Site Operational Status: Site Regulatory Status: Site Type: Point of Contact: Activity Is Archived: Activity Operational Status: Activity Regulatory Status: Activity Category: Activity Classification:

Financial Assurance 2: Name: Address: City,State,Zip: SWIS Number: Review Date: Log Type: Coverage: Adequate Mechanism: Mechanism: Disbursements: Inflation Estimate: Inflation Estimate Plan Cost Estimate: 48-AA-0004 City of Rio Vista 1 Main St Rio Vista CA 94571 Rio Vista Sanitary Landfill Closed **Disposal Only** Permitted 38.1775 -121.68944 No Not reported Robin Borre Finance Director rborre@ci.rio-vista.ca.us (707) 374-2176

48-AA-0004 Rio Vista Sanitary Landfill Solid Waste Landfill Mixed Municipal No Closed Permitted Disposal Only Janelle Heinzler No Closed Permitted Disposal Solid Waste Facility

RIO VISTA SANITARY LANDFILL 301 AIRPORT ROAD RIO VISTA, CA 94571 48-AA-0004 06/03/2020 Postclosure 44197 Yes Pledge of Revenue 0 44197 06/01/2020 41521

12/01/2015 City of Rio Vista Database(s)

EDR ID Number EPA ID Number

#### FORMER CITY OF RIO VISTA LANDFILL (Continued)

Plan Cost Date: Responsible Party: Financial Assurances Provider Name:

Contact Info: SWIS Number: Company Name: Contact Name: Title: Email: Phone: Not reported 48-AA-0004 City of Rio Vista Robin Borre Finance Director rborre@ci.rio-vista.ca.us (707) 374-2176

**RIO VISTA SANITARY LANDFILL** 

Name: Address: City,State,Zip: SWIS Number: **Review Date:** Log Type: Coverage: Adequate Mechanism: Mechanism: Disbursements: Inflation Estimate: Inflation Estimate Date: Plan Cost Estimate: Plan Cost Date: Responsible Party: Financial Assurances Provider Name:

Contact Info: SWIS Number: Company Name: Contact Name: Title: Email: Phone:

Name: Address: City,State,Zip: SWIS Number: **Review Date:** Log Type: Coverage: Adequate Mechanism: Mechanism: Disbursements: Inflation Estimate: Inflation Estimate Date: Plan Cost Estimate: Plan Cost Date: Responsible Party: Financial Assurances Provider Name: Contact Info:

ontact Info: SWIS Number: Company Name: 301 AIRPORT ROAD RIO VISTA, CA 94571 48-AA-0004 06/03/2020 **Corrective Action** 1153850 Yes Pledge of Revenue 0 1153850 06/01/2020 1083977 12/02/2015 Citv of Rio Vista Not reported 48-AA-0004 City of Rio Vista **Robin Borre Finance Director** rborre@ci.rio-vista.ca.us (707) 374-2176

**RIO VISTA SANITARY LANDFILL** 301 AIRPORT ROAD RIO VISTA, CA 94571 48-AA-0004 06/03/2020 Closure 0 Yes Not reported 0 0 Not reported 0 07/06/2015 City of Rio Vista Not reported

48-AA-0004 City of Rio Vista

Database(s)

EDR ID Number EPA ID Number

## FORMER CITY OF RIO VISTA LANDFILL (Continued)

Contact Name:	Robin Borre
Title:	Finance Director
Email:	rborre@ci.rio-vista.ca.us
Phone:	(707) 374-2176

### NPDES:

11	DES:	
	Name:	FORMER CITY OF RIO VISTA LANDFILL
	Address:	301 AIRPORT ROAD
	City,State,Zip:	RIO VISTA, CA 94571
	Facility Status:	Not reported
	NPDES Number:	Not reported
	Region:	Not reported
	Agency Number:	Not reported
	Regulatory Measure ID:	Not reported
	Place ID:	Not reported
	Order Number:	Not reported
	WDID:	5S48NEC012106
	Regulatory Measure Type:	Industrial
	Program Type:	Not reported
	Adoption Date Of Regulatory Measure:	Not reported
	Effective Date Of Regulatory Measure:	Not reported
	Termination Date Of Regulatory Measure:	Not reported
	Expiration Date Of Regulatory Measure:	Not reported
	Discharge Address:	Not reported
	Discharge Name:	Not reported
	Discharge City:	Not reported
	Discharge State:	Not reported
	Discharge Zip:	Not reported
	Status:	Active
	Status Date:	04/04/2023
	Operator Name:	City of Rio Vista
	Operator Address:	One Main Street
	Operator City:	Rio Vista
	Operator State:	California
	•	94571
	Operator Zip:	94371
	Name:	FORMER CITY OF RIO VISTA LANDFILL
	Address:	301 AIRPORT ROAD
	City,State,Zip:	RIO VISTA, CA 94571
	Facility Status:	Active
	NPDES Number:	CAS000001
	Region:	5S
	Agency Number:	0
	Regulatory Measure ID:	557908
	Place ID:	Not reported
	Order Number:	97-03-DWQ
	WDID:	5S48NEC012106
	Regulatory Measure Type:	Enrollee
	Program Type:	Industrial
	Adoption Date Of Regulatory Measure:	Not reported
	Effective Date Of Regulatory Measure:	04/04/2023
	Termination Date Of Regulatory Measure:	Not reported
	Expiration Date Of Regulatory Measure:	Not reported
	Discharge Address:	One Main Street
	Discharge Name:	City of Rio Vista
	Discharge City:	Rio Vista

Database(s)

EDR ID Number **EPA ID Number** 

#### FORMER CITY OF RIO VISTA LANDFILL (Continued)

Discharge State: Discharge Zip: Status: Status Date: **Operator Name:** Operator Address: Operator City: **Operator State:** Operator Zip:

California 94571 Not reported Not reported Not reported Not reported Not reported Not reported Not reported

#### CERS:

Name:

Address:

Site ID:

CERS ID:

**RIO VISTA SANITARY LANDFILL** 301 AIRPORT ROAD City,State,Zip: RIO VISTA, CA 94571 490291 110013910688 **CERS** Description: US EPA Air Emission Inventory System (EIS)

#### **RIO VISTA LANDFILL** 11 SSW AIRPORT RD 1/4-1/2 **RIO VISTA, CA 0** 0.500 mi. 2638 ft.

**Relative:** SLIC REG 5: Higher Name: Asta Sand Pit\*\* Address: Airport Rd Actual: Rio Vista 18 ft. City: Region: 5 Facility Status: Closed by County Unit: Facility is a Spill or site Hydrocarbon Pollutant: SOL Co. Lead Agency: Date Filed: 05/24/02 Report Date: 11 Date Added: Not reported Date Closed: Not reported WMUDS/SWAT: Edit Date: 19950601 Complexity: Category B - Any facility having a physical, chemical, or biological waste treatment system (except for septic systems with subsurface disposal), or any Class II or III disposal site, or facilities without treatment systems that are complex, such as marinas with petroleum products, solid wastes, and sewage pump out facilities. Primary Waste: SLDWST Nonhazardous Solid Wastes/Influent or Solid Wastes that contain Primary Waste Type: nonhazardous putrescible and non putrescible solid, semisolid, and liquid wastes (E.G., garbage, trash, refuse, paper, demolition and construction wastes, manure, vegetable or animal solid and semisolid waste). Not reported Secondary Waste: Secondary Waste Type: Not reported Base Meridian: MD NPID: Not reported Tonnage: 15 Regional Board ID: Not reported

#### CPS-SLIC S101612298 WMUDS/SWAT N/A WDS

Database(s)

EDR ID Number EPA ID Number

### **RIO VISTA LANDFILL (Continued)**

RIO VISTA LANDFILL (Contin	ued)		S1016122
Municipal Solid Waste:	True		
Superorder:	True		
Open To Public:	False		
Waste List:	False		
Agency Type:	City		
Agency Name:	RIO VISTA, O	CITY OF	
Agency Department:	Not reported		
Agency Address:	PO BOX 745		
Agency City,St,Zip:	RIO VISTA	CA 94571	
Agency Contact:	LARRY PRO	FITT	
Agency Telephone:	7073746451		
Land Owner Name:	RIO VISTA S	ANITATION SERVICE	
Land Owner Address:	207 MAIN ST		
Land Owner City,St,Zip:	RIO VISTA, (	CA 94571	
Land Owner Contact:	Not reported		
Land Owner Phone:	Not reported		
Region:	5S		
Facility Type:		Site-Class III - Landfills for non hazardous solid wastes.	
Facility Description:	Not reported		
Facility Telephone:	Not reported		
SWAT Facility Name:		ANITARY LANDFILL	
Primary SIC:	4953		
Secondary SIC:	Not reported		
Comments:	Not reported	/h /	
Last Facility Editors:	EDWEDWSV	IVI	
Waste Discharge System: Solid Waste Assessment		True	
Toxic Pits Cleanup Act Pro	0	False	
Resource Conservation Re	-	False	
Department of Defence:	ecovery Act.	False	
Solid Waste Assessment	Lest Program.	RIO VISTA SANITATION SERVICE	
Threat to Water Quality:	restri regiani.	Moderate Threat to Water Quality. A violation could have a ma	ior
finicatio frater adamy.		adverse impact on receiving biota, can cause aesthetic impairr	
		significant human population, or render unusable a potential do	
		or municipal water supply. Awsthetic impairment would include	
		from a waste treatment facility.	
Sub Chapter 15:		True	
Regional Board Project Of	ficer:	JDM	
Number of WMUDS at Fac	cility:	1	
Section Range:	-	04N03E19	
RCRA Facility:		No	
Waste Discharge Requirer	ments:	A	
Self-Monitoring Rept. Freq		Quarterly Submittal	
Waste Discharge System	ID:	5A480304001	
Solid Waste Information ID	D:	48-AA-0004	
WDS:			
Name: R	IO VISTA LAN	DFILL	
Address: A	IRPORT RD		
City: R	IO VISTA		
Facility ID: S	acramento Riv	er 480304001	
Facility Type: S	olid Waste Site	-Class III - Landfills for non hazardous solid wastes.	
		lity with a continuous or seasonal discharge that is	
		charge Requirements.	
	ot reported		
Subregion: 0			
Facility Telephone: 70	073746747		

Database(s)

EDR ID Number EPA ID Number

#### **RIO VISTA LANDFILL (Continued)**

Facility Contact: FELIX AJAYI-DIR PUB WORKS Agency Name: **RIO VISTA CITY OF** PO BOX 745 Agency Address: Agency City, St, Zip: **RIO VISTA 94571** Agency Contact: **BRADLEY BAXTER** Agency Telephone: 7073746451 Agency Type: City SIC Code: 4953 SIC Code 2: Not reported Primary Waste Type: Nonhazardous Solid Wastes/Influent or Solid Wastes that contain nonhazardous putrescible and non putrescible solid, semisolid, and liquid wastes (E.G., garbage, trash, refuse, paper, demolition and construction wastes, manure, vegetable or animal solid and semisolid waste). Primary Waste: SLDWST Waste Type2: Not reported Solid Wastes Waste2: Primary Waste Type: Nonhazardous Solid Wastes/Influent or Solid Wastes that contain nonhazardous putrescible and non putrescible solid, semisolid, and liquid wastes (E.G., garbage, trash, refuse, paper, demolition and construction wastes, manure, vegetable or animal solid and semisolid waste). Secondary Waste: Not reported Secondary Waste Type: Not reported Design Flow: 0 **Baseline Flow:** 0 Reclamation: No reclamation requirements associated with this facility. POTW: The POTW Does not have an approved pretreatment program. Some POTWs may have local pretreatment programs that have not been approved by the regional board and/or EPA. Treat To Water: Moderate Threat to Water Quality. A violation could have a major adverse impact on receiving biota, can cause aesthetic impairment to a significant human population, or render unusable a potential domestic or municipal water supply. Awsthetic impairment would include nuisance from a waste treatment facility. Complexity: Category B - Any facility having a physical, chemical, or biological waste treatment system (except for septic systems with subsurface disposal), or any Class II or III disposal site, or facilities without treatment systems that are complex, such as marinas with petroleum products, solid wastes, and sewage pump out facilities.

12 SSW 1/2-1 0.989 mi. 5220 ft.	D.C.I. & B.S.I. 101 BLACKWELDER DRIVE RIO VISTA, CA 92570		EMI Notify 65	S100178961 N/A
Relative: Higher Actual: 11 ft.	EMI: Name: Address: City,State,Zip: Year: County Code: Air Basin: Facility ID: Air District Name: SIC Code: Air District Name:	D.C.I. & B.S.I. 101 BLACKWELDER DRIVE RIO VISTA, CA 92570 1995 48 SV 5159 YS 3531 YOLO/SOLANO AQMD		

Map ID Direction Distance Elevation Site

Database(s)

EDR ID Number EPA ID Number

D.C.I. & B.S.I. (Continued)	
-----------------------------	--

I. & B.S.I. (Continued)	
Community Health Air Pollution Info System: Consolidated Emission Reporting Rule: Total Organic Hydrocarbon Gases Tons/Yr: Reactive Organic Gases Tons/Yr: Carbon Monoxide Emissions Tons/Yr: NOX - Oxides of Nitrogen Tons/Yr: SOX - Oxides of Sulphur Tons/Yr: Particulate Matter Tons/Yr: Part. Matter 10 Micrometers and Smllr Tons/Y	Not reported Not reported 4 4 0 0 0 0 0 r:0
Name: Address: City,State,Zip: Year: County Code: Air Basin: Facility ID: Air District Name: SIC Code: Air District Name: Community Health Air Pollution Info System: Consolidated Emission Reporting Rule: Total Organic Hydrocarbon Gases Tons/Yr: Reactive Organic Gases Tons/Yr: Reactive Organic Gases Tons/Yr: Carbon Monoxide Emissions Tons/Yr: NOX - Oxides of Nitrogen Tons/Yr: SOX - Oxides of Sulphur Tons/Yr: Particulate Matter Tons/Yr:	D.C.I. & B.S.I. 101 BLACKWELDER DRIVE RIO VISTA, CA 92570 1996 48 SV 5159 YS 3531 YOLO/SOLANO AQMD Not reported Not reported 4 4 0 0 0 0 0 1 1 1 1 1 1 1 1 1 1 1 1 1
Name: Address: City,State,Zip: Year: County Code: Air Basin: Facility ID: Air District Name: SIC Code: Air District Name: Community Health Air Pollution Info System: Consolidated Emission Reporting Rule: Total Organic Hydrocarbon Gases Tons/Yr: Reactive Organic Gases Tons/Yr: Reactive Organic Gases Tons/Yr: Carbon Monoxide Emissions Tons/Yr: NOX - Oxides of Nitrogen Tons/Yr: SOX - Oxides of Sulphur Tons/Yr: Particulate Matter Tons/Yr:	D.C.I. & B.S.I. 101 BLACKWELDER DRIVE RIO VISTA, CA 92570 1997 48 SV 5159 YS 3531 YOLO/SOLANO AQMD Not reported Not reported 4 4 0 0 0 0 1 1 1 1 1 1 1 1 1 1 1 1 1
Name: Address: City,State,Zip: Year: County Code: Air Basin: Facility ID:	D.C.I. & B.S.I. 101 BLACKWELDER DRIVE RIO VISTA, CA 92570 1998 48 SV 5159

Database(s)

EDR ID Number EPA ID Number

D.C.I. & B.S.I. (Continued)	
Air District Name:	YS
SIC Code:	3531
Air District Name:	YOLO/SOLANO AQMD
Community Health Air Pollution Info System:	Not reported
Consolidated Emission Reporting Rule:	Not reported
Total Organic Hydrocarbon Gases Tons/Yr:	1
Reactive Organic Gases Tons/Yr:	1
Carbon Monoxide Emissions Tons/Yr:	0
NOX - Oxides of Nitrogen Tons/Yr:	0
SOX - Oxides of Sulphur Tons/Yr:	0
Particulate Matter Tons/Yr:	0
Part. Matter 10 Micrometers and Smllr Tons/Y	′r:0
Name:	D.C.I. & B.S.I.
Address:	101 BLACKWELDER DRIVE
City,State,Zip:	RIO VISTA, CA 92570
Year:	1999
County Code:	48
Air Basin:	SV
Facility ID:	5159
Air District Name:	YS
SIC Code:	3531
Air District Name:	YOLO/SOLANO AQMD
Community Health Air Pollution Info System:	Not reported
Consolidated Emission Reporting Rule:	Not reported
Total Organic Hydrocarbon Gases Tons/Yr:	1
Reactive Organic Gases Tons/Yr: Carbon Monoxide Emissions Tons/Yr:	1
	0
NOX - Oxides of Nitrogen Tons/Yr: SOX - Oxides of Sulphur Tons/Yr:	0
Particulate Matter Tons/Yr:	0
Part. Matter 10 Micrometers and Smllr Tons/Y	•
Name:	D.C.I. & B.S.I.
Address:	101 BLACKWELDER DRIVE
City,State,Zip:	RIO VISTA, CA 92570
Year:	2000
County Code:	48
Air Basin:	SV
Facility ID:	5159
Air District Name:	YS
SIC Code:	3531
Air District Name:	YOLO/SOLANO AQMD
Community Health Air Pollution Info System:	Not reported
Consolidated Emission Reporting Rule:	Not reported
Total Organic Hydrocarbon Gases Tons/Yr:	1
Reactive Organic Gases Tons/Yr:	1
Carbon Monoxide Emissions Tons/Yr:	0
NOX - Oxides of Nitrogen Tons/Yr:	0
SOX - Oxides of Sulphur Tons/Yr: Particulate Matter Tons/Yr:	0
Part. Matter 10 Micrometers and Smllr Tons/Y	-
Name:	D.C.I. & B.S.I.
Address:	101 BLACKWELDER DRIVE
City,State,Zip:	RIO VISTA, CA 92570
Year:	2001
	<b>_</b> ~~ ·

Database(s)

EDR ID Number EPA ID Number

### D.C.I. & B.S.I. (Continued)

County Code:	48
Air Basin:	SV
Facility ID:	5159
Air District Name:	YS
SIC Code:	3531
Air District Name:	YOLO/SOLANO AQMD
Community Health Air Pollution Info System:	Not reported
Consolidated Emission Reporting Rule:	Not reported
Total Organic Hydrocarbon Gases Tons/Yr:	1
Reactive Organic Gases Tons/Yr:	1
Carbon Monoxide Emissions Tons/Yr:	0
NOX - Oxides of Nitrogen Tons/Yr:	0
SOX - Oxides of Sulphur Tons/Yr:	0
Particulate Matter Tons/Yr:	0
Part. Matter 10 Micrometers and Smllr Tons/Y	′r:0

Name: Address: City,State,Zip: Year: County Code: Air Basin: Facility ID: Air District Name: SIC Code: Air District Name: Community Health Air Pollution Info System: Consolidated Emission Reporting Rule: Total Organic Hydrocarbon Gases Tons/Yr: Reactive Organic Gases Tons/Yr: Reactive Organic Gases Tons/Yr: Reactive Organic Gases Tons/Yr: NOX - Oxides of Nitrogen Tons/Yr:	D.C.I. & B.S.I. 101 BLACKWELDER DRIVE RIO VISTA, CA 92570 2002 48 SV 5159 YS 3531 YOLO/SOLANO AQMD Not reported Not reported 1 1 0 0
0	0
SOX - Oxides of Sulphur Tons/Yr:	0
Particulate Matter Tons/Yr:	0
Part. Matter 10 Micrometers and Smllr Tons/Y	r:0

### NOTIFY 65:

Name:	BLACK WELDERS
Address:	101 BLACKWELDER DRIVE
City,State,Zip:	RIO VISTA, CA 92570
Date Reported:	Not reported
Staff Initials:	Not reported
Board File Number:	Not reported
Facility Type:	Not reported
Discharge Date:	Not reported
Issue Date:	Not reported
Incident Description:	Not reported
Global ID:	Not reported
Status:	Not reported

Count: 2 records.

#### ORPHAN SUMMARY

City	EDR ID	Site Name	Site Address	Zip	Database(s)
WALNUT GROVE WALNUT GROVE		FORMER FIVE STAR PETROLEUM, PARCEL FORMER BC STOCKING BULK TERMINAL	14176 & 14178 RIVER RD 14025 RIVER ROAD		Sacramento Co. CS CPS-SLIC

# **GOVERNMENT RECORDS SEARCHED / DATA CURRENCY TRACKING**

To maintain currency of the following federal and state databases, EDR contacts the appropriate governmental agency on a monthly or quarterly basis, as required.

**Number of Days to Update:** Provides confirmation that EDR is reporting records that have been updated within 90 days from the date the government agency made the information available to the public.

#### STANDARD ENVIRONMENTAL RECORDS

#### Lists of Federal NPL (Superfund) sites

NPL: National Priority List

National Priorities List (Superfund). The NPL is a subset of CERCLIS and identifies over 1,200 sites for priority cleanup under the Superfund Program. NPL sites may encompass relatively large areas. As such, EDR provides polygon coverage for over 1,000 NPL site boundaries produced by EPA's Environmental Photographic Interpretation Center (EPIC) and regional EPA offices.

Date of Government Version: 09/19/2023 Date Data Arrived at EDR: 10/03/2023 Date Made Active in Reports: 10/19/2023 Number of Days to Update: 16 Source: EPA Telephone: N/A Last EDR Contact: 11/01/2023 Next Scheduled EDR Contact: 01/08/2024 Data Release Frequency: Quarterly

**NPL Site Boundaries** 

Sources:

EPA's Environmental Photographic Interpretation Center (EPIC) Telephone: 202-564-7333

EPA Region 1 Telephone 617-918-1143

EPA Region 3 Telephone 215-814-5418

EPA Region 4 Telephone 404-562-8033

EPA Region 5 Telephone 312-886-6686

EPA Region 10 Telephone 206-553-8665 EPA Region 6 Telephone: 214-655-6659

EPA Region 7 Telephone: 913-551-7247

EPA Region 8 Telephone: 303-312-6774

EPA Region 9 Telephone: 415-947-4246

#### Proposed NPL: Proposed National Priority List Sites

A site that has been proposed for listing on the National Priorities List through the issuance of a proposed rule in the Federal Register. EPA then accepts public comments on the site, responds to the comments, and places on the NPL those sites that continue to meet the requirements for listing.

Date of Government Version: 09/19/2023 Date Data Arrived at EDR: 10/03/2023 Date Made Active in Reports: 10/19/2023 Number of Days to Update: 16 Source: EPA Telephone: N/A Last EDR Contact: 11/01/2023 Next Scheduled EDR Contact: 01/08/2024 Data Release Frequency: Quarterly

NPL LIENS: Federal Superfund Liens

Federal Superfund Liens. Under the authority granted the USEPA by CERCLA of 1980, the USEPA has the authority to file liens against real property in order to recover remedial action expenditures or when the property owner received notification of potential liability. USEPA compiles a listing of filed notices of Superfund Liens.

Date of Government Version: 10/15/1991 Date Data Arrived at EDR: 02/02/1994 Date Made Active in Reports: 03/30/1994 Number of Days to Update: 56 Source: EPA Telephone: 202-564-4267 Last EDR Contact: 08/15/2011 Next Scheduled EDR Contact: 11/28/2011 Data Release Frequency: No Update Planned

### Lists of Federal Delisted NPL sites

Delisted NPL: National Priority List Deletions

The National Oil and Hazardous Substances Pollution Contingency Plan (NCP) establishes the criteria that the EPA uses to delete sites from the NPL. In accordance with 40 CFR 300.425.(e), sites may be deleted from the NPL where no further response is appropriate.

Date of Government Version: 09/19/2023 Date Data Arrived at EDR: 10/03/2023 Date Made Active in Reports: 10/19/2023 Number of Days to Update: 16 Source: EPA Telephone: N/A Last EDR Contact: 11/01/2023 Next Scheduled EDR Contact: 01/08/2024 Data Release Frequency: Quarterly

#### Lists of Federal sites subject to CERCLA removals and CERCLA orders

FEDERAL FACILITY: Federal Facility Site Information listing

A listing of National Priority List (NPL) and Base Realignment and Closure (BRAC) sites found in the Comprehensive Environmental Response, Compensation and Liability Information System (CERCLIS) Database where EPA Federal Facilities Restoration and Reuse Office is involved in cleanup activities.

Date of Government Version: 06/23/2023	Source: Environmental Protection Agency
Date Data Arrived at EDR: 06/23/2023	Telephone: 703-603-8704
Date Made Active in Reports: 09/20/2023	Last EDR Contact: 09/26/2023
Number of Days to Update: 89	Next Scheduled EDR Contact: 01/08/2024
	Data Release Frequency: Varies

#### SEMS: Superfund Enterprise Management System

SEMS (Superfund Enterprise Management System) tracks hazardous waste sites, potentially hazardous waste sites, and remedial activities performed in support of EPA's Superfund Program across the United States. The list was formerly know as CERCLIS, renamed to SEMS by the EPA in 2015. The list contains data on potentially hazardous waste sites that have been reported to the USEPA by states, municipalities, private companies and private persons, pursuant to Section 103 of the Comprehensive Environmental Response, Compensation, and Liability Act (CERCLA). This dataset also contains sites which are either proposed to or on the National Priorities List (NPL) and the sites which are in the screening and assessment phase for possible inclusion on the NPL.

Date of Government Version: 09/19/2023 Date Data Arrived at EDR: 10/03/2023 Date Made Active in Reports: 10/19/2023 Number of Days to Update: 16 Source: EPA Telephone: 800-424-9346 Last EDR Contact: 11/02/2023 Next Scheduled EDR Contact: 01/22/2024 Data Release Frequency: Quarterly

#### Lists of Federal CERCLA sites with NFRAP

SEMS-ARCHIVE: Superfund Enterprise Management System Archive

# **GOVERNMENT RECORDS SEARCHED / DATA CURRENCY TRACKING**

SEMS-ARCHIVE (Superfund Enterprise Management System Archive) tracks sites that have no further interest under the Federal Superfund Program based on available information. The list was formerly known as the CERCLIS-NFRAP, renamed to SEMS ARCHIVE by the EPA in 2015. EPA may perform a minimal level of assessment work at a site while it is archived if site conditions change and/or new information becomes available. Archived sites have been removed and archived from the inventory of SEMS sites. Archived status indicates that, to the best of EPA's knowledge, assessment at a site has been completed and that EPA has determined no further steps will be taken to list the site on the National Priorities List (NPL), unless information indicates this decision was not appropriate or other considerations require a recommendation for listing at a later time. The decision does not necessarily mean that there is no hazard associated with a given site; it only means that. based upon available information, the location is not judged to be potential NPL site.

Date of Government Version: 09/19/2023 Date Data Arrived at EDR: 10/03/2023 Date Made Active in Reports: 10/19/2023 Number of Days to Update: 16 Source: EPA Telephone: 800-424-9346 Last EDR Contact: 11/02/2023 Next Scheduled EDR Contact: 01/22/2024 Data Release Frequency: Quarterly

#### Lists of Federal RCRA facilities undergoing Corrective Action

#### CORRACTS: Corrective Action Report

CORRACTS identifies hazardous waste handlers with RCRA corrective action activity.

Date of Government Version: 07/24/2023	Source: EPA
Date Data Arrived at EDR: 07/31/2023	Telephone: 800-424-9346
Date Made Active in Reports: 08/14/2023	Last EDR Contact: 09/20/2023
Number of Days to Update: 14	Next Scheduled EDR Contact: 01/01/2024
	Data Release Frequency: Quarterly

#### Lists of Federal RCRA TSD facilities

RCRA-TSDF: RCRA - Treatment, Storage and Disposal

RCRAInfo is EPA's comprehensive information system, providing access to data supporting the Resource Conservation and Recovery Act (RCRA) of 1976 and the Hazardous and Solid Waste Amendments (HSWA) of 1984. The database includes selective information on sites which generate, transport, store, treat and/or dispose of hazardous waste as defined by the Resource Conservation and Recovery Act (RCRA). Transporters are individuals or entities that move hazardous waste from the generator offsite to a facility that can recycle, treat, store, or dispose of the waste. TSDFs treat, store, or dispose of the waste.

Date of Government Version: 07/24/2023 Date Data Arrived at EDR: 07/31/2023 Date Made Active in Reports: 08/14/2023 Number of Days to Update: 14 Source: Environmental Protection Agency Telephone: (415) 495-8895 Last EDR Contact: 09/20/2023 Next Scheduled EDR Contact: 01/01/2024 Data Release Frequency: Quarterly

#### Lists of Federal RCRA generators

### RCRA-LQG: RCRA - Large Quantity Generators

RCRAInfo is EPA's comprehensive information system, providing access to data supporting the Resource Conservation and Recovery Act (RCRA) of 1976 and the Hazardous and Solid Waste Amendments (HSWA) of 1984. The database includes selective information on sites which generate, transport, store, treat and/or dispose of hazardous waste as defined by the Resource Conservation and Recovery Act (RCRA). Large quantity generators (LQGs) generate over 1,000 kilograms (kg) of hazardous waste, or over 1 kg of acutely hazardous waste per month.

Date of Government Version: 07/24/2023 Date Data Arrived at EDR: 07/31/2023 Date Made Active in Reports: 08/14/2023 Number of Days to Update: 14 Source: Environmental Protection Agency Telephone: (415) 495-8895 Last EDR Contact: 09/20/2023 Next Scheduled EDR Contact: 01/01/2024 Data Release Frequency: Quarterly

# **GOVERNMENT RECORDS SEARCHED / DATA CURRENCY TRACKING**

#### RCRA-SQG: RCRA - Small Quantity Generators

RCRAInfo is EPA's comprehensive information system, providing access to data supporting the Resource Conservation and Recovery Act (RCRA) of 1976 and the Hazardous and Solid Waste Amendments (HSWA) of 1984. The database includes selective information on sites which generate, transport, store, treat and/or dispose of hazardous waste as defined by the Resource Conservation and Recovery Act (RCRA). Small quantity generators (SQGs) generate between 100 kg and 1,000 kg of hazardous waste per month.

Date of Government Version: 07/24/2023 Date Data Arrived at EDR: 07/31/2023 Date Made Active in Reports: 08/14/2023 Number of Days to Update: 14 Source: Environmental Protection Agency Telephone: (415) 495-8895 Last EDR Contact: 09/20/2023 Next Scheduled EDR Contact: 01/01/2024 Data Release Frequency: Quarterly

RCRA-VSQG: RCRA - Very Small Quantity Generators (Formerly Conditionally Exempt Small Quantity Generators) RCRAInfo is EPA's comprehensive information system, providing access to data supporting the Resource Conservation and Recovery Act (RCRA) of 1976 and the Hazardous and Solid Waste Amendments (HSWA) of 1984. The database includes selective information on sites which generate, transport, store, treat and/or dispose of hazardous waste as defined by the Resource Conservation and Recovery Act (RCRA). Very small quantity generators (VSQGs) generate less than 100 kg of hazardous waste, or less than 1 kg of acutely hazardous waste per month.

Date of Government Version: 07/24/2023 Date Data Arrived at EDR: 07/31/2023 Date Made Active in Reports: 08/14/2023 Number of Days to Update: 14 Source: Environmental Protection Agency Telephone: (415) 495-8895 Last EDR Contact: 09/20/2023 Next Scheduled EDR Contact: 01/01/2024 Data Release Frequency: Quarterly

#### Federal institutional controls / engineering controls registries

#### LUCIS: Land Use Control Information System

LUCIS contains records of land use control information pertaining to the former Navy Base Realignment and Closure properties.

Date of Government Version: 08/03/2023Source:Date Data Arrived at EDR: 08/07/2023TelephorDate Made Active in Reports: 10/10/2023Last EDFNumber of Days to Update: 64Next Sch

Source: Department of the Navy Telephone: 843-820-7326 Last EDR Contact: 11/02/2023 Next Scheduled EDR Contact: 02/19/2024 Data Release Frequency: Varies

#### US ENG CONTROLS: Engineering Controls Sites List

A listing of sites with engineering controls in place. Engineering controls include various forms of caps, building foundations, liners, and treatment methods to create pathway elimination for regulated substances to enter environmental media or effect human health.

Date of Government Version: 08/21/2023	Source: Environmental Protection Agency
Date Data Arrived at EDR: 08/21/2023	Telephone: 703-603-0695
Date Made Active in Reports: 11/07/2023	Last EDR Contact: 11/17/2023
Number of Days to Update: 78	Next Scheduled EDR Contact: 03/04/2024
	Data Release Frequency: Varies

#### US INST CONTROLS: Institutional Controls Sites List

A listing of sites with institutional controls in place. Institutional controls include administrative measures, such as groundwater use restrictions, construction restrictions, property use restrictions, and post remediation care requirements intended to prevent exposure to contaminants remaining on site. Deed restrictions are generally required as part of the institutional controls.

Date of Government Version: 08/21/2023 Date Data Arrived at EDR: 08/21/2023 Date Made Active in Reports: 11/07/2023 Number of Days to Update: 78 Source: Environmental Protection Agency Telephone: 703-603-0695 Last EDR Contact: 11/17/2023 Next Scheduled EDR Contact: 03/04/2024 Data Release Frequency: Varies

#### Federal ERNS list

ERNS: Emergency Response Notification System

Emergency Response Notification System. ERNS records and stores information on reported releases of oil and hazardous substances.

Date of Government Version: 06/12/2023 Date Data Arrived at EDR: 06/20/2023 Date Made Active in Reports: 08/14/2023 Number of Days to Update: 55 Source: National Response Center, United States Coast Guard Telephone: 202-267-2180 Last EDR Contact: 09/20/2023 Next Scheduled EDR Contact: 01/01/2024 Data Release Frequency: Quarterly

#### Lists of state- and tribal (Superfund) equivalent sites

### **RESPONSE: State Response Sites**

Identifies confirmed release sites where DTSC is involved in remediation, either in a lead or oversight capacity. These confirmed release sites are generally high-priority and high potential risk.

Date of Government Version: 07/24/2023	Source: Department of Toxic Substances Control
Date Data Arrived at EDR: 07/25/2023	Telephone: 916-323-3400
Date Made Active in Reports: 10/11/2023	Last EDR Contact: 10/24/2023
Number of Days to Update: 78	Next Scheduled EDR Contact: 02/05/2024
	Data Release Frequency: Quarterly

#### Lists of state- and tribal hazardous waste facilities

#### ENVIROSTOR: EnviroStor Database

The Department of Toxic Substances Control's (DTSC's) Site Mitigation and Brownfields Reuse Program's (SMBRP's) EnviroStor database identifes sites that have known contamination or sites for which there may be reasons to investigate further. The database includes the following site types: Federal Superfund sites (National Priorities List (NPL)); State Response, including Military Facilities and State Superfund; Voluntary Cleanup; and School sites. EnviroStor provides similar information to the information that was available in CalSites, and provides additional site information, including, but not limited to, identification of formerly-contaminated properties that have been released for reuse, properties where environmental deed restrictions have been recorded to prevent inappropriate land uses, and risk characterization information that is used to assess potential impacts to public health and the environment at contaminated sites.

Date of Government Version: 07/24/2023 Date Data Arrived at EDR: 07/25/2023 Date Made Active in Reports: 10/11/2023 Number of Days to Update: 78 Source: Department of Toxic Substances Control Telephone: 916-323-3400 Last EDR Contact: 10/24/2023 Next Scheduled EDR Contact: 02/05/2024 Data Release Frequency: Quarterly

#### Lists of state and tribal landfills and solid waste disposal facilities

#### SWF/LF (SWIS): Solid Waste Information System

Active, Closed and Inactive Landfills. SWF/LF records typically contain an inventory of solid waste disposal facilities or landfills. These may be active or i nactive facilities or open dumps that failed to meet RCRA Section 4004 criteria for solid waste landfills or disposal sites.

Date of Government Version: 08/07/2023 Date Data Arrived at EDR: 08/08/2023 Date Made Active in Reports: 10/26/2023 Number of Days to Update: 79 Source: Department of Resources Recycling and Recovery Telephone: 916-341-6320 Last EDR Contact: 11/07/2023 Next Scheduled EDR Contact: 02/19/2024 Data Release Frequency: Quarterly

Lists of state and tribal leaking storage tanks

Date of Government Version: 09/09/2003	Source: California Regional Water Quality Control Board Lahontan Region (6)
Date Data Arrived at EDR: 09/10/2003 Date Made Active in Reports: 10/07/2003	Telephone: 530-542-5572 Last EDR Contact: 09/12/2011
Number of Days to Update: 27	Next Scheduled EDR Contact: 12/26/2011
	Data Release Frequency: No Update Planned
UST REG 9: Leaking Underground Storage Tanl Orange, Riverside, San Diego counties. For Control Board's LUST database.	k Report more current information, please refer to the State Water Resources
Date of Government Version: 03/01/2001 Date Data Arrived at EDR: 04/23/2001 Date Made Active in Reports: 05/21/2001	Source: California Regional Water Quality Control Board San Diego Region (9) Telephone: 858-637-5595 Last EDR Contact: 09/26/2011
Number of Days to Update: 28	Next Scheduled EDR Contact: 01/09/2012 Data Release Frequency: No Update Planned
UST REG 8: Leaking Underground Storage Tan California Regional Water Quality Control Bo to the State Water Resources Control Board	ard Santa Ana Region (8). For more current information, please refer
Date of Government Version: 02/14/2005 Date Data Arrived at EDR: 02/15/2005 Date Made Active in Reports: 03/28/2005	Source: California Regional Water Quality Control Board Santa Ana Region (8) Telephone: 909-782-4496 Last EDR Contact: 08/15/2011
Number of Days to Update: 41	Next Scheduled EDR Contact: 11/28/2011
	Data Release Frequency: No Update Planned
UST REG 7: Leaking Underground Storage Tan Leaking Underground Storage Tank location	k Case Listing s. Imperial, Riverside, San Diego, Santa Barbara counties.
Date of Government Version: 02/26/2004 Date Data Arrived at EDR: 02/26/2004 Date Made Active in Reports: 03/24/2004 Number of Days to Update: 27	Source: California Regional Water Quality Control Board Colorado River Basin Region Telephone: 760-776-8943 Last EDR Contact: 08/01/2011 Next Scheduled EDR Contact: 11/14/2011
	Data Release Frequency: No Update Planned
Dorado, Fresno, Glenn, Kern, Kings, Lake, L	k Database s. Alameda, Alpine, Amador, Butte, Colusa, Contra Costa, Calveras, El assen, Madera, Mariposa, Merced, Modoc, Napa, Nevada, Placer, Plumas, Stanislaus, Sutter, Tehama, Tulare, Tuolumne, Yolo, Yuba counties.
Date of Government Version: 07/01/2008	Source: California Regional Water Quality Control Board Central Valley Region (5)
Date Data Arrived at EDR: 07/22/2008 Date Made Active in Reports: 07/31/2008 Number of Days to Update: 9	Telephone: 916-464-4834 Last EDR Contact: 07/01/2011 Next Scheduled EDR Contact: 10/17/2011
	Data Release Frequency: No Update Planned
UST REG 4: Underground Storage Tank Leak Li Los Angeles, Ventura counties. For more cu Board's LUST database.	ist rrent information, please refer to the State Water Resources Control
Date of Government Version: 09/07/2004 Date Data Arrived at EDR: 09/07/2004 Date Made Active in Reports: 10/12/2004	Source: California Regional Water Quality Control Board Los Angeles Region (4) Telephone: 213-576-6710 Last EDR Contact: 09/06/2011
Number of Days to Update: 35	Next Scheduled EDR Contact: 12/19/2011 Data Release Frequency: No Update Planned

LUST REG 3: Leaking Underground Storage Tank Database Leaking Underground Storage Tank locations. Monterey, San Benito, San Luis Obispo, Santa Barbara, Santa Cruz counties.		
Date of Government Version: 05/19/2003 Date Data Arrived at EDR: 05/19/2003 Date Made Active in Reports: 06/02/2003 Number of Days to Update: 14	Source: California Regional Water Quality Control Board Central Coast Region (3) Telephone: 805-542-4786 Last EDR Contact: 07/18/2011 Next Scheduled EDR Contact: 10/31/2011 Data Release Frequency: No Update Planned	
LUST REG 2: Fuel Leak List Leaking Underground Storage Tank locations Clara, Solano, Sonoma counties.	s. Alameda, Contra Costa, Marin, Napa, San Francisco, San Mateo, Santa	
Date of Government Version: 09/30/2004 Date Data Arrived at EDR: 10/20/2004 Date Made Active in Reports: 11/19/2004 Number of Days to Update: 30	Source: California Regional Water Quality Control Board San Francisco Bay Region (2) Telephone: 510-622-2433 Last EDR Contact: 09/19/2011 Next Scheduled EDR Contact: 01/02/2012 Data Release Frequency: No Update Planned	
	EOTRACKER) Sites included in GeoTracker. GeoTracker is the Water Boards data management ntial to impact, water quality in California, with emphasis on groundwater.	
Date of Government Version: 06/05/2023 Date Data Arrived at EDR: 06/05/2023 Date Made Active in Reports: 08/28/2023 Number of Days to Update: 84	Source: State Water Resources Control Board Telephone: see region list Last EDR Contact: 09/06/2023 Next Scheduled EDR Contact: 12/18/2023 Data Release Frequency: Quarterly	
LUST REG 6V: Leaking Underground Storage Tar Leaking Underground Storage Tank locations	nk Case Listing s. Inyo, Kern, Los Angeles, Mono, San Bernardino counties.	
Date of Government Version: 06/07/2005 Date Data Arrived at EDR: 06/07/2005 Date Made Active in Reports: 06/29/2005 Number of Days to Update: 22	Source: California Regional Water Quality Control Board Victorville Branch Office (6) Telephone: 760-241-7365 Last EDR Contact: 09/12/2011 Next Scheduled EDR Contact: 12/26/2011 Data Release Frequency: No Update Planned	
LUST REG 1: Active Toxic Site Investigation Del Norte, Humboldt, Lake, Mendocino, Modo please refer to the State Water Resources Co	oc, Siskiyou, Sonoma, Trinity counties. For more current information, ontrol Board's LUST database.	
Date of Government Version: 02/01/2001 Date Data Arrived at EDR: 02/28/2001 Date Made Active in Reports: 03/29/2001 Number of Days to Update: 29	Source: California Regional Water Quality Control Board North Coast (1) Telephone: 707-570-3769 Last EDR Contact: 08/01/2011 Next Scheduled EDR Contact: 11/14/2011 Data Release Frequency: No Update Planned	
INDIAN LUST R6: Leaking Underground Storage LUSTs on Indian land in New Mexico and Okl		
Date of Government Version: 04/26/2023 Date Data Arrived at EDR: 05/09/2023 Date Made Active in Reports: 07/14/2023 Number of Days to Update: 66	Source: EPA Region 6 Telephone: 214-665-6597 Last EDR Contact: 10/11/2023 Next Scheduled EDR Contact: 01/29/2024 Data Release Frequency: Varies	
INDIAN LUST R5: Leaking Underground Storage	Fanks on Indian Land	

INDIAN LUST R5: Leaking Underground Storage Tanks on Indian Land Leaking underground storage tanks located on Indian Land in Michigan, Minnesota and Wisconsin.

	Date of Government Version: 04/14/2023 Date Data Arrived at EDR: 05/09/2023 Date Made Active in Reports: 07/14/2023 Number of Days to Update: 66	Source: EPA, Region 5 Telephone: 312-886-7439 Last EDR Contact: 10/11/2023 Next Scheduled EDR Contact: 01/29/2024 Data Release Frequency: Varies
	INDIAN LUST R10: Leaking Underground Storage LUSTs on Indian land in Alaska, Idaho, Orego	
	Date of Government Version: 04/20/2023 Date Data Arrived at EDR: 05/09/2023 Date Made Active in Reports: 07/14/2023 Number of Days to Update: 66	Source: EPA Region 10 Telephone: 206-553-2857 Last EDR Contact: 10/11/2023 Next Scheduled EDR Contact: 01/29/2024 Data Release Frequency: Varies
	INDIAN LUST R8: Leaking Underground Storage T LUSTs on Indian land in Colorado, Montana, N	anks on Indian Land Jorth Dakota, South Dakota, Utah and Wyoming.
	Date of Government Version: 04/19/2023 Date Data Arrived at EDR: 05/09/2023 Date Made Active in Reports: 07/14/2023 Number of Days to Update: 66	Source: EPA Region 8 Telephone: 303-312-6271 Last EDR Contact: 10/11/2023 Next Scheduled EDR Contact: 01/29/2024 Data Release Frequency: Varies
	INDIAN LUST R4: Leaking Underground Storage T LUSTs on Indian land in Florida, Mississippi ar	
	Date of Government Version: 04/20/2023 Date Data Arrived at EDR: 05/09/2023 Date Made Active in Reports: 07/14/2023 Number of Days to Update: 66	Source: EPA Region 4 Telephone: 404-562-8677 Last EDR Contact: 10/11/2023 Next Scheduled EDR Contact: 01/29/2024 Data Release Frequency: Varies
	INDIAN LUST R1: Leaking Underground Storage T A listing of leaking underground storage tank lo	
	Date of Government Version: 04/20/2023 Date Data Arrived at EDR: 05/09/2023 Date Made Active in Reports: 07/14/2023 Number of Days to Update: 66	Source: EPA Region 1 Telephone: 617-918-1313 Last EDR Contact: 10/11/2023 Next Scheduled EDR Contact: 01/29/2024 Data Release Frequency: Varies
INDIAN LUST R7: Leaking Underground Storage Tanks on Indian Land LUSTs on Indian land in Iowa, Kansas, and Nebraska		
	Date of Government Version: 04/25/2023 Date Data Arrived at EDR: 05/09/2023 Date Made Active in Reports: 07/14/2023 Number of Days to Update: 66	Source: EPA Region 7 Telephone: 913-551-7003 Last EDR Contact: 10/11/2023 Next Scheduled EDR Contact: 01/29/2024 Data Release Frequency: Varies
	INDIAN LUST R9: Leaking Underground Storage T LUSTs on Indian land in Arizona, California, N	
	Date of Government Version: 04/19/2023 Date Data Arrived at EDR: 05/09/2023 Date Made Active in Reports: 07/14/2023 Number of Days to Update: 66	Source: Environmental Protection Agency Telephone: 415-972-3372 Last EDR Contact: 10/11/2023 Next Scheduled EDR Contact: 01/29/2024 Data Release Ergurency: Varies

Data Release Frequency: Varies

TC7504317.2s Page GR-8

### CPS-SLIC: Statewide SLIC Cases (GEOTRACKER)

Cleanup Program Sites (CPS; also known as Site Cleanups [SC] and formerly known as Spills, Leaks, Investigations, and Cleanups [SLIC] sites) included in GeoTracker. GeoTracker is the Water Boards data management system for sites that impact, or have the potential to impact, water quality in California, with emphasis on groundwater.

	aci, water quality in california, with emphasis on groundwater.	
Date of Government Version: 06/05/2023 Date Data Arrived at EDR: 06/05/2023 Date Made Active in Reports: 08/28/2023 Number of Days to Update: 84	Source: State Water Resources Control Board Telephone: 866-480-1028 Last EDR Contact: 09/06/2023 Next Scheduled EDR Contact: 12/18/2023 Data Release Frequency: Varies	
SLIC REG 1: Active Toxic Site Investigations The SLIC (Spills, Leaks, Investigations and C from spills, leaks, and similar discharges.	leanup) program is designed to protect and restore water quality	
Date of Government Version: 04/03/2003 Date Data Arrived at EDR: 04/07/2003 Date Made Active in Reports: 04/25/2003 Number of Days to Update: 18	Source: California Regional Water Quality Control Board, North Coast Region (1) Telephone: 707-576-2220 Last EDR Contact: 08/01/2011 Next Scheduled EDR Contact: 11/14/2011 Data Release Frequency: No Update Planned	
SLIC REG 2: Spills, Leaks, Investigation & Cleanu The SLIC (Spills, Leaks, Investigations and C from spills, leaks, and similar discharges.	p Cost Recovery Listing leanup) program is designed to protect and restore water quality	
Date of Government Version: 09/30/2004 Date Data Arrived at EDR: 10/20/2004 Date Made Active in Reports: 11/19/2004 Number of Days to Update: 30	Source: Regional Water Quality Control Board San Francisco Bay Region (2) Telephone: 510-286-0457 Last EDR Contact: 09/19/2011 Next Scheduled EDR Contact: 01/02/2012 Data Release Frequency: No Update Planned	
SLIC REG 3: Spills, Leaks, Investigation & Cleanup Cost Recovery Listing The SLIC (Spills, Leaks, Investigations and Cleanup) program is designed to protect and restore water quality from spills, leaks, and similar discharges.		
Date of Government Version: 05/18/2006 Date Data Arrived at EDR: 05/18/2006 Date Made Active in Reports: 06/15/2006 Number of Days to Update: 28	Source: California Regional Water Quality Control Board Central Coast Region (3) Telephone: 805-549-3147 Last EDR Contact: 07/18/2011 Next Scheduled EDR Contact: 10/31/2011 Data Release Frequency: No Update Planned	
SLIC REG 4: Spills, Leaks, Investigation & Cleanu The SLIC (Spills, Leaks, Investigations and C from spills, leaks, and similar discharges.	p Cost Recovery Listing leanup) program is designed to protect and restore water quality	
Date of Government Version: 11/17/2004 Date Data Arrived at EDR: 11/18/2004 Date Made Active in Reports: 01/04/2005 Number of Days to Update: 47	Source: Region Water Quality Control Board Los Angeles Region (4) Telephone: 213-576-6600 Last EDR Contact: 07/01/2011 Next Scheduled EDR Contact: 10/17/2011 Data Release Frequency: No Update Planned	
SLIC REG 5: Spills, Leaks, Investigation & Cleanu The SLIC (Spills, Leaks, Investigations and C from spills, leaks, and similar discharges.	p Cost Recovery Listing leanup) program is designed to protect and restore water quality	
Date of Government Version: 04/01/2005 Date Data Arrived at EDR: 04/05/2005 Date Made Active in Reports: 04/21/2005 Number of Days to Update: 16	Source: Regional Water Quality Control Board Central Valley Region (5) Telephone: 916-464-3291 Last EDR Contact: 09/12/2011 Next Scheduled EDR Contact: 12/26/2011 Data Release Frequency: No Update Planned	

SLIC REG 6V: Spills, Leaks, Investigation & Cleanup Cost Recovery Listing The SLIC (Spills, Leaks, Investigations and Cleanup) program is designed to protect and restore water quality from spills, leaks, and similar discharges.		
Date of Government Version: 05/24/2005 Date Data Arrived at EDR: 05/25/2005 Date Made Active in Reports: 06/16/2005 Number of Days to Update: 22	Source: Regional Water Quality Control Board, Victorville Branch Telephone: 619-241-6583 Last EDR Contact: 08/15/2011 Next Scheduled EDR Contact: 11/28/2011 Data Release Frequency: No Update Planned	
SLIC REG 6L: SLIC Sites The SLIC (Spills, Leaks, Investigations and C from spills, leaks, and similar discharges.	Cleanup) program is designed to protect and restore water quality	
Date of Government Version: 09/07/2004 Date Data Arrived at EDR: 09/07/2004 Date Made Active in Reports: 10/12/2004 Number of Days to Update: 35	Source: California Regional Water Quality Control Board, Lahontan Region Telephone: 530-542-5574 Last EDR Contact: 08/15/2011 Next Scheduled EDR Contact: 11/28/2011 Data Release Frequency: No Update Planned	
SLIC REG 7: SLIC List The SLIC (Spills, Leaks, Investigations and C from spills, leaks, and similar discharges.	Cleanup) program is designed to protect and restore water quality	
Date of Government Version: 11/24/2004 Date Data Arrived at EDR: 11/29/2004 Date Made Active in Reports: 01/04/2005 Number of Days to Update: 36	Source: California Regional Quality Control Board, Colorado River Basin Region Telephone: 760-346-7491 Last EDR Contact: 08/01/2011 Next Scheduled EDR Contact: 11/14/2011 Data Release Frequency: No Update Planned	
SLIC REG 8: Spills, Leaks, Investigation & Cleanup Cost Recovery Listing The SLIC (Spills, Leaks, Investigations and Cleanup) program is designed to protect and restore water quality from spills, leaks, and similar discharges.		
Date of Government Version: 04/03/2008 Date Data Arrived at EDR: 04/03/2008 Date Made Active in Reports: 04/14/2008 Number of Days to Update: 11	Source: California Region Water Quality Control Board Santa Ana Region (8) Telephone: 951-782-3298 Last EDR Contact: 09/12/2011 Next Scheduled EDR Contact: 12/26/2011 Data Release Frequency: No Update Planned	
SLIC REG 9: Spills, Leaks, Investigation & Cleanu The SLIC (Spills, Leaks, Investigations and C from spills, leaks, and similar discharges.	up Cost Recovery Listing Cleanup) program is designed to protect and restore water quality	
Date of Government Version: 09/10/2007 Date Data Arrived at EDR: 09/11/2007 Date Made Active in Reports: 09/28/2007 Number of Days to Update: 17	Source: California Regional Water Quality Control Board San Diego Region (9) Telephone: 858-467-2980 Last EDR Contact: 08/08/2011 Next Scheduled EDR Contact: 11/21/2011 Data Release Frequency: No Update Planned	
Lists of state and tribal registered storage tank	35	
FEMA UST: Underground Storage Tank Listing A listing of all FEMA owned underground sto	rage tanks.	

Date of Government Version: 03/08/2023 Date Data Arrived at EDR: 03/09/2023 Date Made Active in Reports: 05/30/2023 Number of Days to Update: 82	Source: FEMA Telephone: 202-646-5797 Last EDR Contact: 10/10/2023 Next Scheduled EDR Contact: 01/15/2024 Data Release Frequency: Varies
	Bala Roloaco Froquerioj: Valleo

UST	: Active UST Facilities Active UST facilities gathered from the local re	gulatory agencies	
	Date of Government Version: 06/05/2023 Date Data Arrived at EDR: 06/05/2023 Date Made Active in Reports: 08/28/2023 Number of Days to Update: 84	Source: SWRCB Telephone: 916-341-5851 Last EDR Contact: 09/06/2023 Next Scheduled EDR Contact: 12/18/2023 Data Release Frequency: Semi-Annually	
UST	UST CLOSURE: Proposed Closure of Underground Storage Tank (UST) Cases UST cases that are being considered for closure by either the State Water Resources Control Board or the Executive Director have been posted for a 60-day public comment period. UST Case Closures being proposed for consideration by the State Water Resources Control Board. These are primarily UST cases that meet closure criteria under the decisional framework in State Water Board Resolution No. 92-49 and other Board orders. UST Case Closures proposed for consideration by the Executive Director pursuant to State Water Board Resolution No. 2012-0061. These are cases that meet the criteria of the Low-Threat UST Case Closure Policy. UST Case Closure Review Denials and Approver Orders.		
	Date of Government Version: 05/31/2023 Date Data Arrived at EDR: 06/02/2023 Date Made Active in Reports: 08/23/2023 Number of Days to Update: 82	Source: State Water Resources Control Board Telephone: 916-327-7844 Last EDR Contact: 09/06/2023 Next Scheduled EDR Contact: 12/18/2023 Data Release Frequency: Varies	
MILI	TARY UST SITES: Military UST Sites (GEOTR Military ust sites	ACKER)	
	Date of Government Version: 06/05/2023 Date Data Arrived at EDR: 06/05/2023 Date Made Active in Reports: 08/28/2023 Number of Days to Update: 84	Source: State Water Resources Control Board Telephone: 866-480-1028 Last EDR Contact: 09/06/2023 Next Scheduled EDR Contact: 12/18/2023 Data Release Frequency: Varies	
AST	AST: Aboveground Petroleum Storage Tank Facilities A listing of aboveground storage tank petroleum storage tank locations.		
	Date of Government Version: 07/06/2016 Date Data Arrived at EDR: 07/12/2016 Date Made Active in Reports: 09/19/2016 Number of Days to Update: 69	Source: California Environmental Protection Agency Telephone: 916-327-5092 Last EDR Contact: 09/07/2023 Next Scheduled EDR Contact: 12/25/2023 Data Release Frequency: Varies	
INDIAN UST R8: Underground Storage Tanks on Indian Land The Indian Underground Storage Tank (UST) database provides information about underground storage tanks on Indian land in EPA Region 8 (Colorado, Montana, North Dakota, South Dakota, Utah, Wyoming and 27 Tribal Nations).			
	Date of Government Version: 04/20/2023 Date Data Arrived at EDR: 05/09/2023 Date Made Active in Reports: 07/14/2023 Number of Days to Update: 66	Source: EPA Region 8 Telephone: 303-312-6137 Last EDR Contact: 10/11/2023 Next Scheduled EDR Contact: 01/29/2024 Data Release Frequency: Varies	
INDIAN UST R7: Underground Storage Tanks on Indian Land The Indian Underground Storage Tank (UST) database provides information about underground storage tanks on Indian land in EPA Region 7 (Iowa, Kansas, Missouri, Nebraska, and 9 Tribal Nations).		database provides information about underground storage tanks on Indian	
	Date of Government Version: 04/25/2023 Date Data Arrived at EDR: 05/09/2023 Date Made Active in Reports: 07/14/2023 Number of Days to Update: 66	Source: EPA Region 7 Telephone: 913-551-7003 Last EDR Contact: 10/11/2023 Next Scheduled EDR Contact: 01/29/2024 Data Release Frequency: Varies	

Data Release Frequency: Varies

### INDIAN UST R1: Underground Storage Tanks on Indian Land

The Indian Underground Storage Tank (UST) database provides information about underground storage tanks on Indian land in EPA Region 1 (Connecticut, Maine, Massachusetts, New Hampshire, Rhode Island, Vermont and ten Tribal Nations).

Date of Government Version: 04/20/2023	Source: EPA, Region 1
Date Data Arrived at EDR: 05/09/2023	Telephone: 617-918-1313
Date Made Active in Reports: 07/14/2023	Last EDR Contact: 10/11/2023
Number of Days to Update: 66	Next Scheduled EDR Contact: 01/29/2024
	Data Release Frequency: Varies

#### INDIAN UST R9: Underground Storage Tanks on Indian Land

The Indian Underground Storage Tank (UST) database provides information about underground storage tanks on Indian land in EPA Region 9 (Arizona, California, Hawaii, Nevada, the Pacific Islands, and Tribal Nations).

Date of Government Version: 04/19/2023	Source: EPA Region 9
Date Data Arrived at EDR: 05/09/2023	Telephone: 415-972-3368
Date Made Active in Reports: 07/14/2023	Last EDR Contact: 10/11/2023
Number of Days to Update: 66	Next Scheduled EDR Contact: 01/29/2024
	Data Release Frequency: Varies

#### INDIAN UST R6: Underground Storage Tanks on Indian Land

The Indian Underground Storage Tank (UST) database provides information about underground storage tanks on Indian land in EPA Region 6 (Louisiana, Arkansas, Oklahoma, New Mexico, Texas and 65 Tribes).

Date of Government Version: 04/26/2023	Source: EPA Region 6
Date Data Arrived at EDR: 05/09/2023	Telephone: 214-665-7591
Date Made Active in Reports: 07/14/2023	Last EDR Contact: 10/11/2023
Number of Days to Update: 66	Next Scheduled EDR Contact: 01/29/2024
	Data Release Frequency: Varies

#### INDIAN UST R5: Underground Storage Tanks on Indian Land

The Indian Underground Storage Tank (UST) database provides information about underground storage tanks on Indian land in EPA Region 5 (Michigan, Minnesota and Wisconsin and Tribal Nations).

Date of Government Version: 04/14/2023 Date Data Arrived at EDR: 05/09/2023 Date Made Active in Reports: 07/14/2023 Number of Days to Update: 66 Source: EPA Region 5 Telephone: 312-886-6136 Last EDR Contact: 10/11/2023 Next Scheduled EDR Contact: 01/29/2024 Data Release Frequency: Varies

### INDIAN UST R10: Underground Storage Tanks on Indian Land

The Indian Underground Storage Tank (UST) database provides information about underground storage tanks on Indian land in EPA Region 10 (Alaska, Idaho, Oregon, Washington, and Tribal Nations).

Date of Government Version: 04/20/2023	Source: EPA Reg
Date Data Arrived at EDR: 05/09/2023	Telephone: 206-5
Date Made Active in Reports: 07/14/2023	Last EDR Contact
Number of Days to Update: 66	Next Scheduled E

Source: EPA Region 10 Telephone: 206-553-2857 Last EDR Contact: 10/11/2023 Next Scheduled EDR Contact: 01/29/2024 Data Release Frequency: Varies

#### INDIAN UST R4: Underground Storage Tanks on Indian Land

The Indian Underground Storage Tank (UST) database provides information about underground storage tanks on Indian land in EPA Region 4 (Alabama, Florida, Georgia, Kentucky, Mississippi, North Carolina, South Carolina, Tennessee and Tribal Nations)

Date of Government Version: 04/20/2023	Source: EPA Region 4
Date Data Arrived at EDR: 05/09/2023	Telephone: 404-562-9424
Date Made Active in Reports: 07/14/2023	Last EDR Contact: 10/11/2023
Number of Days to Update: 66	Next Scheduled EDR Contact: 01/29/2024
	Data Release Frequency: Varies

### Lists of state and tribal voluntary cleanup sites

INDIAN VCP R7: Voluntary Cleanup Priority Lisitng A listing of voluntary cleanup priority sites located on Indian Land located in Region 7.

Date of Government Version: 03/20/2008	Source: EPA, Region 7
Date Data Arrived at EDR: 04/22/2008	Telephone: 913-551-7365
Date Made Active in Reports: 05/19/2008	Last EDR Contact: 07/08/2021
Number of Days to Update: 27	Next Scheduled EDR Contact: 07/20/2009
	Data Release Frequency: Varies

INDIAN VCP R1: Voluntary Cleanup Priority Listing

A listing of voluntary cleanup priority sites located on Indian Land located in Region 1.

Date of Government Version: 07/27/2015	Source: EPA, Region 1
Date Data Arrived at EDR: 09/29/2015	Telephone: 617-918-1102
Date Made Active in Reports: 02/18/2016	Last EDR Contact: 09/12/2023
Number of Days to Update: 142	Next Scheduled EDR Contact: 01/01/2024
	Data Release Frequency: Varies

VCP: Voluntary Cleanup Program Properties

Contains low threat level properties with either confirmed or unconfirmed releases and the project proponents have request that DTSC oversee investigation and/or cleanup activities and have agreed to provide coverage for DTSC's costs.

Date of Government Version: 07/24/2023 Date Data Arrived at EDR: 07/25/2023 Date Made Active in Reports: 10/11/2023 Number of Days to Update: 78 Source: Department of Toxic Substances Control Telephone: 916-323-3400 Last EDR Contact: 10/24/2023 Next Scheduled EDR Contact: 02/05/2024 Data Release Frequency: Quarterly

#### Lists of state and tribal brownfield sites

BROWNFIELDS: Considered Brownfieds Sites Listing

A listing of sites the SWRCB considers to be Brownfields since these are sites have come to them through the MOA Process.

Date of Government Version: 06/14/2023 Date Data Arrived at EDR: 06/14/2023 Date Made Active in Reports: 09/06/2023 Number of Days to Update: 84 Source: State Water Resources Control Board Telephone: 916-323-7905 Last EDR Contact: 09/20/2023 Next Scheduled EDR Contact: 01/01/2024 Data Release Frequency: Quarterly

## ADDITIONAL ENVIRONMENTAL RECORDS

#### Local Brownfield lists

US BROWNFIELDS: A Listing of Brownfields Sites

Brownfields are real property, the expansion, redevelopment, or reuse of which may be complicated by the presence or potential presence of a hazardous substance, pollutant, or contaminant. Cleaning up and reinvesting in these properties takes development pressures off of undeveloped, open land, and both improves and protects the environment. Assessment, Cleanup and Redevelopment Exchange System (ACRES) stores information reported by EPA Brownfields grant recipients on brownfields properties assessed or cleaned up with grant funding as well as information on Targeted Brownfields Assessments performed by EPA Regions. A listing of ACRES Brownfield sites is obtained from Cleanups in My Community. Cleanups in My Community provides information on Brownfields properties for which information is reported back to EPA, as well as areas served by Brownfields grant programs.

Date of Government Version: 04/06/2023 Date Data Arrived at EDR: 04/13/2023 Date Made Active in Reports: 04/19/2023 Number of Days to Update: 6 Source: Environmental Protection Agency Telephone: 202-566-2777 Last EDR Contact: 08/30/2023 Next Scheduled EDR Contact: 12/25/2023 Data Release Frequency: Semi-Annually

### Local Lists of Landfill / Solid Waste Disposal Sites

## WMUDS/SWAT: Waste Management Unit Database

Waste Management Unit Database System. WMUDS is used by the State Water Resources Control Board staff and the Regional Water Quality Control Boards for program tracking and inventory of waste management units. WMUDS is composed of the following databases: Facility Information, Scheduled Inspections Information, Waste Management Unit Information, SWAT Program Information, SWAT Report Summary Information, SWAT Report Summary Data, Chapter 15 (formerly Subchapter 15) Information, Chapter 15 Monitoring Parameters, TPCA Program Information, RCRA Program Information, Closure Information, and Interested Parties Information.

Date of Government Version: 04/01/2000 Date Data Arrived at EDR: 04/10/2000 Date Made Active in Reports: 05/10/2000 Number of Days to Update: 30	Source: State Water Resources Control Board Telephone: 916-227-4448 Last EDR Contact: 10/20/2023 Next Scheduled EDR Contact: 02/05/2024 Data Release Frequency: No Update Planned
SWRCY: Recycler Database A listing of recycling facilities in California.	
Date of Government Version: 06/02/2023 Date Data Arrived at EDR: 06/02/2023 Date Made Active in Reports: 08/23/2023 Number of Days to Update: 82	Source: Department of Conservation Telephone: 916-323-3836 Last EDR Contact: 09/06/2023 Next Scheduled EDR Contact: 12/18/2023 Data Release Frequency: Quarterly
HAULERS: Registered Waste Tire Haulers Listing A listing of registered waste tire haulers.	
Date of Government Version: 11/16/2022 Date Data Arrived at EDR: 11/22/2022 Date Made Active in Reports: 02/13/2023 Number of Days to Update: 83	Source: Integrated Waste Management Board Telephone: 916-341-6422 Last EDR Contact: 11/13/2023 Next Scheduled EDR Contact: 02/19/2024 Data Release Frequency: Varies
INDIAN ODI: Report on the Status of Open Dumps Location of open dumps on Indian land.	on Indian Lands
Date of Government Version: 12/31/1998 Date Data Arrived at EDR: 12/03/2007 Date Made Active in Reports: 01/24/2008 Number of Days to Update: 52	Source: Environmental Protection Agency Telephone: 703-308-8245 Last EDR Contact: 10/23/2023 Next Scheduled EDR Contact: 02/05/2024 Data Release Frequency: Varies
DEBRIS REGION 9: Torres Martinez Reservation I A listing of illegal dump sites location on the T County and northern Imperial County, Californ	orres Martinez Indian Reservation located in eastern Riverside
Date of Government Version: 01/12/2009 Date Data Arrived at EDR: 05/07/2009 Date Made Active in Reports: 09/21/2009 Number of Days to Update: 137	Source: EPA, Region 9 Telephone: 415-947-4219 Last EDR Contact: 10/10/2023 Next Scheduled EDR Contact: 01/29/2024 Data Release Frequency: No Update Planned
ODI: Open Dump Inventory An open dump is defined as a disposal facility Subtitle D Criteria.	that does not comply with one or more of the Part 257 or Part 258
Date of Government Version: 06/30/1985 Date Data Arrived at EDR: 08/09/2004 Date Made Active in Reports: 09/17/2004 Number of Days to Update: 39	Source: Environmental Protection Agency Telephone: 800-424-9346 Last EDR Contact: 06/09/2004 Next Scheduled EDR Contact: N/A Data Release Frequency: No Update Planned

#### IHS OPEN DUMPS: Open Dumps on Indian Land

A listing of all open dumps located on Indian Land in the United States.

Date of Government Version: 04/01/2014	Source: Department of Health & Human Serivces, Indian Health Service
Date Data Arrived at EDR: 08/06/2014	Telephone: 301-443-1452
Date Made Active in Reports: 01/29/2015	Last EDR Contact: 10/28/2023
Number of Days to Update: 176	Next Scheduled EDR Contact: 02/05/2024
	Data Release Frequency: Varies

#### Local Lists of Hazardous waste / Contaminated Sites

US HIST CDL: National Clandestine Laboratory Register

A listing of clandestine drug lab locations that have been removed from the DEAs National Clandestine Laboratory Register.

Date of Government Version: 08/21/2023 Date Data Arrived at EDR: 08/21/2023 Date Made Active in Reports: 11/07/2023 Number of Days to Update: 78 Source: Drug Enforcement Administration Telephone: 202-307-1000 Last EDR Contact: 11/17/2023 Next Scheduled EDR Contact: 03/04/2024 Data Release Frequency: No Update Planned

### HIST CAL-SITES: Calsites Database

The Calsites database contains potential or confirmed hazardous substance release properties. In 1996, California EPA reevaluated and significantly reduced the number of sites in the Calsites database. No longer updated by the state agency. It has been replaced by ENVIROSTOR.

Date of Government Version: 08/08/2005 Date Data Arrived at EDR: 08/03/2006 Date Made Active in Reports: 08/24/2006 Number of Days to Update: 21 Source: Department of Toxic Substance Control Telephone: 916-323-3400 Last EDR Contact: 02/23/2009 Next Scheduled EDR Contact: 05/25/2009 Data Release Frequency: No Update Planned

### SCH: School Property Evaluation Program

This category contains proposed and existing school sites that are being evaluated by DTSC for possible hazardous materials contamination. In some cases, these properties may be listed in the CalSites category depending on the level of threat to public health and safety or the environment they pose.

Date of Government Version: 07/24/2023 Date Data Arrived at EDR: 07/25/2023 Date Made Active in Reports: 10/11/2023 Number of Days to Update: 78 Source: Department of Toxic Substances Control Telephone: 916-323-3400 Last EDR Contact: 10/24/2023 Next Scheduled EDR Contact: 02/05/2024 Data Release Frequency: Quarterly

### CDL: Clandestine Drug Labs

A listing of drug lab locations. Listing of a location in this database does not indicate that any illegal drug lab materials were or were not present there, and does not constitute a determination that the location either requires or does not require additional cleanup work.

Date of Government Version: 12/31/2020 Date Data Arrived at EDR: 11/30/2022 Date Made Active in Reports: 02/09/2023 Number of Days to Update: 71 Source: Department of Toxic Substances Control Telephone: 916-255-6504 Last EDR Contact: 10/25/2023 Next Scheduled EDR Contact: 02/12/2024 Data Release Frequency: Varies

#### TOXIC PITS: Toxic Pits Cleanup Act Sites

Toxic PITS Cleanup Act Sites. TOXIC PITS identifies sites suspected of containing hazardous substances where cleanup has not yet been completed.

Date of Government Version: 07/01/1995 Date Data Arrived at EDR: 08/30/1995 Date Made Active in Reports: 09/26/1995 Number of Days to Update: 27 Source: State Water Resources Control Board Telephone: 916-227-4364 Last EDR Contact: 01/26/2009 Next Scheduled EDR Contact: 04/27/2009 Data Release Frequency: No Update Planned

#### CERS HAZ WASTE: California Environmental Reporting System Hazardous Waste

List of sites in the California Environmental Protection Agency (CalEPA) Regulated Site Portal which fall under the Hazardous Chemical Management, Hazardous Waste Onsite Treatment, Household Hazardous Waste Collection, Hazardous Waste Generator, and RCRA LQ HW Generator programs.

Date of Government Version: 07/17/2023	Source: CalEPA
Date Data Arrived at EDR: 07/18/2023	Telephone: 916-323-2514
Date Made Active in Reports: 10/06/2023	Last EDR Contact: 10/17/2023
Number of Days to Update: 80	Next Scheduled EDR Contact: 01/29/2024
	Data Release Frequency: Quarterly

#### US CDL: Clandestine Drug Labs

A listing of clandestine drug lab locations. The U.S. Department of Justice ("the Department") provides this web site as a public service. It contains addresses of some locations where law enforcement agencies reported they found chemicals or other items that indicated the presence of either clandestine drug laboratories or dumpsites. In most cases, the source of the entries is not the Department, and the Department has not verified the entry and does not guarantee its accuracy. Members of the public must verify the accuracy of all entries by, for example, contacting local law enforcement and local health departments.

Date of Government Version: 08/21/2023 Date Data Arrived at EDR: 08/21/2023 Date Made Active in Reports: 11/07/2023 Number of Days to Update: 78 Source: Drug Enforcement Administration Telephone: 202-307-1000 Last EDR Contact: 11/17/2023 Next Scheduled EDR Contact: 03/04/2024 Data Release Frequency: Quarterly

#### Local Lists of Registered Storage Tanks

#### SWEEPS UST: SWEEPS UST Listing

Statewide Environmental Evaluation and Planning System. This underground storage tank listing was updated and maintained by a company contacted by the SWRCB in the early 1990's. The listing is no longer updated or maintained. The local agency is the contact for more information on a site on the SWEEPS list.

Date of Government Version: 06/01/1994	Source: State Water Resources Control Board
Date Data Arrived at EDR: 07/07/2005	Telephone: N/A
Date Made Active in Reports: 08/11/2005	Last EDR Contact: 06/03/2005
Number of Days to Update: 35	Next Scheduled EDR Contact: N/A
	Data Release Frequency: No Update Planned

#### HIST UST: Hazardous Substance Storage Container Database

The Hazardous Substance Storage Container Database is a historical listing of UST sites. Refer to local/county source for current data.

Date of Government Version: 10/15/1990	Source: State Water Resources Control Board
Date Data Arrived at EDR: 01/25/1991	Telephone: 916-341-5851
Date Made Active in Reports: 02/12/1991	Last EDR Contact: 07/26/2001
Number of Days to Update: 18	Next Scheduled EDR Contact: N/A
	Data Release Frequency: No Update Planned

SAN FRANCISCO AST: Aboveground Storage Tank Site Listing Aboveground storage tank sites

Date of Government Version: 08/04/2023	Source: San Francisco County Department of Public Health
Date Data Arrived at EDR: 08/08/2023	Telephone: 415-252-3896
Date Made Active in Reports: 10/25/2023	Last EDR Contact: 10/25/2023
Number of Days to Update: 78	Next Scheduled EDR Contact: 02/12/2024
	Data Release Frequency: Varies

### CERS TANKS: California Environmental Reporting System (CERS) Tanks

List of sites in the California Environmental Protection Agency (CalEPA) Regulated Site Portal which fall under the Aboveground Petroleum Storage and Underground Storage Tank regulatory programs.

Date of Government Version: 07/17/2023 Date Data Arrived at EDR: 07/18/2023 Date Made Active in Reports: 10/06/2023 Number of Days to Update: 80

Source: California Environmental Protection Agency Telephone: 916-323-2514 Last EDR Contact: 10/17/2023 Next Scheduled EDR Contact: 01/29/2024 Data Release Frequency: Quarterly

CA FID UST: Facility Inventory Database

The Facility Inventory Database (FID) contains a historical listing of active and inactive underground storage tank locations from the State Water Resource Control Board. Refer to local/county source for current data.

Date of Government Version: 10/31/1994 Date Data Arrived at EDR: 09/05/1995 Date Made Active in Reports: 09/29/1995 Number of Days to Update: 24

Source: California Environmental Protection Agency Telephone: 916-341-5851 Last EDR Contact: 12/28/1998 Next Scheduled EDR Contact: N/A Data Release Frequency: No Update Planned

### Local Land Records

LIENS: Environmental Liens Listing

A listing of property locations with environmental liens for California where DTSC is a lien holder.

Date of Government Version: 08/22/2023	Source: Department of Toxic Substances Control
Date Data Arrived at EDR: 08/24/2023	Telephone: 916-323-3400
Date Made Active in Reports: 11/07/2023	Last EDR Contact: 11/21/2023
Number of Days to Update: 75	Next Scheduled EDR Contact: 03/11/2024
	Data Release Frequency: Varies

#### LIENS 2: CERCLA Lien Information

A Federal CERCLA ('Superfund') lien can exist by operation of law at any site or property at which EPA has spent Superfund monies. These monies are spent to investigate and address releases and threatened releases of contamination. CERCLIS provides information as to the identity of these sites and properties.

Date of Government Version: 09/19/2023 Date Data Arrived at EDR: 10/03/2023 Date Made Active in Reports: 10/19/2023 Number of Days to Update: 16

Source: Environmental Protection Agency Telephone: 202-564-6023 Last EDR Contact: 11/01/2023 Next Scheduled EDR Contact: 01/08/2024 Data Release Frequency: Semi-Annually

#### DEED: Deed Restriction Listing

Site Mitigation and Brownfields Reuse Program Facility Sites with Deed Restrictions & Hazardous Waste Management Program Facility Sites with Deed / Land Use Restriction. The DTSC Site Mitigation and Brownfields Reuse Program (SMBRP) list includes sites cleaned up under the program's oversight and generally does not include current or former hazardous waste facilities that required a hazardous waste facility permit. The list represents deed restrictions that are active. Some sites have multiple deed restrictions. The DTSC Hazardous Waste Management Program (HWMP) has developed a list of current or former hazardous waste facilities that have a recorded land use restriction at the local county recorder's office. The land use restrictions on this list were required by the DTSC HWMP as a result of the presence of hazardous substances that remain on site after the facility (or part of the facility) has been closed or cleaned up. The types of land use restriction include deed notice, deed restriction, or a land use restriction that binds current and future owners.

Date of Government Version: 08/28/2023 Date Data Arrived at EDR: 08/29/2023 Date Made Active in Reports: 11/13/2023 Number of Days to Update: 76

Source: DTSC and SWRCB Telephone: 916-323-3400 Last EDR Contact: 08/29/2023 Next Scheduled EDR Contact: 12/11/2023 Data Release Frequency: Semi-Annually

**Records of Emergency Release Reports** 

HMIRS: Hazardous Materials Information Reportir	
Hazardous Materials Incident Report System Date of Government Version: 09/18/2023 Date Data Arrived at EDR: 09/20/2023 Date Made Active in Reports: 11/14/2023 Number of Days to Update: 55	<ul> <li>HMIRS contains hazardous material spill incidents reported to DOT.</li> <li>Source: U.S. Department of Transportation</li> <li>Telephone: 202-366-4555</li> <li>Last EDR Contact: 09/20/2023</li> <li>Next Scheduled EDR Contact: 01/01/2024</li> <li>Data Release Frequency: Quarterly</li> </ul>
CHMIRS: California Hazardous Material Incident F California Hazardous Material Incident Report incidents (accidental releases or spills).	Report System rting System. CHMIRS contains information on reported hazardous material
Date of Government Version: 06/01/2023 Date Data Arrived at EDR: 07/18/2023 Date Made Active in Reports: 10/05/2023 Number of Days to Update: 79	Source: Office of Emergency Services Telephone: 916-845-8400 Last EDR Contact: 10/20/2023 Next Scheduled EDR Contact: 01/29/2024 Data Release Frequency: Semi-Annually
,	t) ooTracker. GeoTracker is the Water Boards data management system impact, water quality in California, with emphasis on groundwater.
Date of Government Version: 06/05/2023 Date Data Arrived at EDR: 06/05/2023 Date Made Active in Reports: 08/25/2023 Number of Days to Update: 81	Source: State Water Qualilty Control Board Telephone: 866-480-1028 Last EDR Contact: 09/06/2023 Next Scheduled EDR Contact: 12/18/2023 Data Release Frequency: Quarterly
known as DoD non UST]) included in GeoTra	ER) s; Military Privatized sites; and Military Cleanup sites [formerly acker. GeoTracker is the Water Boards data management system for sites vater quality in California, with emphasis on groundwater.
Date of Government Version: 06/05/2023 Date Data Arrived at EDR: 06/05/2023 Date Made Active in Reports: 08/25/2023 Number of Days to Update: 81	Source: State Water Resources Control Board Telephone: 866-480-1028 Last EDR Contact: 09/06/2023 Next Scheduled EDR Contact: 12/18/2023 Data Release Frequency: Quarterly
	ords available exclusively from FirstSearch databases. Typically, ous substance spills recorded after 1990. Duplicate records that are e records are not included in Spills 90.
Date of Government Version: 06/06/2012 Date Data Arrived at EDR: 01/03/2013 Date Made Active in Reports: 02/22/2013	Source: FirstSearch Telephone: N/A Last EDR Contact: 01/03/2013

Date of Government Version. 00/00/2012	Source. FirstSearch
Date Data Arrived at EDR: 01/03/2013	Telephone: N/A
Date Made Active in Reports: 02/22/2013	Last EDR Contact: 01/03/2013
Number of Days to Update: 50	Next Scheduled EDR Contact: N/A
	Data Release Frequency: No Update Planned

### Other Ascertainable Records

RCRA NonGen / NLR: RCRA - Non Generators / No Longer Regulated

RCRAInfo is EPA's comprehensive information system, providing access to data supporting the Resource Conservation and Recovery Act (RCRA) of 1976 and the Hazardous and Solid Waste Amendments (HSWA) of 1984. The database includes selective information on sites which generate, transport, store, treat and/or dispose of hazardous waste as defined by the Resource Conservation and Recovery Act (RCRA). Non-Generators do not presently generate hazardous waste.

Date of Government Version: 07/24/2023 Date Data Arrived at EDR: 07/31/2023 Date Made Active in Reports: 08/14/2023 Number of Days to Update: 14 Source: Environmental Protection Agency Telephone: (415) 495-8895 Last EDR Contact: 09/20/2023 Next Scheduled EDR Contact: 01/01/2024 Data Release Frequency: Quarterly

FUDS: Formerly Used Defense Sites

The listing includes locations of Formerly Used Defense Sites properties where the US Army Corps of Engineers is actively working or will take necessary cleanup actions.

Date of Government Version: 08/07/2023	Source
Date Data Arrived at EDR: 08/15/2023	Teleph
Date Made Active in Reports: 10/10/2023	Last E
Number of Days to Update: 56	Next S

Source: U.S. Army Corps of Engineers Telephone: 202-528-4285 Last EDR Contact: 11/10/2023 Next Scheduled EDR Contact: 02/26/2024 Data Release Frequency: Varies

### DOD: Department of Defense Sites

This data set consists of federally owned or administered lands, administered by the Department of Defense, that have any area equal to or greater than 640 acres of the United States, Puerto Rico, and the U.S. Virgin Islands.

Date of Government Version: 06/07/2021 Date Data Arrived at EDR: 07/13/2021 Date Made Active in Reports: 03/09/2022 Number of Days to Update: 239 Source: USGS Telephone: 888-275-8747 Last EDR Contact: 10/09/2023 Next Scheduled EDR Contact: 01/22/2024 Data Release Frequency: Varies

#### FEDLAND: Federal and Indian Lands

Federally and Indian administrated lands of the United States. Lands included are administrated by: Army Corps of Engineers, Bureau of Reclamation, National Wild and Scenic River, National Wildlife Refuge, Public Domain Land, Wilderness, Wilderness Study Area, Wildlife Management Area, Bureau of Indian Affairs, Bureau of Land Management, Department of Justice, Forest Service, Fish and Wildlife Service, National Park Service.

Date of Government Version: 04/02/2018 Date Data Arrived at EDR: 04/11/2018 Date Made Active in Reports: 11/06/2019 Number of Days to Update: 574 Source: U.S. Geological Survey Telephone: 888-275-8747 Last EDR Contact: 10/04/2023 Next Scheduled EDR Contact: 01/15/2024 Data Release Frequency: N/A

### SCRD DRYCLEANERS: State Coalition for Remediation of Drycleaners Listing

The State Coalition for Remediation of Drycleaners was established in 1998, with support from the U.S. EPA Office of Superfund Remediation and Technology Innovation. It is comprised of representatives of states with established drycleaner remediation programs. Currently the member states are Alabama, Connecticut, Florida, Illinois, Kansas, Minnesota, Missouri, North Carolina, Oregon, South Carolina, Tennessee, Texas, and Wisconsin.

Date of Government Version: 07/30/2021 Date Data Arrived at EDR: 02/03/2023 Date Made Active in Reports: 02/10/2023 Number of Days to Update: 7 Source: Environmental Protection Agency Telephone: 615-532-8599 Last EDR Contact: 11/08/2023 Next Scheduled EDR Contact: 02/19/2024 Data Release Frequency: Varies

### US FIN ASSUR: Financial Assurance Information

All owners and operators of facilities that treat, store, or dispose of hazardous waste are required to provide proof that they will have sufficient funds to pay for the clean up, closure, and post-closure care of their facilities.

Date of Government Version: 06/19/2023 Date Data Arrived at EDR: 06/20/2023 Date Made Active in Reports: 08/14/2023 Number of Days to Update: 55 Source: Environmental Protection Agency Telephone: 202-566-1917 Last EDR Contact: 09/20/2023 Next Scheduled EDR Contact: 01/01/2024 Data Release Frequency: Quarterly

#### EPA WATCH LIST: EPA WATCH LIST

EPA maintains a "Watch List" to facilitate dialogue between EPA, state and local environmental agencies on enforcement matters relating to facilities with alleged violations identified as either significant or high priority. Being on the Watch List does not mean that the facility has actually violated the law only that an investigation by EPA or a state or local environmental agency has led those organizations to allege that an unproven violation has in fact occurred. Being on the Watch List does not represent a higher level of concern regarding the alleged violations that were detected, but instead indicates cases requiring additional dialogue between EPA, state and local agencies - primarily because of the length of time the alleged violation has gone unaddressed or unresolved.

Date of Government Version: 08/30/2013	Source: Environmental Protection Agency
Date Data Arrived at EDR: 03/21/2014	Telephone: 617-520-3000
Date Made Active in Reports: 06/17/2014	Last EDR Contact: 10/31/2023
Number of Days to Update: 88	Next Scheduled EDR Contact: 02/12/2024
	Data Release Frequency: Quarterly

### 2020 COR ACTION: 2020 Corrective Action Program List

The EPA has set ambitious goals for the RCRA Corrective Action program by creating the 2020 Corrective Action Universe. This RCRA cleanup baseline includes facilities expected to need corrective action. The 2020 universe contains a wide variety of sites. Some properties are heavily contaminated while others were contaminated but have since been cleaned up. Still others have not been fully investigated yet, and may require little or no remediation. Inclusion in the 2020 Universe does not necessarily imply failure on the part of a facility to meet its RCRA obligations.

Date of Government Version: 09/30/2017 Date Data Arrived at EDR: 05/08/2018 Date Made Active in Reports: 07/20/2018 Number of Days to Update: 73

Source: Environmental Protection Agency Telephone: 703-308-4044 Last EDR Contact: 11/03/2023 Next Scheduled EDR Contact: 02/12/2024 Data Release Frequency: Varies

#### TSCA: Toxic Substances Control Act

Toxic Substances Control Act. TSCA identifies manufacturers and importers of chemical substances included on the TSCA Chemical Substance Inventory list. It includes data on the production volume of these substances by plant site.

Date of Government Version: 12/31/2020 Date Data Arrived at EDR: 06/14/2022 Date Made Active in Reports: 03/24/2023 Number of Days to Update: 283

Source: EPA Telephone: 202-260-5521 Last EDR Contact: 09/15/2023 Next Scheduled EDR Contact: 12/25/2023 Data Release Frequency: Every 4 Years

#### TRIS: Toxic Chemical Release Inventory System

Toxic Release Inventory System. TRIS identifies facilities which release toxic chemicals to the air, water and land in reportable quantities under SARA Title III Section 313.

Date of Government Version: 12/31/2021	Source: EPA
Date Data Arrived at EDR: 08/18/2023	Telephone: 202-566-0250
Date Made Active in Reports: 11/07/2023	Last EDR Contact: 11/13/2023
Number of Days to Update: 81	Next Scheduled EDR Contact: 02/26/2024
	Data Release Frequency: Annually

#### SSTS: Section 7 Tracking Systems

Section 7 of the Federal Insecticide, Fungicide and Rodenticide Act, as amended (92 Stat. 829) requires all registered pesticide-producing establishments to submit a report to the Environmental Protection Agency by March 1st each year. Each establishment must report the types and amounts of pesticides, active ingredients and devices being produced, and those having been produced and sold or distributed in the past year.

Date of Government Version: 07/17/2023	Source: EPA
Date Data Arrived at EDR: 07/18/2023	Telephone: 202-564-4203
Date Made Active in Reports: 10/10/2023	Last EDR Contact: 10/20/2023
Number of Days to Update: 84	Next Scheduled EDR Contact: 01/29/2024
	Data Release Frequency: Annually

#### ROD: Records Of Decision

Record of Decision. ROD documents mandate a permanent remedy at an NPL (Superfund) site containing technical and health information to aid in the cleanup.

Date of Government Version: 09/19/2023	Source
Date Data Arrived at EDR: 10/03/2023	Teleph
Date Made Active in Reports: 10/19/2023	Last E
Number of Days to Update: 16	Next S

e FPA hone: 703-416-0223 EDR Contact: 11/01/2023 Scheduled EDR Contact: 12/11/2023 Data Release Frequency: Annually

#### RMP: Risk Management Plans

When Congress passed the Clean Air Act Amendments of 1990, it required EPA to publish regulations and guidance for chemical accident prevention at facilities using extremely hazardous substances. The Risk Management Program Rule (RMP Rule) was written to implement Section 112(r) of these amendments. The rule, which built upon existing industry codes and standards, requires companies of all sizes that use certain flammable and toxic substances to develop a Risk Management Program, which includes a(n): Hazard assessment that details the potential effects of an accidental release, an accident history of the last five years, and an evaluation of worst-case and alternative accidental releases; Prevention program that includes safety precautions and maintenance, monitoring, and employee training measures; and Emergency response program that spells out emergency health care, employee training measures and procedures for informing the public and response agencies (e.g the fire department) should an accident occur.

Date of Government Version: 05/09/2023 Date Data Arrived at EDR: 06/29/2023 Date Made Active in Reports: 09/25/2023 Number of Days to Update: 88

Source: Environmental Protection Agency Telephone: 202-564-8600 Last EDR Contact: 09/26/2023 Next Scheduled EDR Contact: 01/29/2024 Data Release Frequency: Varies

## RAATS: RCRA Administrative Action Tracking System

RCRA Administration Action Tracking System. RAATS contains records based on enforcement actions issued under RCRA pertaining to major violators and includes administrative and civil actions brought by the EPA. For administration actions after September 30, 1995, data entry in the RAATS database was discontinued. EPA will retain a copy of the database for historical records. It was necessary to terminate RAATS because a decrease in agency resources made it impossible to continue to update the information contained in the database.

Date of Government Version: 04/17/1995 Date Data Arrived at EDR: 07/03/1995 Date Made Active in Reports: 08/07/1995 Number of Days to Update: 35

Source: EPA Telephone: 202-564-4104 Last EDR Contact: 06/02/2008 Next Scheduled EDR Contact: 09/01/2008 Data Release Frequency: No Update Planned

PRP: Potentially Responsible Parties

A listing of verified Potentially Responsible Parties

Date of Government Version: 09/19/2023	Source: EPA
Date Data Arrived at EDR: 10/03/2023	Telephone: 202-564-6023
Date Made Active in Reports: 10/19/2023	Last EDR Contact: 11/01/2023
Number of Days to Update: 16	Next Scheduled EDR Contact: 02/12/2024
	Data Release Frequency: Quarterly

### PADS: PCB Activity Database System

PCB Activity Database. PADS Identifies generators, transporters, commercial storers and/or brokers and disposers of PCB's who are required to notify the EPA of such activities.

Date of Government Version: 03/20/2023	Source: EPA
Date Data Arrived at EDR: 04/04/2023	Telephone: 202-566-0500
Date Made Active in Reports: 06/09/2023	Last EDR Contact: 10/06/2023
Number of Days to Update: 66	Next Scheduled EDR Contact: 01/15/2024
Number of Days to Opdate. 66	Data Release Frequency: Annually

#### ICIS: Integrated Compliance Information System

The Integrated Compliance Information System (ICIS) supports the information needs of the national enforcement and compliance program as well as the unique needs of the National Pollutant Discharge Elimination System (NPDES) program.

Date of Government Version: 11/18/2016	Source: Environmental Protection Agency
Date Data Arrived at EDR: 11/23/2016	Telephone: 202-564-2501
Date Made Active in Reports: 02/10/2017	Last EDR Contact: 09/27/2023
Number of Days to Update: 79	Next Scheduled EDR Contact: 01/15/2024
	Data Release Frequency: Quarterly

FTTS: FIFRA/ TSCA Tracking System - FIFRA (Federal Insecticide, Fungicide, & Rodenticide Act)/TSCA (Toxic Substances Control Act) FTTS tracks administrative cases and pesticide enforcement actions and compliance activities related to FIFRA, TSCA and EPCRA (Emergency Planning and Community Right-to-Know Act). To maintain currency, EDR contacts the Agency on a quarterly basis.

Date of Government Version: 04/09/2009	Source: EPA/Office of Prevention, Pesticides and Toxic Substances
Date Data Arrived at EDR: 04/16/2009	Telephone: 202-566-1667
Date Made Active in Reports: 05/11/2009	Last EDR Contact: 08/18/2017
Number of Days to Update: 25	Next Scheduled EDR Contact: 12/04/2017
	Data Release Frequency: No Update Planned

FTTS INSP: FIFRA/ TSCA Tracking System - FIFRA (Federal Insecticide, Fungicide, & Rodenticide Act)/TSCA (Toxic Substances Control Act) A listing of FIFRA/TSCA Tracking System (FTTS) inspections and enforcements.

Date of Government Version: 04/09/2009	Source: EPA
Date Data Arrived at EDR: 04/16/2009	Telephone: 202-566-1667
Date Made Active in Reports: 05/11/2009	Last EDR Contact: 08/18/2017
Number of Days to Update: 25	Next Scheduled EDR Contact: 12/04/2017
	Data Release Frequency: No Update Planned

### MLTS: Material Licensing Tracking System

MLTS is maintained by the Nuclear Regulatory Commission and contains a list of approximately 8,100 sites which possess or use radioactive materials and which are subject to NRC licensing requirements. To maintain currency, EDR contacts the Agency on a quarterly basis.

Date of Government Version: 07/20/2023 Date Data Arrived at EDR: 09/01/2023 Date Made Active in Reports: 09/20/2023 Number of Days to Update: 19 Source: Nuclear Regulatory Commission Telephone: 301-415-0717 Last EDR Contact: 10/10/2023 Next Scheduled EDR Contact: 01/29/2024 Data Release Frequency: Quarterly

COAL ASH DOE: Steam-Electric Plant Operation Data

A listing of power plants that store ash in surface ponds.

Date of Government Version: 12/31/2021	Source: Department of Energy
Date Data Arrived at EDR: 04/14/2023	Telephone: 202-586-8719
Date Made Active in Reports: 07/10/2023	Last EDR Contact: 09/01/2023
Number of Days to Update: 87	Next Scheduled EDR Contact: 12/11/2023
	Data Release Frequency: Varies

COAL ASH EPA: Coal Combustion Residues Surface Impoundments List A listing of coal combustion residues surface impoundments with high hazard potential ratings.

Date of Government Version: 01/12/2017	Source: Environmental Protection Agency
Date Data Arrived at EDR: 03/05/2019	Telephone: N/A
Date Made Active in Reports: 11/11/2019	Last EDR Contact: 08/28/2023
Number of Days to Update: 251	Next Scheduled EDR Contact: 12/11/2023
	Data Release Frequency: Varies

PCB TRANSFORMER: PCB Transformer Registration Database
The database of PCB transformer registrations that includes all PCB registration submittals.

Date of Government Version: 09/13/2019 Date Data Arrived at EDR: 11/06/2019 Date Made Active in Reports: 02/10/2020 Number of Days to Update: 96 Source: Environmental Protection Agency Telephone: 202-566-0517 Last EDR Contact: 11/03/2023 Next Scheduled EDR Contact: 02/12/2024 Data Release Frequency: Varies

**RADINFO: Radiation Information Database** 

The Radiation Information Database (RADINFO) contains information about facilities that are regulated by U.S. Environmental Protection Agency (EPA) regulations for radiation and radioactivity.

Date of Government Version: 07/01/2019 Date Data Arrived at EDR: 07/01/2019 Date Made Active in Reports: 09/23/2019 Number of Days to Update: 84 Source: Environmental Protection Agency Telephone: 202-343-9775 Last EDR Contact: 09/22/2023 Next Scheduled EDR Contact: 01/08/2024 Data Release Frequency: Quarterly

HIST FTTS: FIFRA/TSCA Tracking System Administrative Case Listing

A complete administrative case listing from the FIFRA/TSCA Tracking System (FTTS) for all ten EPA regions. The information was obtained from the National Compliance Database (NCDB). NCDB supports the implementation of FIFRA (Federal Insecticide, Fungicide, and Rodenticide Act) and TSCA (Toxic Substances Control Act). Some EPA regions are now closing out records. Because of that, and the fact that some EPA regions are not providing EPA Headquarters with updated records, it was decided to create a HIST FTTS database. It included records that may not be included in the newer FTTS database updates. This database is no longer updated.

Date of Government Version: 10/19/2006 Date Data Arrived at EDR: 03/01/2007 Date Made Active in Reports: 04/10/2007 Number of Days to Update: 40 Source: Environmental Protection Agency Telephone: 202-564-2501 Last EDR Contact: 12/17/2007 Next Scheduled EDR Contact: 03/17/2008 Data Release Frequency: No Update Planned

HIST FTTS INSP: FIFRA/TSCA Tracking System Inspection & Enforcement Case Listing

A complete inspection and enforcement case listing from the FIFRA/TSCA Tracking System (FTTS) for all ten EPA regions. The information was obtained from the National Compliance Database (NCDB). NCDB supports the implementation of FIFRA (Federal Insecticide, Fungicide, and Rodenticide Act) and TSCA (Toxic Substances Control Act). Some EPA regions are now closing out records. Because of that, and the fact that some EPA regions are not providing EPA Headquarters with updated records, it was decided to create a HIST FTTS database. It included records that may not be included in the newer FTTS database updates. This database is no longer updated.

Date of Government Version: 10/19/2006 Date Data Arrived at EDR: 03/01/2007 Date Made Active in Reports: 04/10/2007 Number of Days to Update: 40

Source: Environmental Protection Agency Telephone: 202-564-2501 Last EDR Contact: 12/17/2008 Next Scheduled EDR Contact: 03/17/2008 Data Release Frequency: No Update Planned

DOT OPS: Incident and Accident Data

Department of Transporation, Office of Pipeline Safety Incident and Accident data.

Date of Government Version: 01/02/2020SourceDate Data Arrived at EDR: 01/28/2020TelephDate Made Active in Reports: 04/17/2020Last ENumber of Days to Update: 80Next S

Source: Department of Transporation, Office of Pipeline Safety Telephone: 202-366-4595 Last EDR Contact: 10/04/2023 Next Scheduled EDR Contact: 02/05/2024 Data Release Frequency: Quarterly

CONSENT: Superfund (CERCLA) Consent Decrees

Major legal settlements that establish responsibility and standards for cleanup at NPL (Superfund) sites. Released periodically by United States District Courts after settlement by parties to litigation matters.

Date of Government Version: 06/30/2023 Date Data Arrived at EDR: 07/19/2023 Date Made Active in Reports: 10/10/2023 Number of Days to Update: 83 Source: Department of Justice, Consent Decree Library Telephone: Varies Last EDR Contact: 10/03/2023 Next Scheduled EDR Contact: 01/15/2024 Data Release Frequency: Varies

BRS: Biennial Reporting System

The Biennial Reporting System is a national system administered by the EPA that collects data on the generation and management of hazardous waste. BRS captures detailed data from two groups: Large Quantity Generators (LQG) and Treatment, Storage, and Disposal Facilities.

Date of Government Version: 12/31/2021 Date Data Arrived at EDR: 03/09/2023 Date Made Active in Reports: 03/20/2023 Number of Days to Update: 11 Source: EPA/NTIS Telephone: 800-424-9346 Last EDR Contact: 09/20/2023 Next Scheduled EDR Contact: 01/01/2024 Data Release Frequency: Biennially

### INDIAN RESERV: Indian Reservations

This map layer portrays Indian administered lands of the United States that have any area equal to or greater than 640 acres.

Date of Government Version: 12/31/2014 Date Data Arrived at EDR: 07/14/2015 Date Made Active in Reports: 01/10/2017 Number of Days to Update: 546 Source: USGS Telephone: 202-208-3710 Last EDR Contact: 10/02/2023 Next Scheduled EDR Contact: 01/15/2024 Data Release Frequency: Semi-Annually

### FUSRAP: Formerly Utilized Sites Remedial Action Program

DOE established the Formerly Utilized Sites Remedial Action Program (FUSRAP) in 1974 to remediate sites where radioactive contamination remained from Manhattan Project and early U.S. Atomic Energy Commission (AEC) operations.

Date of Government Version: 03/03/2023 Date Data Arrived at EDR: 03/03/2023 Date Made Active in Reports: 06/09/2023 Number of Days to Update: 98 Source: Department of Energy Telephone: 202-586-3559 Last EDR Contact: 10/25/2023 Next Scheduled EDR Contact: 02/12/2024 Data Release Frequency: Varies

#### UMTRA: Uranium Mill Tailings Sites

Uranium ore was mined by private companies for federal government use in national defense programs. When the mills shut down, large piles of the sand-like material (mill tailings) remain after uranium has been extracted from the ore. Levels of human exposure to radioactive materials from the piles are low; however, in some cases tailings were used as construction materials before the potential health hazards of the tailings were recognized.

Date of Government Version: 08/30/2019	Source: Department of Energy
Date Data Arrived at EDR: 11/15/2019	Telephone: 505-845-0011
Date Made Active in Reports: 01/28/2020	Last EDR Contact: 11/09/2023
Number of Days to Update: 74	Next Scheduled EDR Contact: 02/26/2024
	Data Release Frequency: Varies

### LEAD SMELTER 1: Lead Smelter Sites

A listing of former lead smelter site locations.

Date of Government Version: 09/19/2023
Date Data Arrived at EDR: 10/03/2023
Date Made Active in Reports: 10/19/2023
Number of Days to Update: 16

Source: Environmental Protection Agency Telephone: 703-603-8787 Last EDR Contact: 11/01/2023 Next Scheduled EDR Contact: 01/08/2024 Data Release Frequency: Varies

### LEAD SMELTER 2: Lead Smelter Sites

A list of several hundred sites in the U.S. where secondary lead smelting was done from 1931and 1964. These sites may pose a threat to public health through ingestion or inhalation of contaminated soil or dust

Date of Government Version: 04/05/2001 Date Data Arrived at EDR: 10/27/2010 Date Made Active in Reports: 12/02/2010 Number of Days to Update: 36 Source: American Journal of Public Health Telephone: 703-305-6451 Last EDR Contact: 12/02/2009 Next Scheduled EDR Contact: N/A Data Release Frequency: No Update Planned

Next Scheduled EDR Contact: 03/04/2024

Data Release Frequency: Semi-Annually

US AIRS (AFS): Aerometric Information Retrieval System Facility Subsystem (AFS)

The database is a sub-system of Aerometric Information Retrieval System (AIRS). AFS contains compliance data on air pollution point sources regulated by the U.S. EPA and/or state and local air regulatory agencies. This information comes from source reports by various stationary sources of air pollution, such as electric power plants, steel mills, factories, and universities, and provides information about the air pollutants they produce. Action, air program, air program pollutant, and general level plant data. It is used to track emissions and compliance data from industrial plants.

	Date of Government Version: 10/12/2016 Date Data Arrived at EDR: 10/26/2016 Date Made Active in Reports: 02/03/2017 Number of Days to Update: 100	Source: EPA Telephone: 202-564-2496 Last EDR Contact: 09/26/2017 Next Scheduled EDR Contact: 01/08/2018 Data Release Frequency: Annually
US A	IRS MINOR: Air Facility System Data A listing of minor source facilities.	
	Date of Government Version: 10/12/2016 Date Data Arrived at EDR: 10/26/2016 Date Made Active in Reports: 02/03/2017 Number of Days to Update: 100	Source: EPA Telephone: 202-564-2496 Last EDR Contact: 09/26/2017 Next Scheduled EDR Contact: 01/08/2018 Data Release Frequency: Annually
US MINES: Mines Master Index File Contains all mine identification numbers issued for mines active or opened since 1971. The data also includes violation information.		
	Date of Government Version: 08/01/2023 Date Data Arrived at EDR: 08/22/2023 Date Made Active in Reports: 11/07/2023	Source: Department of Labor, Mine Safety and Health Administration Telephone: 303-231-5959 Last EDR Contact: 11/17/2023

MINES VIOLATIONS: MSHA Violation Assessment Data

Number of Days to Update: 77

Mines violation and assessment information. Department of Labor, Mine Safety & Health Administration.

Date of Government Version: 07/05/2023	Source: DOL, Mine Safety & Health Admi
Date Data Arrived at EDR: 07/05/2023	Telephone: 202-693-9424
Date Made Active in Reports: 09/25/2023	Last EDR Contact: 10/04/2023
Number of Days to Update: 82	Next Scheduled EDR Contact: 02/19/2024
Number of Days to Update: 82	Data Release Frequency: Quarterly

#### US MINES 2: Ferrous and Nonferrous Metal Mines Database Listing

This map layer includes ferrous (ferrous metal mines are facilities that extract ferrous metals, such as iron ore or molybdenum) and nonferrous (Nonferrous metal mines are facilities that extract nonferrous metals, such as gold, silver, copper, zinc, and lead) metal mines in the United States.

Source: USGS Telephone: 703-648-7709 Last EDR Contact: 11/20/2023
Next Scheduled EDR Contact: 03/04/2024 Data Release Frequency: Varies

#### US MINES 3: Active Mines & Mineral Plants Database Listing

Active Mines and Mineral Processing Plant operations for commodities monitored by the Minerals Information Team of the USGS.

Date of Government Version: 04/14/2011 Date Data Arrived at EDR: 06/08/2011 Date Made Active in Reports: 09/13/2011 Number of Days to Update: 97 Source: USGS Telephone: 703-648-7709 Last EDR Contact: 11/20/2023 Next Scheduled EDR Contact: 03/04/2024 Data Release Frequency: Varies

#### ABANDONED MINES: Abandoned Mines

An inventory of land and water impacted by past mining (primarily coal mining) is maintained by OSMRE to provide information needed to implement the Surface Mining Control and Reclamation Act of 1977 (SMCRA). The inventory contains information on the location, type, and extent of AML impacts, as well as, information on the cost associated with the reclamation of those problems. The inventory is based upon field surveys by State, Tribal, and OSMRE program officials. It is dynamic to the extent that it is modified as new problems are identified and existing problems are reclaimed.

Date of Government Version: 06/13/2023 Date Data Arrived at EDR: 06/14/2023 Date Made Active in Reports: 08/14/2023 Number of Days to Update: 61 Source: Department of Interior Telephone: 202-208-2609 Last EDR Contact: 09/12/2023 Next Scheduled EDR Contact: 12/18/2023 Data Release Frequency: Quarterly

MINES MRDS: Mineral Resources Data System Mineral Resources Data System

> Date of Government Version: 08/23/2022 Date Data Arrived at EDR: 11/22/2022 Date Made Active in Reports: 02/28/2023 Number of Days to Update: 98

Source: USGS Telephone: 703-648-6533 Last EDR Contact: 11/20/2023 Next Scheduled EDR Contact: 03/04/2024 Data Release Frequency: Varies

#### FINDS: Facility Index System/Facility Registry System

Facility Index System. FINDS contains both facility information and 'pointers' to other sources that contain more detail. EDR includes the following FINDS databases in this report: PCS (Permit Compliance System), AIRS (Aerometric Information Retrieval System), DOCKET (Enforcement Docket used to manage and track information on civil judicial enforcement cases for all environmental statutes), FURS (Federal Underground Injection Control), C-DOCKET (Criminal Docket System used to track criminal enforcement actions for all environmental statutes), FFIS (Federal Facilities Information System), STATE (State Environmental Laws and Statutes), and PADS (PCB Activity Data System).

Date of Government Version: 11/03/2023 Date Data Arrived at EDR: 11/08/2023 Date Made Active in Reports: 11/20/2023 Number of Days to Update: 12 Source: EPA Telephone: (415) 947-8000 Last EDR Contact: 11/08/2023 Next Scheduled EDR Contact: 03/11/2024 Data Release Frequency: Quarterly

### DOCKET HWC: Hazardous Waste Compliance Docket Listing

A complete list of the Federal Agency Hazardous Waste Compliance Docket Facilities.

Date of Government Version: 05/06/2021 Date Data Arrived at EDR: 05/21/2021 Date Made Active in Reports: 08/11/2021 Number of Days to Update: 82 Source: Environmental Protection Agency Telephone: 202-564-0527 Last EDR Contact: 11/15/2023 Next Scheduled EDR Contact: 03/04/2024 Data Release Frequency: Varies

ECHO: Enforcement & Compliance History Information

ECHO provides integrated compliance and enforcement information for about 800,000 regulated facilities nationwide.

	Date of Government Version: 06/24/2023 Date Data Arrived at EDR: 06/29/2023 Date Made Active in Reports: 09/25/2023 Number of Days to Update: 88	Source: Environmental Protection Agency Telephone: 202-564-2280 Last EDR Contact: 10/03/2023 Next Scheduled EDR Contact: 01/15/2024 Data Release Frequency: Quarterly
UXC	<ul> <li>D: Unexploded Ordnance Sites</li> <li>A listing of unexploded ordnance site locations</li> </ul>	
	Date of Government Version: 11/09/2021 Date Data Arrived at EDR: 10/20/2022 Date Made Active in Reports: 01/10/2023 Number of Days to Update: 82	Source: Department of Defense Telephone: 703-704-1564 Last EDR Contact: 09/13/2023 Next Scheduled EDR Contact: 01/22/2024 Data Release Frequency: Varies
FUELS PROGRAM: EPA Fuels Program Registered Listing This listing includes facilities that are registered under the Part 80 (Code of Federal Regulations) EPA Fuels Programs. All companies now are required to submit new and updated registrations.		
	Date of Government Version: 08/14/2023 Date Data Arrived at EDR: 08/15/2023 Date Made Active in Reports: 10/19/2023 Number of Days to Update: 65	Source: EPA Telephone: 800-385-6164 Last EDR Contact: 11/10/2023 Next Scheduled EDR Contact: 02/26/2024 Data Release Frequency: Quarterly
PFAS NPL: Superfund Sites with PFAS Detections Information EPA's Office of Land and Emergency Management and EPA Regional Offices maintain data describing what is known about site investigations, contamination, and remedial actions under the Comprehensive Environmental Response, Compensation, and Liability Act (CERCLA) where PFAS is present in the environment.		
	Date of Government Version: 07/05/2023 Date Data Arrived at EDR: 07/05/2023 Date Made Active in Reports: 10/02/2023 Number of Days to Update: 89	Source: Environmental Protection Agency Telephone: 703-603-8895 Last EDR Contact: 10/03/2023 Next Scheduled EDR Contact: 01/15/2024

### PFAS FEDERAL SITES: Federal Sites PFAS Information

Several federal entities, such as the federal Superfund program, Department of Defense, National Aeronautics and Space Administration, Department of Transportation, and Department of Energy provided information for sites with known or suspected detections at federal facilities.

Data Release Frequency: Varies

Date of Government Version: 07/05/2023	Source: Environmental Protection Agency
Date Data Arrived at EDR: 07/05/2023	Telephone: 202-272-0167
Date Made Active in Reports: 10/02/2023	Last EDR Contact: 10/03/2023
Number of Days to Update: 89	Next Scheduled EDR Contact: 01/15/2024
	Data Release Frequency: Varies

### PFAS TSCA: PFAS Manufacture and Imports Information

EPA issued the Chemical Data Reporting (CDR) Rule under the Toxic Substances Control Act (TSCA) and requires chemical manufacturers and facilities that manufacture or import chemical substances to report data to EPA. EPA publishes non-confidential business information (non-CBI) and includes descriptive information about each site, corporate parent, production volume, other manufacturing information, and processing and use information.

Date of Government Version: 07/05/2023 Date Data Arrived at EDR: 07/05/2023 Date Made Active in Reports: 10/02/2023 Number of Days to Update: 89 Source: Environmental Protection Agency Telephone: 202-272-0167 Last EDR Contact: 10/03/2023 Next Scheduled EDR Contact: 01/15/2024 Data Release Frequency: Varies

#### PFAS TRIS: List of PFAS Added to the TRI

Section 7321 of the National Defense Authorization Act for Fiscal Year 2020 (NDAA) immediately added certain per- and polyfluoroalkyl substances (PFAS) to the list of chemicals covered by the Toxics Release Inventory (TRI) under Section 313 of the Emergency Planning and Community Right-to-Know Act (EPCRA) and provided a framework for additional PFAS to be added to TRI on an annual basis.

Date of Government Version: 07/05/2023	Source: Environmental Protection Agency
Date Data Arrived at EDR: 07/05/2023	Telephone: 202-566-0250
Date Made Active in Reports: 10/02/2023	Last EDR Contact: 10/03/2023
Number of Days to Update: 89	Next Scheduled EDR Contact: 01/15/2024
	Data Release Frequency: Varies

#### PFAS RCRA MANIFEST: PFAS Transfers Identified In the RCRA Database Listing

To work around the lack of PFAS waste codes in the RCRA database, EPA developed the PFAS Transfers dataset by mining e-Manifest records containing at least one of these common PFAS keywords: PFAS, PFOA, PFOS, PERFL, AFFF, GENX, GEN-X (plus the VT waste codes). These keywords were searched for in the following text fields: Manifest handling instructions (MANIFEST\_HANDLING\_INSTR), Non-hazardous waste description (NON\_HAZ\_WASTE\_DESCRIPTION), DOT printed information (DOT\_PRINTED\_INFORMATION), Waste line handling instructions (WASTE\_LINE\_HANDLING\_INSTR), Waste residue comments (WASTE\_RESIDUE\_COMMENTS).

Date of Government Version: 07/05/2023	Source: Environmental Protection Agency
Date Data Arrived at EDR: 07/05/2023	Telephone: 202-272-0167
Date Made Active in Reports: 10/02/2023	Last EDR Contact: 10/03/2023
Number of Days to Update: 89	Next Scheduled EDR Contact: 01/15/2024
	Data Release Frequency: Varies

### PFAS ATSDR: PFAS Contamination Site Location Listing

PFAS contamination site locations from the Department of Health & Human Services, Center for Disease Control & Prevention. ATSDR is involved at a number of PFAS-related sites, either directly or through assisting state and federal partners. As of now, most sites are related to drinking water contamination connected with PFAS production facilities or fire training areas where aqueous film-forming firefighting foam (AFFF) was regularly used.

Date of Government Version: 06/24/2020 Date Data Arrived at EDR: 03/17/2021 Date Made Active in Reports: 11/08/2022 Number of Days to Update: 601 Source: Department of Health & Human Services Telephone: 202-741-5770 Last EDR Contact: 10/23/2023 Next Scheduled EDR Contact: 02/05/2024 Data Release Frequency: Varies

### PFAS WQP: Ambient Environmental Sampling for PFAS

The Water Quality Portal (WQP) is a part of a modernized repository storing ambient sampling data for all environmental media and tissue samples. A wide range of federal, state, tribal and local governments, academic and non-governmental organizations and individuals submit project details and sampling results to this public repository. The information is commonly used for research and assessments of environmental guality.

Date of Government Version: 09/23/2023	Source: Environmental Protection Agency
Date Data Arrived at EDR: 10/03/2023	Telephone: 202-272-0167
Date Made Active in Reports: 10/10/2023	Last EDR Contact: 10/03/2023
Number of Days to Update: 7	Next Scheduled EDR Contact: 01/15/2024
	Data Release Frequency: Varies

### PFAS NPDES: Clean Water Act Discharge Monitoring Information

Any discharger of pollutants to waters of the United States from a point source must have a National Pollutant Discharge Elimination System (NPDES) permit. The process for obtaining limits involves the regulated entity (permittee) disclosing releases in a NPDES permit application and the permitting authority (typically the state but sometimes EPA) deciding whether to require monitoring or monitoring with limits. Caveats and Limitations: Less than half of states have required PFAS monitoring for at least one of their permittees and fewer states have established PFAS effluent limits for permittees. New rulemakings have been initiated that may increase the number of facilities monitoring for PFAS in the future.

Date of Government Version: 07/05/2023 Date Data Arrived at EDR: 07/05/2023 Date Made Active in Reports: 10/02/2023 Number of Days to Update: 89 Source: Environmental Protection Agency Telephone: 202-272-0167 Last EDR Contact: 10/03/2023 Next Scheduled EDR Contact: 01/15/2024 Data Release Frequency: Varies

PFAS ECHO: Facilities in Industries that May Be Handling PFAS Listing

Regulators and the public have expressed interest in knowing which regulated entities may be using PFAS. EPA has developed a dataset from various sources that show which industries may be handling PFAS. Approximately 120,000 facilities subject to federal environmental programs have operated or currently operate in industry sectors with processes that may involve handling and/or release of PFAS.

Date of Government Version: 07/05/2023 Date Data Arrived at EDR: 07/05/2023 Date Made Active in Reports: 09/25/2023 Number of Days to Update: 82 Source: Environmental Protection Agency Telephone: 202-272-0167 Last EDR Contact: 10/03/2023 Next Scheduled EDR Contact: 01/15/2024 Data Release Frequency: Varies

PFAS ECHO FIRE TRAINING: Facilities in Industries that May Be Handling PFAS Listing

A list of fire training sites was added to the Industry Sectors dataset using a keyword search on the permitted facilitys name to identify sites where fire-fighting foam may have been used in training exercises. Additionally, you may view an example spreadsheet of the subset of fire training facility data, as well as the keywords used in selecting or deselecting a facility for the subset. as well as the keywords used in selecting facilities that may use fire-fighting foam in training exercises, however, due to the lack of a required reporting field in the data systems for designating fire training sites, this methodology may not identify all fire training sites or may potentially misidentify them.

Date of Government Version: 07/05/2023 Date Data Arrived at EDR: 07/05/2023 Date Made Active in Reports: 09/25/2023 Number of Days to Update: 82 Source: Environmental Protection Agency Telephone: 202-272-0167 Last EDR Contact: 10/03/2023 Next Scheduled EDR Contact: 01/15/2024 Data Release Frequency: Varies

### PFAS PART 139 AIRPORT: All Certified Part 139 Airports PFAS Information Listing

Since July 1, 2006, all certified part 139 airports are required to have fire-fighting foam onsite that meet military specifications (MIL-F-24385) (14 CFR 139.317). To date, these military specification fire-fighting foams are fluorinated and have been historically used for training and extinguishing. The 2018 FAA Reauthorization Act has a provision stating that no later than October 2021, FAA shall not require the use of fluorinated AFFF. This provision does not prohibit the use of fluorinated AFFF at Part 139 civilian airports; it only prohibits FAA from mandating its use. The Federal Aviation Administration?s document AC 150/5210-6D - Aircraft Fire Extinguishing Agents provides guidance on Aircraft Fire Extinguishing Agents, which includes Aqueous Film Forming Foam (AFFF).

Date of Government Version: 07/05/2023 Date Data Arrived at EDR: 07/05/2023 Date Made Active in Reports: 09/25/2023 Number of Days to Update: 82 Source: Environmental Protection Agency Telephone: 202-272-0167 Last EDR Contact: 10/03/2023 Next Scheduled EDR Contact: 01/15/2024 Data Release Frequency: Varies

## AQUEOUS FOAM NRC: Aqueous Foam Related Incidents Listing

The National Response Center (NRC) serves as an emergency call center that fields initial reports for pollution and railroad incidents and forwards that information to appropriate federal/state agencies for response. The spreadsheets posted to the NRC website contain initial incident data that has not been validated or investigated by a federal/state response agency. Response center calls from 1990 to the most recent complete calendar year where there was indication of Aqueous Film Forming Foam (AFFF) usage are included in this dataset. NRC calls may reference AFFF usage in the ?Material Involved? or ?Incident Description? fields.

Date of Government Version: 07/05/2023 Date Data Arrived at EDR: 07/06/2023 Date Made Active in Reports: 09/25/2023 Number of Days to Update: 81 Source: Environmental Protection Agency Telephone: 202-267-2675 Last EDR Contact: 10/03/2023 Next Scheduled EDR Contact: 01/15/2024 Data Release Frequency: Varies

PCS ENF: Enforcement data No description is available for this data	
Date of Government Version: 12/31/2014 Date Data Arrived at EDR: 02/05/2015 Date Made Active in Reports: 03/06/2015 Number of Days to Update: 29	Source: EPA Telephone: 202-564-2497 Last EDR Contact: 09/28/2023 Next Scheduled EDR Contact: 01/15/2024 Data Release Frequency: Varies
	tion system that contains data on National Pollutant Discharge Elimination S tracks the permit, compliance, and enforcement status of NPDES
Date of Government Version: 07/14/2011 Date Data Arrived at EDR: 08/05/2011 Date Made Active in Reports: 09/29/2011 Number of Days to Update: 55	Source: EPA, Office of Water Telephone: 202-564-2496 Last EDR Contact: 09/28/2023 Next Scheduled EDR Contact: 01/15/2024 Data Release Frequency: No Update Planned
BIOSOLIDS: ICIS-NPDES Biosolids Facility Data The data reflects compliance information abo	ut facilities in the biosolids program.
Date of Government Version: 07/16/2023 Date Data Arrived at EDR: 07/18/2023 Date Made Active in Reports: 08/28/2023 Number of Days to Update: 41	Source: Environmental Protection Agency Telephone: 202-564-4700 Last EDR Contact: 10/03/2023 Next Scheduled EDR Contact: 01/29/2024 Data Release Frequency: Varies
PFAS: PFAS Contamination Site Location Listing A listing of PFAS contaminated sites included	l in the GeoTracker database.
Date of Government Version: 06/02/2023 Date Data Arrived at EDR: 06/02/2023 Date Made Active in Reports: 08/23/2023 Number of Days to Update: 82	Source: State Water Resources Control Board Telephone: 866-480-1028 Last EDR Contact: 09/06/2023 Next Scheduled EDR Contact: 12/18/2023 Data Release Frequency: Varies
Federal Aviation Administration (FAA) under	to use Aqueous Film Forming Foam (AFFF), and certified by the Title 14, Code of Federal Regulations (CFR), Part 139 (14 CFR sing information available from the FAA. Location points shown are
Date of Government Version: 06/02/2023 Date Data Arrived at EDR: 06/02/2023 Date Made Active in Reports: 08/23/2023 Number of Days to Update: 82	Source: State Water Resources Control Board Telephone: 916-341-5455 Last EDR Contact: 09/06/2023 Next Scheduled EDR Contact: 12/18/2023 Data Release Frequency: Varies
CA BOND EXP. PLAN: Bond Expenditure Plan Department of Health Services developed a s Hazardous Substance Cleanup Bond Act fund	ite-specific expenditure plan as the basis for an appropriation of ds. It is not updated.
Date of Government Version: 01/01/1989 Date Data Arrived at EDR: 07/27/1994 Date Made Active in Reports: 08/02/1994 Number of Days to Update: 6	Source: Department of Health Services Telephone: 916-255-2118 Last EDR Contact: 05/31/1994 Next Scheduled EDR Contact: N/A Data Belages Ergugory: No Lindate Planned

Data Release Frequency: No Update Planned

#### CHROME PLATING: Chrome Plating Facilities Listing

This listing represents chrome plating facilities the California State Water Resources Control Board staff identified as possibly being a source of Per- and polyfluoroalkyl substance (PFAS) contamination. Sites and locations were identified by staff with the Division of Water Quality in the California State Water Board. Data was collected from the CA Air Resources Board 2013 and 2018 - Cr VI emission survey, CA Emission Inventory, CA HAZ Waste discharge database and by reviewing storm water permits. Former chrome plating sites are also included that are open site investigation or remediation cases with the Regional Water Quality Control Boards and the Department of Toxic Substances Control.

Date of Government Version: 06/08/2023
Date Data Arrived at EDR: 06/08/2023
Date Made Active in Reports: 09/26/2023
Number of Days to Update: 110

Source: State Water Resources Control Board Telephone: 916-341-5455 Last EDR Contact: 09/06/2023 Next Scheduled EDR Contact: 12/18/2023 Data Release Frequency: Varies

## CORTESE: "Cortese" Hazardous Waste & Substances Sites List

The sites for the list are designated by the State Water Resource Control Board (LUST), the Integrated Waste Board (SWF/LS), and the Department of Toxic Substances Control (Cal-Sites).

Date of Government Version: 06/14/2023 Date Data Arrived at EDR: 06/14/2023 Date Made Active in Reports: 09/06/2023 Number of Days to Update: 84 Source: CAL EPA/Office of Emergency Information Telephone: 916-323-3400 Last EDR Contact: 09/20/2023 Next Scheduled EDR Contact: 01/01/2024 Data Release Frequency: Quarterly

## CUPA LIVERMORE-PLEASANTON: CUPA Facility Listing

list of facilities associated with the various CUPA programs in Livermore-Pleasanton

Date of Government Version: 03/31/2023	Source: Livermore-Pleasanton Fire Department
Date Data Arrived at EDR: 05/08/2023	Telephone: 925-454-2361
Date Made Active in Reports: 07/31/2023	Last EDR Contact: 11/09/2023
Number of Days to Update: 84	Next Scheduled EDR Contact: 02/19/2024
	Data Release Frequency: Varies

DRYCLEAN SOUTH COAST: South Coast Air Quality Management District Drycleaner Listing A listing of dry cleaners in the South Coast Air Quality Management District

Date of Government Version: 08/18/2023	Source: South Coast Air Quality Management District
Date Data Arrived at EDR: 08/18/2023	Telephone: 909-396-3211
Date Made Active in Reports: 11/01/2023	Last EDR Contact: 11/13/2023
Number of Days to Update: 75	Next Scheduled EDR Contact: 03/04/2024
	Data Release Frequency: Varies

DRYCLEAN FEATHER RIVER DIST: Feather River Air Quality Management District Drycleaner Facility Listing A listing of drycleaner facility locations, for the Feather River Air Quality Management District.

Date of Government Version: 03/08/2023	Source: Feather River Air Quality Management District
Date Data Arrived at EDR: 03/09/2023	Telephone: 530-634-7659
Date Made Active in Reports: 06/05/2023	Last EDR Contact: 06/08/2023
Number of Days to Update: 88	Next Scheduled EDR Contact: 09/11/2023
	Data Release Frequency: Varies

DRYCLEAN SAN JOAQ VAL DIST: San Joaquin Valley Air Pollution Control District District Drycleaner Facility Listing A listing of drycleaner facility locations, for the San Joaquin Valley Air Pollution Control District.

Date of Government Version: 05/24/2023	Source: San Joaquin Valley Air Pollution Control District
Date Data Arrived at EDR: 05/30/2023	Telephone: 559-230-6001
Date Made Active in Reports: 08/21/2023	Last EDR Contact: 05/11/2023
Number of Days to Update: 83	Next Scheduled EDR Contact: 09/11/2023
	Data Release Frequency: Varies

DRYCLEAN AVAQMD: Antelope Valley Air Quality Management District Drycleaner Listing	
A listing of dry cleaners in the Antelope Valley Air Quality Management District.	

Date of Government Version: 08/22/2023 Date Data Arrived at EDR: 08/24/2023 Date Made Active in Reports: 11/07/2023 Number of Days to Update: 75 Source: Antelope Valley Air Quality Management District Telephone: 661-723-8070 Last EDR Contact: 11/21/2023 Next Scheduled EDR Contact: 03/11/2024 Data Release Frequency: Varies

**DRYCLEANERS:** Cleaner Facilities

A list of drycleaner related facilities that have EPA ID numbers. These are facilities with certain SIC codes: power laundries, family and commercial; garment pressing and cleaner's agents; linen supply; coin-operated laundries and cleaning; drycleaning plants, except rugs; carpet and upholster cleaning; industrial launderers; laundry and garment services.

Date of Government Version: 08/27/2021 Date Data Arrived at EDR: 09/01/2021 Date Made Active in Reports: 11/19/2021 Number of Days to Update: 79 Source: Department of Toxic Substance Control Telephone: 916-327-4498 Last EDR Contact: 11/21/2023 Next Scheduled EDR Contact: 03/11/2024 Data Release Frequency: Annually

DRYCLEAN EAST KERN DIST: Eastern Kern Air Pollution Control District District Drycleaner Facility Listing A listing of drycleaner facility locations, for the Eastern Kern Air Pollution Control District.

Source: Eastern Kern Air Pollution Control District
Telephone: 661-862-9684
Last EDR Contact: 04/25/2023
Next Scheduled EDR Contact: 09/11/2023
Data Release Frequency: Varies

DRYCLEAN IMPERIAL CO DIST: Imperial County Air Pollution Control District Drycleaner Facility Listing A listing of drycleaner facility locations, for the Imperial County Air Pollution Control District

Date of Government Version: 04/25/2023 Date Data Arrived at EDR: 04/26/2023 Date Made Active in Reports: 07/14/2023 Number of Days to Update: 79 Source: Imperial County Air Pollution Control District Telephone: 442-265-1800 Last EDR Contact: 04/25/2023 Next Scheduled EDR Contact: 09/11/2023 Data Release Frequency: Varies

DRYCLEAN MENDO CO DIST: Mendocino County Air Quality Management District Drycleaner Facility Listing A listing of drycleaner facility locations, for the Mendocino County Air Quality Management District.

Date of Government Version: 04/27/2023	Source: Mendocino County Air Quality Management District
Date Data Arrived at EDR: 04/28/2023	Telephone: 707-463-4354
Date Made Active in Reports: 07/14/2023	Last EDR Contact: 04/25/2023
Number of Days to Update: 77	Next Scheduled EDR Contact: 09/11/2023
	Data Release Frequency: Varies

DRYCLEAN MOJAVE DESERT DIST: Mojave Desert Air Quality Management District Drycleaner Facility Listing A listing of drycleaner facility locations, for the Mojave Desert Air Quality Management District.

Date of Government Version: 04/26/2023 Date Data Arrived at EDR: 04/27/2023 Date Made Active in Reports: 07/14/2023 Number of Days to Update: 78 Source: Mojave Desert Air Quality Management District Telephone: 760-245-1661 Last EDR Contact: 04/25/2023 Next Scheduled EDR Contact: 09/11/2023 Data Release Frequency: Varies

DRYCLEAN MONTEREY BAY DIST: Monterey Bay Air Quality Management District Drycleaner Facility Listing A listing of drycleaner facility locations, for the Monterey Bay Air Quality Management District.

Date of Government Version: 04/25/2023 Date Data Arrived at EDR: 04/26/2023 Date Made Active in Reports: 07/14/2023 Number of Days to Update: 79 Source: Monterey Bay Air Quality Management District Telephone: 831-647-9411 Last EDR Contact: 04/25/2023 Next Scheduled EDR Contact: 09/11/2023 Data Release Frequency: Varies

DRYCLEAN SHASTA CO DIST: Shasta County Air Quality Management District District Drycleaner Facility Listing A listing of drycleaner facility locations, for the Shasta County Air Quality Management District.

Date of Government Version: 04/26/2023	Source: Shasta County Air Quality Management District
Date Data Arrived at EDR: 04/27/2023	Telephone: 530-225-5674
Date Made Active in Reports: 07/14/2023	Last EDR Contact: 04/25/2023
Number of Days to Update: 78	Next Scheduled EDR Contact: 09/11/2023
	Data Release Frequency: Varies

DRYCLEAN YOLO-SOLANO DIST: Yolo-Solano Air Quality Management District Drycleaner Facility Listing A listing of drycleaner facility locations, for the Yolo-Solano Air Quality Management District.

Date of Government Version: 04/25/2023	Source: Yolo-Solano Air Quality Management District
Date Data Arrived at EDR: 04/27/2023	Telephone: 530-757-3650
Date Made Active in Reports: 07/14/2023	Last EDR Contact: 04/25/2023
Number of Days to Update: 78	Next Scheduled EDR Contact: 09/11/2023
· ·	Data Release Frequency: Varies

DRYCLEAN PLACER CO DIST: Placer County Air Quality Management District Drycleaner Facility Listing A listing of drycleaner facility locations, for the Placer County Air Quality Management District.

Date of Government Version: 05/15/2023 Date Data Arrived at EDR: 05/17/2023 Date Made Active in Reports: 08/14/2023 Number of Days to Update: 89 Source: Placer County Air Quality Management District Telephone: 530-745-2335 Last EDR Contact: 05/11/2023 Next Scheduled EDR Contact: 09/11/2023 Data Release Frequency: Varies

DRYCLEAN BAY AREA DIST: Bay Area Air Quality Management District Drycleaner Facility Listing Bay Area Air Quality Management District Drycleaner Facility Listing.

Date of Government Version: 02/20/2019 Date Data Arrived at EDR: 05/30/2019 Date Made Active in Reports: 05/01/2023 Number of Days to Update: 1432 Source: Bay Area Air Quality Management District Telephone: 415-516-1916 Last EDR Contact: 07/25/2023 Next Scheduled EDR Contact: 09/11/2023 Data Release Frequency: Varies

DRYCLEAN BUTTE CO DIST: Butte County Air Quality Management DistrictDrycleaner Facility Listing Butte County Air Quality Management DistrictDrycleaner Facility Listing.

Date of Government Version: 12/31/2018 Date Data Arrived at EDR: 04/23/2019 Date Made Active in Reports: 05/01/2023 Number of Days to Update: 1469 Source: Butte County Air Quality Management District Telephone: 530-332-9400 Last EDR Contact: 10/03/2023 Next Scheduled EDR Contact: 09/11/2023 Data Release Frequency: Varies

DRYCLEAN CALAVERAS CO DIST: Calaveras County Environmental Management Agency Drycleaner Facility Listing A listing of drycleaner facility locations, for the Calaveras County Environmental Management Agency.

Date of Government Version: 06/17/2019Source: Calaveras County Environmental Management AgencyDate Data Arrived at EDR: 06/19/2019Telephone: 209-754-6399Date Made Active in Reports: 05/01/2023Last EDR Contact: 04/24/2023Number of Days to Update: 1412Next Scheduled EDR Contact: 09/16/2019Data Release Frequency: Varies

#### DRYCLEAN GRANT: Grant Recipients List

Assembly Bill 998 (AB 998) established the Non-Toxic Dry Cleaning Incentive Program to provide financial assistance to the dry cleaning industry to switch from systems using perchloroethylene (Perc), an identified toxic air contaminant and potential human carcinogen, to non-toxic and non-smog forming alternatives.

Date of Government Version: 12/31/2020	Source: California Air Resources Board
Date Data Arrived at EDR: 02/04/2021	Telephone: 916-323-0006
Date Made Active in Reports: 05/01/2023	Last EDR Contact: 10/28/2023
Number of Days to Update: 816	Next Scheduled EDR Contact: 02/05/2024
	Data Release Frequency: Varies

DRYCLEAN LAKE CO DIST: Lake County Air Quality Management District Drycleaner Facility Listing A listing of drycleaner facility locations, for the Lake County Air Quality Management District,

Date of Government Version: 04/29/2019	Source: Lake County Air Quality Management District
Date Data Arrived at EDR: 05/07/2019	Telephone: 707-263-7000
Date Made Active in Reports: 05/01/2023	Last EDR Contact: 05/11/2023
Number of Days to Update: 1455	Next Scheduled EDR Contact: 09/11/2023
	Data Release Frequency: Varies

DRYCLEAN NO COAST UNIFIED DIST: North Coast Unified Air Quality Management District Drycleaner Facility Listing A listing of drycleaner facility locations, for the North Coast Unified Air Quality Management District.

Date of Government Version: 11/30/2016	Source: North Coast Unified Air Quality Management District
Date Data Arrived at EDR: 04/19/2019	Telephone: 707-443-3093
Date Made Active in Reports: 05/01/2023	Last EDR Contact: 04/25/2023
Number of Days to Update: 1473	Next Scheduled EDR Contact: 09/11/2023
	Data Release Frequency: Varies

DRYCLEAN NO SIERRA DIST: Northern Sierra Air Quality Management District Drycleaner Facility Listing A listing of drycleaner facility locations, for the Northern Sierra Air Quality Management District,

Date of Government Version: 05/07/2019	Source: Northern Sierra Air Quality Management District
Date Data Arrived at EDR: 05/07/2019	Telephone: 530-274-9350
Date Made Active in Reports: 05/01/2023	Last EDR Contact: 04/25/2023
Number of Days to Update: 1455	Next Scheduled EDR Contact: 09/11/2023
	Data Release Frequency: Varies

DRYCLEAN NO SONOMA CO DIST: Norther Sonoma County County Air Pollution Control District Drycleaner Facility Listing A listing of drycleaner facility locations, for the Northern Sonoma County Air Pollution Control District.,

Date of Government Version: 04/17/2019	Source: Santa Barbara County Air Pollution Control District
Date Data Arrived at EDR: 04/17/2019	Telephone: 707-433-5911
Date Made Active in Reports: 05/01/2023	Last EDR Contact: 04/25/2023
Number of Days to Update: 1475	Next Scheduled EDR Contact: 09/11/2023
	Data Release Frequency: Varies

DRYCLEAN SANTA BARB CO DIST: Santa Barbara County Air Pollution Control District Drycleaner Facility Listing A listing of drycleaner facility locations, for the Santa Barbara County Air Pollution Control District.

Date of Government Version: 02/19/2019	Source: Santa Barbara County Air Pollution Control District
Date Data Arrived at EDR: 04/17/2019	Telephone: 805-961-8867
Date Made Active in Reports: 05/01/2023	Last EDR Contact: 04/25/2023
Number of Days to Update: 1475	Next Scheduled EDR Contact: 09/11/2023
	Data Release Frequency: Varies

DRYCLEAN TEHAMA CO DIST: Tehama County Air Pollution Control District Drycleaner Facility Listing A listing of drycleaner facility locations, for the Tehama County Air Pollution Control District.

Date of Government Version: 04/24/2019 Date Data Arrived at EDR: 04/24/2019 Date Made Active in Reports: 05/01/2023 Number of Days to Update: 1468 Source: Tehama County Air Pollution Control District Telephone: 530-527-3717 Last EDR Contact: 04/25/2023 Next Scheduled EDR Contact: 09/11/2023 Data Release Frequency: Varies

DRYCLEAN VENTURA CO DIST: Drycleaner Facility Listing A listing of drycleaner facility locations, for the Ventura County Air Pollution Control District.		
Date of Government Version: 04/16/2019 Date Data Arrived at EDR: 04/17/2019 Date Made Active in Reports: 05/01/2023 Number of Days to Update: 1475	Source: Ventura County Air Pollution Control District Telephone: 805-645-1421 Last EDR Contact: 10/11/2023 Next Scheduled EDR Contact: 09/11/2023 Data Release Frequency: Varies	
	ento Metropolitan Air Quality Management DistrictDrycleaner Facility Listing Sacramento Metropolitan Air Quality Management District.	
Date of Government Version: 08/15/2023 Date Data Arrived at EDR: 08/17/2023 Date Made Active in Reports: 10/31/2023 Number of Days to Update: 75	Source: Sacramento Metropolitan Air Quality Management District Telephone: 916-874-3958 Last EDR Contact: 08/15/2023 Next Scheduled EDR Contact: 09/11/2023 Data Release Frequency: Varies	
DRYCLEAN AMADOR: Amador Air District Drycleaner Facility Listing A listing of drycleaner facility locations, for the Amador Air Quality Management District		
Date of Government Version: 04/26/2023 Date Data Arrived at EDR: 04/27/2023 Date Made Active in Reports: 07/13/2023 Number of Days to Update: 77	Source: Amador Air Quality Management District Telephone: 209-257-0112 Last EDR Contact: 04/24/2023 Next Scheduled EDR Contact: 09/11/2023 Data Release Frequency: Varies	
DRYCLEAN GLENN CO DIST: Glenn County Air Pollution Control District Drycleaner Facility Listing A listing of drycleaner facility locations, for the Glenn County Air Pollution Control District.		
Date of Government Version: 05/02/2023 Date Data Arrived at EDR: 05/03/2023 Date Made Active in Reports: 07/25/2023 Number of Days to Update: 83	Source: Glenn County Air Pollution Control District Telephone: 530-934-6500 Last EDR Contact: 05/03/2023 Next Scheduled EDR Contact: 09/11/2023 Data Release Frequency: Varies	
	unty Air Pollution Control District Drycleaner Facility Listing San Diego County Air Pollution Control District.	
Date of Government Version: 08/08/2023 Date Data Arrived at EDR: 08/09/2023 Date Made Active in Reports: 10/26/2023 Number of Days to Update: 78	Source: San Diego County Air Pollution Control District Telephone: 858-586-2616 Last EDR Contact: 08/08/2023 Next Scheduled EDR Contact: 09/11/2023 Data Release Frequency: Varies	
	spo County Air Pollution Control District Drycleaner Facility Listing San Luis Obispo County Air Pollution Control District.	
Date of Government Version: 07/26/2023 Date Data Arrived at EDR: 07/27/2023 Date Made Active in Reports: 10/13/2023 Number of Days to Update: 78	Source: San Luis Obispo County Air Pollution Control District Telephone: 805-781-5756 Last EDR Contact: 07/25/2023 Next Scheduled EDR Contact: 09/11/2023 Data Release Frequency: Varies	
EMI: Emissions Inventory Data Toxics and criteria pollutant emissions data co	ellected by the ARB and local air pollution agencies.	
Date of Government Version: 12/31/2021 Date Data Arrived at EDR: 06/09/2023 Date Made Active in Reports: 08/30/2023 Number of Days to Update: 82	Source: California Air Resources Board Telephone: 916-322-2990 Last EDR Contact: 09/15/2023 Next Scheduled EDR Contact: 12/25/2023 Data Release Frequency: Varies	

#### ENF: Enforcement Action Listing

A listing of Water Board Enforcement Actions. Formal is everything except Oral/Verbal Communication, Notice of Violation, Expedited Payment Letter, and Staff Enforcement Letter.

Date of Government Version: 07/17/2023 Date Data Arrived at EDR: 07/18/2023 Date Made Active in Reports: 10/05/2023 Number of Days to Update: 79	Source: State Water Resoruces Control Board Telephone: 916-445-9379 Last EDR Contact: 10/17/2023 Next Scheduled EDR Contact: 01/29/2024
	Data Release Frequency: Varies
Financial Assurance 1: Financial Assurance Information Listing	

Financial Assurance information

Date of Government Version: 09/13/2023	Source: Department of Toxic Substances Control
Date Data Arrived at EDR: 09/14/2023	Telephone: 916-255-3628
Date Made Active in Reports: 09/21/2023	Last EDR Contact: 09/13/2023
Number of Days to Update: 7	Next Scheduled EDR Contact: 01/29/2024
	Data Release Frequency: Varies

Financial Assurance 2: Financial Assurance Information Listing

A listing of financial assurance information for solid waste facilities. Financial assurance is intended to ensure that resources are available to pay for the cost of closure, post-closure care, and corrective measures if the owner or operator of a regulated facility is unable or unwilling to pay.

Date of Government Version: 08/03/2023	Source: California Integrated Waste Management Board
Date Data Arrived at EDR: 08/16/2023	Telephone: 916-341-6066
Date Made Active in Reports: 11/01/2023	Last EDR Contact: 11/13/2023
Number of Days to Update: 77	Next Scheduled EDR Contact: 02/19/2024
	Data Release Frequency: Varies

ICE: Inspection, Compliance and Enforcement

Contains data pertaining to the Permitted Facilities with Inspections / Enforcements sites tracked in Envirostor.

Date of Government Version: 08/14/2023 Date Data Arrived at EDR: 08/14/2023	Source: Department of Toxic Subsances Control Telephone: 877-786-9427
Date Made Active in Reports: 10/31/2023	Last EDR Contact: 11/10/2023
Number of Days to Update: 78	Next Scheduled EDR Contact: 02/26/2024
• •	Data Release Frequency: Quarterly

### HIST CORTESE: Hazardous Waste & Substance Site List

The sites for the list are designated by the State Water Resource Control Board [LUST], the Integrated Waste Board [SWF/LS], and the Department of Toxic Substances Control [CALSITES]. This listing is no longer updated by the state agency.

Date of Government Version: 04/01/2001	Source: Department of Toxic Substances Control
Date Data Arrived at EDR: 01/22/2009	Telephone: 916-323-3400
Date Made Active in Reports: 04/08/2009	Last EDR Contact: 01/22/2009
Number of Days to Update: 76	Next Scheduled EDR Contact: N/A
	Data Release Frequency: No Update Planned

HWP: EnviroStor Permitted Facilities Listing

Detailed information on permitted hazardous waste facilities and corrective action ("cleanups") tracked in EnviroStor.

Date of Government Version: 08/14/2023	Source: Department of Toxic Substances Control
Date Data Arrived at EDR: 08/14/2023	Telephone: 916-323-3400
Date Made Active in Reports: 10/31/2023	Last EDR Contact: 11/10/2023
Number of Days to Update: 78	Next Scheduled EDR Contact: 02/26/2024
	Data Release Frequency: Quarterly

#### HWT: Registered Hazardous Waste Transporter Database

A listing of hazardous waste transporters. In California, unless specifically exempted, it is unlawful for any person to transport hazardous wastes unless the person holds a valid registration issued by DTSC. A hazardous waste transporter registration is valid for one year and is assigned a unique registration number.

Date of Government Version: 06/29/2023 Date Data Arrived at EDR: 06/29/2023 Date Made Active in Reports: 09/19/2023 Number of Days to Update: 82 Source: Department of Toxic Substances Control Telephone: 916-440-7145 Last EDR Contact: 10/04/2023 Next Scheduled EDR Contact: 01/15/2024 Data Release Frequency: Quarterly

#### HWTS: Hazardous Waste Tracking System

DTSC maintains the Hazardous Waste Tracking System that stores ID number information since the early 1980s and manifest data since 1993. The system collects both manifest copies from the generator and destination facility.

Date of Government Version: 08/04/2023 Date Data Arrived at EDR: 08/09/2023 Date Made Active in Reports: 10/26/2023 Number of Days to Update: 78 Source: Department of Toxic Substances Control Telephone: 916-324-2444 Last EDR Contact: 09/27/2023 Next Scheduled EDR Contact: 01/15/2024 Data Release Frequency: Varies

### HAZNET: Facility and Manifest Data

Facility and Manifest Data. The data is extracted from the copies of hazardous waste manifests received each year by the DTSC. The annual volume of manifests is typically 700,000 - 1,000,000 annually, representing approximately 350,000 - 500,000 shipments. Data are from the manifests submitted without correction, and therefore many contain some invalid values for data elements such as generator ID, TSD ID, waste category, and disposal method. This database begins with calendar year 1993.

Date of Government Version: 12/31/2021 Date Data Arrived at EDR: 07/05/2022 Date Made Active in Reports: 09/19/2022 Number of Days to Update: 76 Source: California Environmental Protection Agency Telephone: 916-255-1136 Last EDR Contact: 07/05/2022 Next Scheduled EDR Contact: 01/15/2024 Data Release Frequency: Annually

#### MINES: Mines Site Location Listing

A listing of mine site locations from the Office of Mine Reclamation.

Date of Government Version: 06/02/2023	Source: Department of Conservation
Date Data Arrived at EDR: 06/02/2023	Telephone: 916-322-1080
Date Made Active in Reports: 08/23/2023	Last EDR Contact: 09/06/2023
Number of Days to Update: 82	Next Scheduled EDR Contact: 12/18/2023
	Data Release Frequency: Quarterly

#### MWMP: Medical Waste Management Program Listing

The Medical Waste Management Program (MWMP) ensures the proper handling and disposal of medical waste by permitting and inspecting medical waste Offsite Treatment Facilities (PDF) and Transfer Stations (PDF) throughout the state. MWMP also oversees all Medical Waste Transporters.

Date of Government Version: 08/08/2023	Source: Department of Public Health
Date Data Arrived at EDR: 08/29/2023	Telephone: 916-558-1784
Date Made Active in Reports: 11/13/2023	Last EDR Contact: 08/29/2023
Number of Days to Update: 76	Next Scheduled EDR Contact: 12/11/2023
	Data Release Frequency: Varies

#### NPDES: NPDES Permits Listing

A listing of NPDES permits, including stormwater.

Date of Government Version: 08/07/2023	Source: State Water Resources Control Board
Date Data Arrived at EDR: 08/08/2023	Telephone: 916-445-9379
Date Made Active in Reports: 10/26/2023	Last EDR Contact: 11/07/2023
Number of Days to Update: 79	Next Scheduled EDR Contact: 02/19/2024
	Data Release Frequency: Quarterly

#### PEST LIC: Pesticide Regulation Licenses Listing

A listing of licenses and certificates issued by the Department of Pesticide Regulation. The DPR issues licenses and/or certificates to: Persons and businesses that apply or sell pesticides; Pest control dealers and brokers; Persons who advise on agricultural pesticide applications.

Date of Government Version: 08/28/2023 Date Data Arrived at EDR: 08/29/2023 Date Made Active in Reports: 11/13/2023 Number of Days to Update: 76	Source: Department of Pesticide Regulation Telephone: 916-445-4038 Last EDR Contact: 08/29/2023 Next Scheduled EDR Contact: 12/11/2023 Data Release Frequency: Quarterly
PROC: Certified Processors Database A listing of certified processors.	
Date of Government Version: 06/02/2023 Date Data Arrived at EDR: 06/02/2023 Date Made Active in Reports: 08/23/2023 Number of Days to Update: 82	Source: Department of Conservation Telephone: 916-323-3836 Last EDR Contact: 09/06/2023 Next Scheduled EDR Contact: 12/18/2023 Data Release Frequency: Quarterly
NOTIFY 65: Proposition 65 Records Listings of all Proposition 65 incidents reported to counties by the State Water Resources Control Board and the Regional Water Quality Control Board. This database is no longer updated by the reporting agency.	
Date of Government Version: 06/06/2023 Date Data Arrived at EDR: 06/07/2023 Date Made Active in Reports: 08/25/2023 Number of Days to Update: 79	Source: State Water Resources Control Board Telephone: 916-445-3846 Last EDR Contact: 09/07/2023 Next Scheduled EDR Contact: 12/25/2023 Data Release Frequency: No Update Planned

## SAN JOSE HAZMAT: Hazardous Material Facilities

Hazardous material facilities, including underground storage tank sites.

Date of Government Version: 11/03/2020 Date Data Arrived at EDR: 11/05/2020 Date Made Active in Reports: 01/26/2021 Number of Days to Update: 82 Source: City of San Jose Fire Department Telephone: 408-535-7694 Last EDR Contact: 10/25/2023 Next Scheduled EDR Contact: 02/12/2024 Data Release Frequency: Annually

### SANTA CRUZ CO SITE MITI: Site Mitigation Listing

Sites may become contaminated with toxic chemicals through illegal dumping or disposal, from leaking underground storage tanks, or through industrial or commercial activities. The goal of the site mitigation program is to protect the public health and the environment while facilitating completion of contaminated site clean-up projects in a timely manner.

Date of Government Version: 12/03/2018 Date Data Arrived at EDR: 06/23/2023 Date Made Active in Reports: 07/13/2023 Number of Days to Update: 20 Source: Santa Cruz Environmental Health Services Telephone: 831-454-2761 Last EDR Contact: 11/16/2023 Next Scheduled EDR Contact: 02/26/2024 Data Release Frequency: Varies

#### UIC: UIC Listing

A listing of wells identified as underground injection wells, in the California Oil and Gas Wells database.

Date of Government Version: 06/02/2023	Source: Deaprtment of Conservation
Date Data Arrived at EDR: 06/02/2023	Telephone: 916-445-2408
Date Made Active in Reports: 08/23/2023	Last EDR Contact: 09/06/2023
Number of Days to Update: 82	Next Scheduled EDR Contact: 12/18/2023
	Data Release Frequency: Varies

UIC GEO: Underground Injection Control Sites (GEOTRACKER) Underground control injection sites

Date of Government Version: 06/05/2023 Date Data Arrived at EDR: 06/05/2023 Date Made Active in Reports: 08/28/2023 Number of Days to Update: 84 Source: State Water Resource Control Board Telephone: 866-480-1028 Last EDR Contact: 09/06/2023 Next Scheduled EDR Contact: 12/18/2023 Data Release Frequency: Varies

### WASTEWATER PITS: Oil Wastewater Pits Listing

Water officials discovered that oil producers have been dumping chemical-laden wastewater into hundreds of unlined pits that are operating without proper permits. Inspections completed by the Central Valley Regional Water Quality Control Board revealed the existence of previously unidentified waste sites. The water boards review found that more than one-third of the region's active disposal pits are operating without permission.

Date of Government Version: 02/11/2021 Date Data Arrived at EDR: 07/01/2021 Date Made Active in Reports: 09/29/2021 Number of Days to Update: 90 Source: RWQCB, Central Valley Region Telephone: 559-445-5577 Last EDR Contact: 10/06/2023 Next Scheduled EDR Contact: 01/15/2024 Data Release Frequency: Varies

#### WDS: Waste Discharge System

Sites which have been issued waste discharge requirements.

Date of Government Version: 06/19/2007	Source: State Water Resources Control Board
Date Data Arrived at EDR: 06/20/2007	Telephone: 916-341-5227
Date Made Active in Reports: 06/29/2007	Last EDR Contact: 11/10/2023
Number of Days to Update: 9	Next Scheduled EDR Contact: 02/26/2024
	Data Release Frequency: No Update Planned

#### WIP: Well Investigation Program Case List

Well Investigation Program case in the San Gabriel and San Fernando Valley area.

Date of Government Version: 07/03/2009	Source: Los Angeles Water Quality Control Board
Date Data Arrived at EDR: 07/21/2009	Telephone: 213-576-6726
Date Made Active in Reports: 08/03/2009	Last EDR Contact: 09/12/2023
Number of Days to Update: 13	Next Scheduled EDR Contact: 01/01/2024
	Data Release Frequency: No Update Planned

#### MILITARY PRIV SITES: Military Privatized Sites (GEOTRACKER) Military privatized sites

Date of Government Version: 06/05/2023	Source: State Water Resources Control Board
Date Data Arrived at EDR: 06/05/2023	Telephone: 866-480-1028
Date Made Active in Reports: 08/28/2023	Last EDR Contact: 09/06/2023
Number of Days to Update: 84	Next Scheduled EDR Contact: 12/18/2023
	Data Release Frequency: Varies

### PROJECT: Project Sites (GEOTRACKER) Projects sites

Date of Government Version: 06/05/2023 Date Data Arrived at EDR: 06/05/2023 Date Made Active in Reports: 08/28/2023 Number of Days to Update: 84 Source: State Water Resources Control Board Telephone: 866-480-1028 Last EDR Contact: 09/06/2023 Next Scheduled EDR Contact: 12/18/2023 Data Release Frequency: Varies

#### WDR: Waste Discharge Requirements Listing

In general, the Waste Discharge Requirements (WDRs) Program (sometimes also referred to as the "Non Chapter 15 (Non 15) Program") regulates point discharges that are exempt pursuant to Subsection 20090 of Title 27 and not subject to the Federal Water Pollution Control Act. Exemptions from Title 27 may be granted for nine categories of discharges (e.g., sewage, wastewater, etc.) that meet, and continue to meet, the preconditions listed for each specific exemption. The scope of the WDRs Program also includes the discharge of wastes classified as inert, pursuant to section 20230 of Title 27.

Date of Government Version: 06/02/2023 Date Data Arrived at EDR: 06/02/2023 Date Made Active in Reports: 08/23/2023 Number of Days to Update: 82 Source: State Water Resources Control Board Telephone: 916-341-5810 Last EDR Contact: 09/06/2023 Next Scheduled EDR Contact: 12/18/2023 Data Release Frequency: Quarterly

### CIWQS: California Integrated Water Quality System

The California Integrated Water Quality System (CIWQS) is a computer system used by the State and Regional Water Quality Control Boards to track information about places of environmental interest, manage permits and other orders, track inspections, and manage violations and enforcement activities.

Date of Government Version: 08/28/2023 Date Data Arrived at EDR: 08/29/2023 Date Made Active in Reports: 11/13/2023 Number of Days to Update: 76 Source: State Water Resources Control Board Telephone: 866-794-4977 Last EDR Contact: 08/29/2023 Next Scheduled EDR Contact: 12/11/2023 Data Release Frequency: Varies

#### CERS: CalEPA Regulated Site Portal Data

The CalEPA Regulated Site Portal database combines data about environmentally regulated sites and facilities in California into a single database. It combines data from a variety of state and federal databases, and provides an overview of regulated activities across the spectrum of environmental programs for any given location in California. These activities include hazardous materials and waste, state and federal cleanups, impacted ground and surface waters, and toxic materials

Date of Government Version: 07/17/2023 Date Data Arrived at EDR: 07/18/2023 Date Made Active in Reports: 10/06/2023 Number of Days to Update: 80 Source: California Environmental Protection Agency Telephone: 916-323-2514 Last EDR Contact: 10/17/2023 Next Scheduled EDR Contact: 01/29/2024 Data Release Frequency: Varies

#### NON-CASE INFO: Non-Case Information Sites (GEOTRACKER) Non-Case Information sites

Date of Government Version: 06/05/2023 Date Data Arrived at EDR: 06/05/2023 Date Made Active in Reports: 08/28/2023 Number of Days to Update: 84

Source: State Water Resources Control Board Telephone: 866-480-1028 Last EDR Contact: 09/06/2023 Next Scheduled EDR Contact: 12/18/2023 Data Release Frequency: Varies

OTHER OIL GAS: Other Oil & Gas Projects Sites (GEOTRACKER) Other Oil & Gas Projects sites

Date of Government Version: 06/05/2023	Source: State Water Resources Control Board
Date Data Arrived at EDR: 06/05/2023	Telephone: 866-480-1028
Date Made Active in Reports: 08/28/2023	Last EDR Contact: 09/06/2023
Number of Days to Update: 84	Next Scheduled EDR Contact: 12/18/2023
	Data Release Frequency: Varies

PROD WATER PONDS: Produced Water Ponds Sites (GEOTRACKER) Produced water ponds sites

Date of Government Version: 06/05/2023
Date Data Arrived at EDR: 06/05/2023
Date Made Active in Reports: 08/28/2023
Number of Days to Update: 84

Source: State Water Resources Control Board Telephone: 866-480-1028 Last EDR Contact: 09/06/2023 Next Scheduled EDR Contact: 12/18/2023 Data Release Frequency: Varies

SAMPLING POINT: Sampling Point ? Public Sites (GEOTRACKER) Sampling point - public sites

Date of Government Version: 06/05/2023 Date Data Arrived at EDR: 06/05/2023 Date Made Active in Reports: 08/28/2023 Number of Days to Update: 84 Source: State Water Resources Control Board Telephone: 866-480-1028 Last EDR Contact: 09/06/2023 Next Scheduled EDR Contact: 12/18/2023 Data Release Frequency: Varies

### WELL STIM PROJ: Well Stimulation Project (GEOTRACKER)

Includes areas of groundwater monitoring plans, a depiction of the monitoring network, and the facilities, boundaries, and subsurface characteristics of the oilfield and the features (oil and gas wells, produced water ponds, UIC wells, water supply wells, etc?) being monitored

Date of Government Version: 06/05/2023 Date Data Arrived at EDR: 06/05/2023 Date Made Active in Reports: 08/28/2023 Number of Days to Update: 84 Source: State Water Resources Control Board Telephone: 866-480-1028 Last EDR Contact: 09/06/2023 Next Scheduled EDR Contact: 12/18/2023 Data Release Frequency: Varies

#### EDR HIGH RISK HISTORICAL RECORDS

#### EDR Exclusive Records

EDR MGP: EDR Proprietary Manufactured Gas Plants

The EDR Proprietary Manufactured Gas Plant Database includes records of coal gas plants (manufactured gas plants) compiled by EDR's researchers. Manufactured gas sites were used in the United States from the 1800's to 1950's to produce a gas that could be distributed and used as fuel. These plants used whale oil, rosin, coal, or a mixture of coal, oil, and water that also produced a significant amount of waste. Many of the byproducts of the gas production, such as coal tar (oily waste containing volatile and non-volatile chemicals), sludges, oils and other compounds are potentially hazardous to human health and the environment. The byproduct from this process was frequently disposed of directly at the plant site and can remain or spread slowly, serving as a continuous source of soil and groundwater contamination.

Date of Government Version: N/A Date Data Arrived at EDR: N/A Date Made Active in Reports: N/A Number of Days to Update: N/A Source: EDR, Inc. Telephone: N/A Last EDR Contact: N/A Next Scheduled EDR Contact: N/A Data Release Frequency: No Update Planned

#### EDR Hist Auto: EDR Exclusive Historical Auto Stations

EDR has searched selected national collections of business directories and has collected listings of potential gas station/filling station/service station sites that were available to EDR researchers. EDR's review was limited to those categories of sources that might, in EDR's opinion, include gas station/filling station/service station establishments. The categories reviewed included, but were not limited to gas, gas station, gasoline station, filling station, auto, automobile repair, auto service station, service station, etc. This database falls within a category of information EDR classifies as "High Risk Historical Records", or HRHR. EDR's HRHR effort presents unique and sometimes proprietary data about past sites and operations that typically create environmental concerns, but may not show up in current government records searches.

Date of Government Version: N/A Date Data Arrived at EDR: N/A Date Made Active in Reports: N/A Number of Days to Update: N/A Source: EDR, Inc. Telephone: N/A Last EDR Contact: N/A Next Scheduled EDR Contact: N/A Data Release Frequency: Varies

### EDR Hist Cleaner: EDR Exclusive Historical Cleaners

EDR has searched selected national collections of business directories and has collected listings of potential dry cleaner sites that were available to EDR researchers. EDR's review was limited to those categories of sources that might, in EDR's opinion, include dry cleaning establishments. The categories reviewed included, but were not limited to dry cleaners, cleaners, laundry, laundromat, cleaning/laundry, wash & dry etc. This database falls within a category of information EDR classifies as "High Risk Historical Records", or HRHR. EDR's HRHR effort presents unique and sometimes proprietary data about past sites and operations that typically create environmental concerns, but may not show up in current government records searches.

Date of Government Version: N/A Date Data Arrived at EDR: N/A Date Made Active in Reports: N/A Number of Days to Update: N/A Source: EDR, Inc. Telephone: N/A Last EDR Contact: N/A Next Scheduled EDR Contact: N/A Data Release Frequency: Varies

#### EDR RECOVERED GOVERNMENT ARCHIVES

## Exclusive Recovered Govt. Archives

RGA LF: Recovered Government Archive Solid Waste Facilities List

The EDR Recovered Government Archive Landfill database provides a list of landfills derived from historical databases and includes many records that no longer appear in current government lists. Compiled from Records formerly available from the Department of Resources Recycling and Recovery in California.

Date of Government Version: N/A Date Data Arrived at EDR: 07/01/2013 Date Made Active in Reports: 01/13/2014 Number of Days to Update: 196 Source: Department of Resources Recycling and Recovery Telephone: N/A Last EDR Contact: 06/01/2012 Next Scheduled EDR Contact: N/A Data Release Frequency: Varies

RGA LUST: Recovered Government Archive Leaking Underground Storage Tank

The EDR Recovered Government Archive Leaking Underground Storage Tank database provides a list of LUST incidents derived from historical databases and includes many records that no longer appear in current government lists. Compiled from Records formerly available from the State Water Resources Control Board in California.

Date of Government Version: N/A Date Data Arrived at EDR: 07/01/2013 Date Made Active in Reports: 12/30/2013 Number of Days to Update: 182 Source: State Water Resources Control Board Telephone: N/A Last EDR Contact: 06/01/2012 Next Scheduled EDR Contact: N/A Data Release Frequency: Varies

### COUNTY RECORDS

#### ALAMEDA COUNTY:

CS ALAMEDA: Contaminated Sites

A listing of contaminated sites overseen by the Toxic Release Program (oil and groundwater contamination from chemical releases and spills) and the Leaking Underground Storage Tank Program (soil and ground water contamination from leaking petroleum USTs).

Date of Government Version: 01/09/2019 Date Data Arrived at EDR: 01/11/2019 Date Made Active in Reports: 03/05/2019 Number of Days to Update: 53 Source: Alameda County Environmental Health Services Telephone: 510-567-6700 Last EDR Contact: 09/27/2023 Next Scheduled EDR Contact: 01/15/2024 Data Release Frequency: Semi-Annually

UST ALAMEDA: Underground Tanks

Underground storage tank sites located in Alameda county.

Date of Government Version: 06/27/2023	Source: Alameda County Environmental Health Services
Date Data Arrived at EDR: 06/28/2023	Telephone: 510-567-6700
Date Made Active in Reports: 09/14/2023	Last EDR Contact: 09/27/2023
Number of Days to Update: 78	Next Scheduled EDR Contact: 01/15/2024
	Data Release Frequency: Semi-Annually

AMADOR COUNTY:

CUPA AMADOR: CUPA Facility List Cupa Facility List

> Date of Government Version: 04/27/2023 Date Data Arrived at EDR: 04/27/2023 Date Made Active in Reports: 07/13/2023 Number of Days to Update: 77

BUTTE COUNTY:

CUPA BUTTE: CUPA Facility Listing Cupa facility list.

> Date of Government Version: 04/21/2017 Date Data Arrived at EDR: 04/25/2017 Date Made Active in Reports: 08/09/2017 Number of Days to Update: 106

Source: Amador County Environmental Health Telephone: 209-223-6439 Last EDR Contact: 10/25/2023 Next Scheduled EDR Contact: 02/12/2024 Data Release Frequency: Varies

Source: Public Health Department Telephone: 530-538-7149 Last EDR Contact: 09/27/2023 Next Scheduled EDR Contact: 01/15/2024 Data Release Frequency: No Update Planned

### CALVERAS COUNTY:

CUPA CALVERAS: CUPA Facility Listing Cupa Facility Listing

> Date of Government Version: 06/27/2023 Date Data Arrived at EDR: 06/28/2023 Date Made Active in Reports: 09/14/2023 Number of Days to Update: 78

Source: Calveras County Environmental Health Telephone: 209-754-6399 Last EDR Contact: 09/12/2023 Next Scheduled EDR Contact: 01/01/2024 Data Release Frequency: Quarterly

#### COLUSA COUNTY:

CUPA COLUSA: CUPA Facility List Cupa facility list.

> Date of Government Version: 04/06/2020 Date Data Arrived at EDR: 04/23/2020 Date Made Active in Reports: 07/10/2020 Number of Days to Update: 78

Source: Health & Human Services Telephone: 530-458-0396 Last EDR Contact: 10/25/2023 Next Scheduled EDR Contact: 02/12/2024 Data Release Frequency: Semi-Annually

#### CONTRA COSTA COUNTY:

SL CONTRA COSTA: Site List

List includes sites from the underground tank, hazardous waste generator and business plan/2185 programs.

Date of Government Version: 07/05/2023 Date Data Arrived at EDR: 07/20/2023 Date Made Active in Reports: 10/05/2023 Number of Days to Update: 77 Source: Contra Costa Health Services Department Telephone: 925-646-2286 Last EDR Contact: 10/20/2023 Next Scheduled EDR Contact: 02/05/2024 Data Release Frequency: Semi-Annually

DEL NORTE COUNTY:

### CUPA DEL NORTE: CUPA Facility List Cupa Facility list

Date of Government Version: 08/02/2023 Date Data Arrived at EDR: 08/03/2023 Date Made Active in Reports: 10/19/2023 Number of Days to Update: 77 Source: Del Norte County Environmental Health Division Telephone: 707-465-0426 Last EDR Contact: 10/20/2023 Next Scheduled EDR Contact: 02/05/2024 Data Release Frequency: Varies

#### EL DORADO COUNTY:

CUPA EL DORADO: CUPA Facility List CUPA facility list.

> Date of Government Version: 08/08/2022 Date Data Arrived at EDR: 08/09/2022 Date Made Active in Reports: 09/01/2022 Number of Days to Update: 23

Source: El Dorado County Environmental Management Department Telephone: 530-621-6623 Last EDR Contact: 10/20/2023 Next Scheduled EDR Contact: 02/05/2024 Data Release Frequency: Varies

### FRESNO COUNTY:

#### CUPA FRESNO: CUPA Resources List

Certified Unified Program Agency. CUPA's are responsible for implementing a unified hazardous materials and hazardous waste management regulatory program. The agency provides oversight of businesses that deal with hazardous materials, operate underground storage tanks or aboveground storage tanks.

Date of Government Version: 06/28/2021 Date Data Arrived at EDR: 12/21/2021 Date Made Active in Reports: 03/03/2022 Number of Days to Update: 72 Source: Dept. of Community Health Telephone: 559-445-3271 Last EDR Contact: 09/28/2023 Next Scheduled EDR Contact: 01/08/2024 Data Release Frequency: Semi-Annually

## GLENN COUNTY:

CUPA GLENN: CUPA Facility List Cupa facility list

> Date of Government Version: 01/22/2018 Date Data Arrived at EDR: 01/24/2018 Date Made Active in Reports: 03/14/2018 Number of Days to Update: 49

Source: Glenn County Air Pollution Control District Telephone: 830-934-6500 Last EDR Contact: 10/10/2023 Next Scheduled EDR Contact: 01/29/2024 Data Release Frequency: No Update Planned

#### HUMBOLDT COUNTY:

CUPA HUMBOLDT: CUPA Facility List CUPA facility list.

> Date of Government Version: 08/12/2021 Date Data Arrived at EDR: 08/12/2021 Date Made Active in Reports: 11/08/2021 Number of Days to Update: 88

Source: Humboldt County Environmental Health Telephone: N/A Last EDR Contact: 11/08/2023 Next Scheduled EDR Contact: 02/26/2024 Data Release Frequency: Semi-Annually

#### IMPERIAL COUNTY:

CUPA IMPERIAL: CUPA Facility List Cupa facility list.

> Date of Government Version: 07/11/2023 Date Data Arrived at EDR: 07/12/2023 Date Made Active in Reports: 09/26/2023 Number of Days to Update: 76

Source: San Diego Border Field Office Telephone: 760-339-2777 Last EDR Contact: 10/10/2023 Next Scheduled EDR Contact: 01/29/2024 Data Release Frequency: Varies

#### INYO COUNTY:

CUPA INYO: CUPA Facility List Cupa facility list.

> Date of Government Version: 04/02/2018 Date Data Arrived at EDR: 04/03/2018 Date Made Active in Reports: 06/14/2018 Number of Days to Update: 72

Source: Inyo County Environmental Health Services Telephone: 760-878-0238 Last EDR Contact: 11/08/2023 Next Scheduled EDR Contact: 02/26/2024 Data Release Frequency: Varies

### KERN COUNTY:

CUPA KERN: CUPA Facility List

A listing of sites included in the Kern County Hazardous Material Business Plan.

Date of Government Version: 07/26/2023 Date Data Arrived at EDR: 07/27/2023 Date Made Active in Reports: 08/09/2023 Number of Days to Update: 13 Source: Kern County Public Health Telephone: 661-321-3000 Last EDR Contact: 10/25/2023 Next Scheduled EDR Contact: 02/12/2024 Data Release Frequency: Varies

UST KERN: Underground Storage Tank Sites & Tank Listing Kern County Sites and Tanks Listing.

Date of Government Version: 07/26/2023 Date Data Arrived at EDR: 07/27/2023 Date Made Active in Reports: 08/03/2023 Number of Days to Update: 7 Source: Kern County Environment Health Services Department Telephone: 661-862-8700 Last EDR Contact: 10/25/2023 Next Scheduled EDR Contact: 02/12/2024 Data Release Frequency: Quarterly

### KINGS COUNTY:

#### CUPA KINGS: CUPA Facility List

A listing of sites included in the county's Certified Unified Program Agency database. California's Secretary for Environmental Protection established the unified hazardous materials and hazardous waste regulatory program as required by chapter 6.11 of the California Health and Safety Code. The Unified Program consolidates the administration, permits, inspections, and enforcement activities.

Date of Government Version: 12/03/2020 Date Data Arrived at EDR: 01/26/2021 Date Made Active in Reports: 04/14/2021 Number of Days to Update: 78 Source: Kings County Department of Public Health Telephone: 559-584-1411 Last EDR Contact: 11/08/2023 Next Scheduled EDR Contact: 02/26/2024 Data Release Frequency: Varies

LAKE COUNTY:

### CUPA LAKE: CUPA Facility List Cupa facility list

Date of Government Version: 10/27/2023 Date Data Arrived at EDR: 11/01/2023 Date Made Active in Reports: 11/21/2023 Number of Days to Update: 20 Source: Lake County Environmental Health Telephone: 707-263-1164 Last EDR Contact: 10/04/2023 Next Scheduled EDR Contact: 01/22/2024 Data Release Frequency: Varies

### LASSEN COUNTY:

CUPA LASSEN: CUPA Facility List Cupa facility list

> Date of Government Version: 07/31/2020 Date Data Arrived at EDR: 08/21/2020 Date Made Active in Reports: 11/09/2020 Number of Days to Update: 80

Source: Lassen County Environmental Health Telephone: 530-251-8528 Last EDR Contact: 10/10/2023 Next Scheduled EDR Contact: 01/29/2024 Data Release Frequency: Varies

### LOS ANGELES COUNTY:

#### AOCONCERN: Key Areas of Concerns in Los Angeles County

San Gabriel Valley areas where VOC contamination is at or above the MCL as designated by region 9 EPA office. Date of Government Version: 3/30/2009 Exide Site area is a cleanup plan of lead-impacted soil surrounding the former Exide Facility as designated by the DTSC. Date of Government Version: 7/17/2017

Date of Government Version: 03/30/2009 Date Data Arrived at EDR: 03/31/2009 Date Made Active in Reports: 10/23/2009 Number of Days to Update: 206 Source: N/A Telephone: N/A Last EDR Contact: 09/07/2023 Next Scheduled EDR Contact: 12/25/2023 Data Release Frequency: No Update Planned

HMS LOS ANGELES: HMS: Street Number List Industrial Waste and Underground Storage Tank Sites.

Date of Government Version: 06/21/2023 Date Data Arrived at EDR: 06/28/2023 Date Made Active in Reports: 09/14/2023 Number of Days to Update: 78 Source: Department of Public Works Telephone: 626-458-3517 Last EDR Contact: 09/27/2023 Next Scheduled EDR Contact: 01/15/2024 Data Release Frequency: Semi-Annually

LF LOS ANGELES: List of Solid Waste Facilities Solid Waste Facilities in Los Angeles County.

> Date of Government Version: 07/10/2023 Date Data Arrived at EDR: 07/10/2023 Date Made Active in Reports: 09/27/2023 Number of Days to Update: 79

Source: La County Department of Public Works Telephone: 818-458-5185 Last EDR Contact: 10/09/2023 Next Scheduled EDR Contact: 01/22/2024 Data Release Frequency: Varies

LF LOS ANGELES CITY: City of Los Angeles Landfills Landfills owned and maintained by the City of Los Angeles.

Date of Government Version: 12/31/2022	Source: Engineering & Construction Division
Date Data Arrived at EDR: 01/12/2023	Telephone: 213-473-7869
Date Made Active in Reports: 03/29/2023	Last EDR Contact: 10/04/2023
Number of Days to Update: 76	Next Scheduled EDR Contact: 01/22/2024
	Data Release Frequency: Varies

#### LOS ANGELES AST: Active & Inactive AST Inventory

A listing of active & inactive above ground petroleum storage tank site locations, located in the City of Los Angeles.

Date of Government Version: 06/01/2019 Date Data Arrived at EDR: 06/25/2019 Date Made Active in Reports: 08/22/2019 Number of Days to Update: 58 Source: Los Angeles Fire Department Telephone: 213-978-3800 Last EDR Contact: 09/19/2023 Next Scheduled EDR Contact: 01/01/2024 Data Release Frequency: Varies

#### LOS ANGELES CO LF METHANE: Methane Producing Landfills

This data was created on April 30, 2012 to represent known disposal sites in Los Angeles County that may produce and emanate methane gas. The shapefile contains disposal sites within Los Angeles County that once accepted degradable refuse material. Information used to create this data was extracted from a landfill survey performed by County Engineers (Major Waste System Map, 1973) as well as historical records from CalRecycle, Regional Water Quality Control Board, and Los Angeles County Department of Public Health

Date of Government Version: 04/13/2023	Source: Los Angeles County Department of Public Works
Date Data Arrived at EDR: 07/13/2023	Telephone: 626-458-6973
Date Made Active in Reports: 09/27/2023	Last EDR Contact: 10/04/2023
Number of Days to Update: 76	Next Scheduled EDR Contact: 01/22/2024
	Data Release Frequency: No Update Planned

LOS ANGELES HM: Active & Inactive Hazardous Materials Inventory

A listing of active & inactive hazardous materials facility locations, located in the City of Los Angeles.

Date of Government Version: 06/20/2023	Source: Los Angeles Fire Department
Date Data Arrived at EDR: 06/22/2023	Telephone: 213-978-3800
Date Made Active in Reports: 08/09/2023	Last EDR Contact: 09/20/2023
Number of Days to Update: 48	Next Scheduled EDR Contact: 01/01/2024
	Data Release Frequency: Varies

### LOS ANGELES UST: Active & Inactive UST Inventory

A listing of active & inactive underground storage tank site locations and underground storage tank historical sites, located in the City of Los Angeles.

Date of Government Version: 06/20/2023 Date Data Arrived at EDR: 06/22/2023 Date Made Active in Reports: 09/12/2023 Number of Days to Update: 82 Source: Los Angeles Fire Department Telephone: 213-978-3800 Last EDR Contact: 09/20/2023 Next Scheduled EDR Contact: 01/01/2024 Data Release Frequency: Varies

### SITE MIT LOS ANGELES: Site Mitigation List

Industrial sites that have had some sort of spill or complaint.

Date of Government Version: 03/02/2023	Source: Community H
Date Data Arrived at EDR: 04/18/2023	Telephone: 323-890-7
Date Made Active in Reports: 07/07/2023	Last EDR Contact: 10/
Number of Days to Update: 80	Next Scheduled EDR C
	Data Dalagaa Fraguan

Source: Community Health Services Telephone: 323-890-7806 Last EDR Contact: 10/17/2023 Next Scheduled EDR Contact: 01/29/2024 Data Release Frequency: Annually

### UST EL SEGUNDO: City of El Segundo Underground Storage Tank Underground storage tank sites located in El Segundo city.

Date of Government Version: 01/21/2017	Source: City of El Segundo Fire Department
Date Data Arrived at EDR: 04/19/2017	Telephone: 310-524-2236
Date Made Active in Reports: 05/10/2017	Last EDR Contact: 10/04/2023
Number of Days to Update: 21	Next Scheduled EDR Contact: 01/22/2024
	Data Release Frequency: No Update Planned

UST LONG BEACH: City of Long Beach Underground Storage Tank Underground storage tank sites located in the city of Long Beach.

Date of Government Version: 04/22/2019 Date Data Arrived at EDR: 04/23/2019 Date Made Active in Reports: 06/27/2019 Number of Days to Update: 65 Source: City of Long Beach Fire Department Telephone: 562-570-2563 Last EDR Contact: 10/10/2023 Next Scheduled EDR Contact: 01/29/2024 Data Release Frequency: Varies

UST TORRANCE: City of Torrance Underground Storage Tank Underground storage tank sites located in the city of Torrance.

Date of Government Version: 04/12/2023	Source: City of Torrance Fire Department
Date Data Arrived at EDR: 05/02/2023	Telephone: 310-618-2973
Date Made Active in Reports: 06/13/2023	Last EDR Contact: 10/10/2023
Number of Days to Update: 42	Next Scheduled EDR Contact: 01/29/2024
	Data Release Frequency: Semi-Annually

### MADERA COUNTY:

#### CUPA MADERA: CUPA Facility List

A listing of sites included in the county's Certified Unified Program Agency database. California's Secretary for Environmental Protection established the unified hazardous materials and hazardous waste regulatory program as required by chapter 6.11 of the California Health and Safety Code. The Unified Program consolidates the administration, permits, inspections, and enforcement activities.

Date of Government Version: 08/10/2020 Date Data Arrived at EDR: 08/12/2020 Date Made Active in Reports: 10/23/2020 Number of Days to Update: 72 Source: Madera County Environmental Health Telephone: 559-675-7823 Last EDR Contact: 11/08/2023 Next Scheduled EDR Contact: 02/26/2024 Data Release Frequency: Varies

#### MARIN COUNTY:

UST MARIN: Underground Storage Tank Sites Currently permitted USTs in Marin County.

> Date of Government Version: 09/26/2018 Date Data Arrived at EDR: 10/04/2018 Date Made Active in Reports: 11/02/2018 Number of Days to Update: 29

Source: Public Works Department Waste Management Telephone: 415-473-6647 Last EDR Contact: 09/21/2023 Next Scheduled EDR Contact: 01/08/2024 Data Release Frequency: Semi-Annually

#### MENDOCINO COUNTY:

UST MENDOCINO: Mendocino County UST Database A listing of underground storage tank locations in Mendocino County.

Date of Government Version: 09/22/2021 Date Data Arrived at EDR: 11/18/2021 Date Made Active in Reports: 11/22/2021 Number of Days to Update: 4

Source: Department of Public Health Telephone: 707-463-4466 Last EDR Contact: 11/13/2023 Next Scheduled EDR Contact: 03/04/2024 Data Release Frequency: Annually

MERCED COUNTY:

### CUPA MERCED: CUPA Facility List CUPA facility list.

Date of Government Version: 07/25/2023 Date Data Arrived at EDR: 08/03/2023 Date Made Active in Reports: 10/19/2023 Number of Days to Update: 77 Source: Merced County Environmental Health Telephone: 209-381-1094 Last EDR Contact: 11/08/2023 Next Scheduled EDR Contact: 02/26/2024 Data Release Frequency: Varies

#### MONO COUNTY:

CUPA MONO: CUPA Facility List CUPA Facility List

> Date of Government Version: 02/22/2021 Date Data Arrived at EDR: 03/02/2021 Date Made Active in Reports: 05/19/2021 Number of Days to Update: 78

Source: Mono County Health Department Telephone: 760-932-5580 Last EDR Contact: 11/13/2023 Next Scheduled EDR Contact: 03/04/2024 Data Release Frequency: Varies

## MONTEREY COUNTY:

CUPA MONTEREY: CUPA Facility Listing CUPA Program listing from the Environmental Health Division.

Date of Government Version: 10/04/2021 Date Data Arrived at EDR: 10/06/2021 Date Made Active in Reports: 12/29/2021 Number of Days to Update: 84

Source: Monterey County Health Department Telephone: 831-796-1297 Last EDR Contact: 11/02/2023 Next Scheduled EDR Contact: 01/08/2024 Data Release Frequency: Varies

#### NAPA COUNTY:

LUST NAPA: Sites With Reported Contamination

A listing of leaking underground storage tank sites located in Napa county.

Date of Government Version: 01/09/2017 Date Data Arrived at EDR: 01/11/2017 Date Made Active in Reports: 03/02/2017 Number of Days to Update: 50 Source: Napa County Department of Environmental Management Telephone: 707-253-4269 Last EDR Contact: 11/13/2023 Next Scheduled EDR Contact: 03/04/2024 Data Release Frequency: No Update Planned

UST NAPA: Closed and Operating Underground Storage Tank Sites Underground storage tank sites located in Napa county.

Date Data Arrived at EDR: 09/09/2019 Telephone: 707-253-4269	
Date Made Active in Reports: 10/31/2019 Last EDR Contact: 11/13/2023	
Number of Days to Update: 52 Next Scheduled EDR Contact: 03/04/2024	
Data Release Frequency: No Update Planned	

NEVADA COUNTY:

CUPA NEVADA: CUPA Facility List CUPA facility list.

Date of Government Version: 07/21/2023 Date Data Arrived at EDR: 07/25/2023 Date Made Active in Reports: 10/11/2023 Number of Days to Update: 78 Source: Community Development Agency Telephone: 530-265-1467 Last EDR Contact: 10/20/2023 Next Scheduled EDR Contact: 02/05/2024 Data Release Frequency: Varies

## ORANGE COUNTY:

IND\_SITE ORANGE: List of Industrial Site Cleanups Petroleum and non-petroleum spills.

> Date of Government Version: 05/15/2023 Date Data Arrived at EDR: 07/31/2023 Date Made Active in Reports: 08/09/2023 Number of Days to Update: 9

Source: Health Care Agency Telephone: 714-834-3446 Last EDR Contact: 11/01/2023 Next Scheduled EDR Contact: 02/12/2024 Data Release Frequency: Annually

LUST ORANGE: List of Underground Storage Tank Cleanups Orange County Underground Storage Tank Cleanups (LUST).

Source: Health Care Agency
Telephone: 714-834-3446
Last EDR Contact: 11/01/2023
Next Scheduled EDR Contact: 02/12/2024
Data Release Frequency: Quarterly

#### UST ORANGE: List of Underground Storage Tank Facilities Orange County Underground Storage Tank Facilities (UST).

Date of Government Version: 04/01/2023 Date Data Arrived at EDR: 05/18/2023 Date Made Active in Reports: 06/14/2023 Number of Days to Update: 27 Source: Health Care Agency Telephone: 714-834-3446 Last EDR Contact: 11/01/2023 Next Scheduled EDR Contact: 02/12/2024 Data Release Frequency: Quarterly

### PLACER COUNTY:

MS PLACER: Master List of Facilities List includes aboveground tanks, underground tanks and cleanup sites.

Date of Government Version: 11/09/2023 Date Data Arrived at EDR: 11/09/2023 Date Made Active in Reports: 11/21/2023 Number of Days to Update: 12 Source: Placer County Health and Human Services Telephone: 530-745-2363 Last EDR Contact: 11/01/2023 Next Scheduled EDR Contact: 03/11/2024 Data Release Frequency: Semi-Annually

#### PLUMAS COUNTY:

CUPA PLUMAS: CUPA Facility List Plumas County CUPA Program facilities.

> Date of Government Version: 03/31/2019 Date Data Arrived at EDR: 04/23/2019 Date Made Active in Reports: 06/26/2019 Number of Days to Update: 64

Source: Plumas County Environmental Health Telephone: 530-283-6355 Last EDR Contact: 10/10/2023 Next Scheduled EDR Contact: 01/29/2024 Data Release Frequency: Varies

#### **RIVERSIDE COUNTY:**

LUST RIVERSIDE: Listing of Underground Tank Cleanup Sites Riverside County Underground Storage Tank Cleanup Sites (LUST).	
Date of Government Version: 07/10/2023 Date Data Arrived at EDR: 07/11/2023 Date Made Active in Reports: 09/26/2023 Number of Days to Update: 77	Source: Department of Environmental Health Telephone: 951-358-5055 Last EDR Contact: 09/07/2023 Next Scheduled EDR Contact: 12/25/2023 Data Release Frequency: Quarterly
UST RIVERSIDE: Underground Storage Tank Tar Underground storage tank sites located in Riv	
Date of Government Version: 07/10/2023 Date Data Arrived at EDR: 07/11/2023 Date Made Active in Reports: 09/26/2023 Number of Days to Update: 77	Source: Department of Environmental Health Telephone: 951-358-5055 Last EDR Contact: 09/07/2023 Next Scheduled EDR Contact: 12/25/2023 Data Release Frequency: Quarterly
SACRAMENTO COUNTY:	
CS SACRAMENTO: Toxic Site Clean-Up List List of sites where unauthorized releases of p	otentially hazardous materials have occurred.
Date of Government Version: 11/07/2022 Date Data Arrived at EDR: 12/21/2022 Date Made Active in Reports: 03/16/2023 Number of Days to Update: 85	Source: Sacramento County Environmental Management Telephone: 916-875-8406 Last EDR Contact: 09/25/2023 Next Scheduled EDR Contact: 01/08/2024 Data Release Frequency: Quarterly
ML SACRAMENTO: Master Hazardous Materials Any business that has hazardous materials o waste generators.	Facility List n site - hazardous material storage sites, underground storage tanks,
Date of Government Version: 11/07/2022 Date Data Arrived at EDR: 12/09/2022 Date Made Active in Reports: 03/01/2023 Number of Days to Update: 82	Source: Sacramento County Environmental Management Telephone: 916-875-8406 Last EDR Contact: 09/25/2023 Next Scheduled EDR Contact: 01/08/2024 Data Release Frequency: Quarterly
SAN BENITO COUNTY:	
CUPA SAN BENITO: CUPA Facility List Cupa facility list	
Date of Government Version: 05/02/2023 Date Data Arrived at EDR: 05/04/2023 Date Made Active in Reports: 07/25/2023 Number of Days to Undate: 82	Source: San Benito County Environmental Health Telephone: N/A Last EDR Contact: 10/18/2023 Next Scheduled EDR Contact: 02/12/2024

### SAN BERNARDINO COUNTY:

PERMITS SAN BERNARDINO: Hazardous Material Permits

Number of Days to Update: 82

This listing includes underground storage tanks, medical waste handlers/generators, hazardous materials handlers, hazardous waste generators, and waste oil generators/handlers.

Next Scheduled EDR Contact: 02/12/2024 Data Release Frequency: Varies

Date of Government Version: 08/15/2023 Date Data Arrived at EDR: 08/16/2023 Date Made Active in Reports: 11/01/2023 Number of Days to Update: 77 Source: San Bernardino County Fire Department Hazardous Materials Division Telephone: 909-387-3041 Last EDR Contact: 10/26/2023 Next Scheduled EDR Contact: 02/12/2024 Data Release Frequency: Quarterly

### SAN DIEGO COUNTY:

HMMD SAN DIEGO: Hazardous Materials Management Division Database

The database includes: HE58 - This report contains the business name, site address, business phone number, establishment 'H' permit number, type of permit, and the business status. HE17 - In addition to providing the same information provided in the HE58 listing, HE17 provides inspection dates, violations received by the establishment, hazardous waste generated, the quantity, method of storage, treatment/disposal of waste and the hauler, and information on underground storage tanks. Unauthorized Release List - Includes a summary of environmental contamination cases in San Diego County (underground tank cases, non-tank cases, groundwater contamination, and soil contamination are included.)

Date of Government Version: 08/28/2023	Source: Hazardous Materials Management Division
Date Data Arrived at EDR: 08/29/2023	Telephone: 619-338-2268
Date Made Active in Reports: 11/13/2023	Last EDR Contact: 08/29/2023
Number of Days to Update: 76	Next Scheduled EDR Contact: 12/11/2023
	Data Release Frequency: Quarterly

LF SAN DIEGO: Solid Waste Facilities San Diego County Solid Waste Facilities.

> Date of Government Version: 04/04/2023 Date Data Arrived at EDR: 04/05/2023 Date Made Active in Reports: 06/27/2023 Number of Days to Update: 83

Source: Department of Health Services Telephone: 619-338-2209 Last EDR Contact: 10/10/2023 Next Scheduled EDR Contact: 01/29/2024 Data Release Frequency: Varies

#### SAN DIEGO CO LOP: Local Oversight Program Listing

A listing of all LOP release sites that are or were under the County of San Diego's jurisdiction. Included are closed or transferred cases, open cases, and cases that did not have a case type indicated. The cases without a case type are mostly complaints; however, some of them could be LOP cases.

Date of Government Version: 07/22/2021 Date Data Arrived at EDR: 10/19/2021 Date Made Active in Reports: 01/13/2022 Number of Days to Update: 86 Source: Department of Environmental Health Telephone: 858-505-6874 Last EDR Contact: 10/10/2023 Next Scheduled EDR Contact: 01/29/2024 Data Release Frequency: Varies

#### SAN DIEGO CO SAM: Environmental Case Listing

The listing contains all underground tank release cases and projects pertaining to properties contaminated with hazardous substances that are actively under review by the Site Assessment and Mitigation Program.

Date of Government Version: 03/23/2010 Date Data Arrived at EDR: 06/15/2010 Date Made Active in Reports: 07/09/2010 Number of Days to Update: 24 Source: San Diego County Department of Environmental Health Telephone: 619-338-2371 Last EDR Contact: 11/21/2023 Next Scheduled EDR Contact: 03/11/2024 Data Release Frequency: No Update Planned

#### SAN FRANCISCO COUNTY:

CUPA SAN FRANCISCO CO: CUPA Facility Listing Cupa facilities

Date of Government Version: 08/04/2023
Date Data Arrived at EDR: 08/08/2023
Date Made Active in Reports: 10/26/2023
Number of Days to Update: 79

Source: San Francisco County Department of Environmental Health Telephone: 415-252-3896 Last EDR Contact: 10/25/2023 Next Scheduled EDR Contact: 02/12/2024 Data Release Frequency: Varies

LUST SAN FRANCISCO: Local Oversite Facilities

A listing of leaking underground storage tank sites located in San Francisco county.

Date of Government Version: 09/19/2008	Source: Department Of Public Health San Francisco County
Date Data Arrived at EDR: 09/19/2008	Telephone: 415-252-3920
Date Made Active in Reports: 09/29/2008	Last EDR Contact: 10/25/2023
Number of Days to Update: 10	Next Scheduled EDR Contact: 02/12/2024
	Data Release Frequency: No Update Planned

UST SAN FRANCISCO: Underground Storage Tank Information Underground storage tank sites located in San Francisco county.

Date of Government Version: 08/04/2023Source: DepDate Data Arrived at EDR: 08/08/2023Telephone: 4Date Made Active in Reports: 10/25/2023Last EDR CoNumber of Days to Update: 78Next SchedulDate Data ControlDescription

Source: Department of Public Health Telephone: 415-252-3920 Last EDR Contact: 10/25/2023 Next Scheduled EDR Contact: 02/12/2024 Data Release Frequency: Quarterly

#### SAN FRANCISO COUNTY:

#### SAN FRANCISCO MAHER: Maher Ordinance Property Listing a listing of properties that fall within a Maher Ordinance, for all of San Francisco

Date of Government Version: 07/17/2023 Date Data Arrived at EDR: 07/18/2023 Date Made Active in Reports: 10/05/2023 Number of Days to Update: 79

Source: San Francisco Planning Telephone: 628-652-7483 Last EDR Contact: 10/17/2023 Next Scheduled EDR Contact: 01/29/2024 Data Release Frequency: Varies

#### SAN JOAQUIN COUNTY:

UST SAN JOAQUIN: San Joaquin Co. UST

A listing of underground storage tank locations in San Joaquin county.

Date of Government Version: 06/22/2018	
Date Data Arrived at EDR: 06/26/2018	
Date Made Active in Reports: 07/11/2018	
Number of Days to Update: 15	

Source: Environmental Health Department Telephone: N/A Last EDR Contact: 09/07/2023 Next Scheduled EDR Contact: 12/25/2023 Data Release Frequency: Semi-Annually

#### SAN LUIS OBISPO COUNTY:

CUPA SAN LUIS OBISPO: CUPA Facility List Cupa Facility List.

> Date of Government Version: 08/09/2023 Date Data Arrived at EDR: 08/10/2023 Date Made Active in Reports: 10/27/2023 Number of Days to Update: 78

Source: San Luis Obispo County Public Health Department Telephone: 805-781-5596 Last EDR Contact: 11/08/2023 Next Scheduled EDR Contact: 02/26/2024 Data Release Frequency: Varies

#### SAN MATEO COUNTY:

#### BI SAN MATEO: Business Inventory

List includes Hazardous Materials Business Plan, hazardous waste generators, and underground storage tanks.

Date of Government Version: 02/20/2020 Date Data Arrived at EDR: 02/20/2020 Date Made Active in Reports: 04/24/2020 Number of Days to Update: 64 Source: San Mateo County Environmental Health Services Division Telephone: 650-363-1921 Last EDR Contact: 09/08/2023 Next Scheduled EDR Contact: 12/18/2023 Data Release Frequency: Annually

LUST SAN MATEO: Fuel Leak List

A listing of leaking underground storage tank sites located in San Mateo county.

Source: San Mateo County Environmental Health Services Division
Telephone: 650-363-1921
Last EDR Contact: 08/29/2023
Next Scheduled EDR Contact: 12/18/2023
Data Release Frequency: Semi-Annually

### SANTA BARBARA COUNTY:

CUPA SANTA BARBARA: CUPA Facility Listing

CUPA Program Listing from the Environmental Health Services division.

Date of Government Version: 09/08/2011	Source: Santa Barbara County Public Health Department
Date Data Arrived at EDR: 09/09/2011	Telephone: 805-686-8167
Date Made Active in Reports: 10/07/2011	Last EDR Contact: 11/08/2023
Number of Days to Update: 28	Next Scheduled EDR Contact: 02/26/2024
	Data Release Frequency: No Update Planned

#### SANTA CLARA COUNTY:

CUPA SANTA CLARA: Cupa Facility List Cupa facility list

Date of Government Version: 11/07/2023	Source: Department of Environmental Health
Date Data Arrived at EDR: 11/08/2023	Telephone: 408-918-1973
Date Made Active in Reports: 11/16/2023	Last EDR Contact: 10/31/2023
Number of Days to Update: 8	Next Scheduled EDR Contact: 02/26/2024
	Data Release Frequency: Varies

HIST LUST SANTA CLARA: HIST LUST - Fuel Leak Site Activity Report

A listing of open and closed leaking underground storage tanks. This listing is no longer updated by the county. Leaking underground storage tanks are now handled by the Department of Environmental Health.

Date of Government Version: 03/29/2005 Date Data Arrived at EDR: 03/30/2005 Date Made Active in Reports: 04/21/2005 Number of Days to Update: 22 Source: Santa Clara Valley Water District Telephone: 408-265-2600 Last EDR Contact: 03/23/2009 Next Scheduled EDR Contact: 06/22/2009 Data Release Frequency: No Update Planned

### LUST SANTA CLARA: LOP Listing

A listing of leaking underground storage tanks located in Santa Clara county.

Date of Government Version: 03/03/2014 Date Data Arrived at EDR: 03/05/2014 Date Made Active in Reports: 03/18/2014 Number of Days to Update: 13 Source: Department of Environmental Health Telephone: 408-918-3417 Last EDR Contact: 11/13/2023 Next Scheduled EDR Contact: 03/04/2024 Data Release Frequency: No Update Planned

SANTA CRUZ COUNTY:

CUPA SANTA CRUZ: CUPA Facility List CUPA facility listing.

Date of Government Version: 01/21/2017 Date Data Arrived at EDR: 02/22/2017 Date Made Active in Reports: 05/23/2017 Number of Days to Update: 90 Source: Santa Cruz County Environmental Health Telephone: 831-464-2761 Last EDR Contact: 11/08/2023 Next Scheduled EDR Contact: 02/26/2024 Data Release Frequency: Varies

#### SHASTA COUNTY:

CUPA SHASTA: CUPA Facility List Cupa Facility List.

> Date of Government Version: 06/15/2017 Date Data Arrived at EDR: 06/19/2017 Date Made Active in Reports: 08/09/2017 Number of Days to Update: 51

Source: Shasta County Department of Resource Management Telephone: 530-225-5789 Last EDR Contact: 11/08/2023 Next Scheduled EDR Contact: 02/26/2024 Data Release Frequency: Varies

### SOLANO COUNTY:

LUST SOLANO: Leaking Underground Storage Tanks

A listing of leaking underground storage tank sites located in Solano county.

Date of Government Version: 06/04/2019 Date Data Arrived at EDR: 06/06/2019 Date Made Active in Reports: 08/13/2019 Number of Days to Update: 68 Source: Solano County Department of Environmental Management Telephone: 707-784-6770 Last EDR Contact: 11/21/2023 Next Scheduled EDR Contact: 03/11/2024 Data Release Frequency: Quarterly

#### UST SOLANO: Underground Storage Tanks

Underground storage tank sites located in Solano county.

Date of Government Version: 09/15/2021Source: Solano County Department of Environmental ManagementDate Data Arrived at EDR: 09/16/2021Telephone: 707-784-6770Date Made Active in Reports: 12/09/2021Last EDR Contact: 11/21/2023Number of Days to Update: 84Next Scheduled EDR Contact: 03/11/2024Data Release Frequency: Quarterly

### SONOMA COUNTY:

CUPA SONOMA: Cupa Facility List Cupa Facility list

> Date of Government Version: 07/02/2021 Date Data Arrived at EDR: 07/06/2021 Date Made Active in Reports: 07/14/2021 Number of Days to Update: 8

Source: County of Sonoma Fire & Emergency Services Department Telephone: 707-565-1174 Last EDR Contact: 09/12/2023 Next Scheduled EDR Contact: 01/01/2024 Data Release Frequency: Varies

## LUST SONOMA: Leaking Underground Storage Tank Sites

A listing of leaking underground storage tank sites located in Sonoma county.

Date of Government Version: 06/30/2021 Date Data Arrived at EDR: 06/30/2021 Date Made Active in Reports: 09/24/2021 Number of Days to Update: 86 Source: Department of Health Services Telephone: 707-565-6565 Last EDR Contact: 09/12/2023 Next Scheduled EDR Contact: 01/01/2024 Data Release Frequency: Quarterly

STANISLAUS COUNTY:

### CUPA STANISLAUS: CUPA Facility List Cupa facility list

Date of Government Version: 02/08/2022 Date Data Arrived at EDR: 02/10/2022 Date Made Active in Reports: 05/04/2022 Number of Days to Update: 83 Source: Stanislaus County Department of Ennvironmental Protection Telephone: 209-525-6751 Last EDR Contact: 10/04/2023 Next Scheduled EDR Contact: 01/22/2024 Data Release Frequency: Varies

#### SUTTER COUNTY:

UST SUTTER: Underground Storage Tanks Underground storage tank sites located in Sutter county.

Date of Government Version: 08/03/2023 Date Data Arrived at EDR: 08/24/2023 Date Made Active in Reports: 09/12/2023 Number of Days to Update: 19 Source: Sutter County Environmental Health Services Telephone: 530-822-7500 Last EDR Contact: 11/21/2023 Next Scheduled EDR Contact: 03/11/2024 Data Release Frequency: Semi-Annually

### TEHAMA COUNTY:

CUPA TEHAMA: CUPA Facility List Cupa facilities

> Date of Government Version: 08/01/2023 Date Data Arrived at EDR: 08/02/2023 Date Made Active in Reports: 10/19/2023 Number of Days to Update: 78

Source: Tehama County Department of Environmental Health Telephone: 530-527-8020 Last EDR Contact: 11/08/2023 Next Scheduled EDR Contact: 02/12/2024 Data Release Frequency: Varies

#### TRINITY COUNTY:

CUPA TRINITY: CUPA Facility List Cupa facility list

> Date of Government Version: 07/11/2023 Date Data Arrived at EDR: 07/12/2023 Date Made Active in Reports: 09/26/2023 Number of Days to Update: 76

Source: Department of Toxic Substances Control Telephone: 760-352-0381 Last EDR Contact: 10/10/2023 Next Scheduled EDR Contact: 01/29/2024 Data Release Frequency: Varies

#### TULARE COUNTY:

CUPA TULARE: CUPA Facility List Cupa program facilities

> Date of Government Version: 10/07/2022 Date Data Arrived at EDR: 10/07/2022 Date Made Active in Reports: 12/21/2022 Number of Days to Update: 75

Source: Tulare County Environmental Health Services Division Telephone: 559-624-7400 Last EDR Contact: 10/25/2023 Next Scheduled EDR Contact: 02/12/2024 Data Release Frequency: Varies

TUOLUMNE COUNTY:

CUPA TUOLUMNE: CUPA Facility List Cupa facility list	
Date of Government Version: 04/23/2018 Date Data Arrived at EDR: 04/25/2018 Date Made Active in Reports: 06/25/2018 Number of Days to Update: 61	Source: Divison of Environmental Health Telephone: 209-533-5633 Last EDR Contact: 10/10/2023 Next Scheduled EDR Contact: 01/29/2024 Data Release Frequency: Varies
VENTURA COUNTY:	
BWT VENTURA: Business Plan, Hazardous Waste The BWT list indicates by site address whethe Producer (W), and/or Underground Tank (T) in	r the Environmental Health Division has Business Plan (B), Waste
Date of Government Version: 06/26/2023 Date Data Arrived at EDR: 07/20/2023 Date Made Active in Reports: 10/03/2023 Number of Days to Update: 75	Source: Ventura County Environmental Health Division Telephone: 805-654-2813 Last EDR Contact: 10/16/2023 Next Scheduled EDR Contact: 01/29/2024 Data Release Frequency: Quarterly
LF VENTURA: Inventory of Illegal Abandoned and I Ventura County Inventory of Closed, Illegal Ab	
Date of Government Version: 12/01/2011 Date Data Arrived at EDR: 12/01/2011 Date Made Active in Reports: 01/19/2012 Number of Days to Update: 49	Source: Environmental Health Division Telephone: 805-654-2813 Last EDR Contact: 09/21/2023 Next Scheduled EDR Contact: 01/08/2024 Data Release Frequency: No Update Planned
LUST VENTURA: Listing of Underground Tank Clea Ventura County Underground Storage Tank Cl	
Date of Government Version: 05/29/2008 Date Data Arrived at EDR: 06/24/2008 Date Made Active in Reports: 07/31/2008 Number of Days to Update: 37	Source: Environmental Health Division Telephone: 805-654-2813 Last EDR Contact: 11/02/2023 Next Scheduled EDR Contact: 02/19/2024 Data Release Frequency: No Update Planned
	vironment from potential exposure to disease causing agents, the Program regulates the generation, handling, storage, treatment and
Date of Government Version: 06/26/2023 Date Data Arrived at EDR: 07/25/2023 Date Made Active in Reports: 10/13/2023 Number of Days to Update: 80	Source: Ventura County Resource Management Agency Telephone: 805-654-2813 Last EDR Contact: 10/16/2023 Next Scheduled EDR Contact: 01/29/2024 Data Release Frequency: Quarterly
UST VENTURA: Underground Tank Closed Sites L Ventura County Operating Underground Storage	ist ge Tank Sites (UST)/Underground Tank Closed Sites List.
Date of Government Version: 05/26/2023 Date Data Arrived at EDR: 06/02/2023 Date Made Active in Reports: 06/14/2023 Number of Days to Update: 12	Source: Environmental Health Division Telephone: 805-654-2813 Last EDR Contact: 09/06/2023 Next Scheduled EDR Contact: 12/18/2023 Data Release Frequency: Quarterly

YOLO COUNTY:

UST YOLO: Underground Storage Tank Comprehensive Facility Report Underground storage tank sites located in Yolo county.

Date of Government Version: 04/03/2023 Date Data Arrived at EDR: 04/18/2023 Date Made Active in Reports: 06/13/2023 Number of Days to Update: 56 Source: Yolo County Department of Health Telephone: 530-666-8646 Last EDR Contact: 09/21/2023 Next Scheduled EDR Contact: 01/08/2024 Data Release Frequency: Annually

#### YUBA COUNTY:

CUPA YUBA: CUPA Facility List CUPA facility listing for Yuba County.

> Date of Government Version: 07/24/2023 Date Data Arrived at EDR: 07/26/2023 Date Made Active in Reports: 10/11/2023 Number of Days to Update: 77

Source: Yuba County Environmental Health Department Telephone: 530-749-7523 Last EDR Contact: 10/20/2023 Next Scheduled EDR Contact: 02/05/2024 Data Release Frequency: Varies

### OTHER DATABASE(S)

Depending on the geographic area covered by this report, the data provided in these specialty databases may or may not be complete. For example, the existence of wetlands information data in a specific report does not mean that all wetlands in the area covered by the report are included. Moreover, the absence of any reported wetlands information does not necessarily mean that wetlands do not exist in the area covered by the report.

CT MANIFEST: Hazardous Waste Manifest Data

Facility and manifest data. Manifest is a document that lists and tracks hazardous waste from the generator through transporters to a tsd facility.

Date of Government Version: 08/07/2023 Date Data Arrived at EDR: 08/08/2023 Date Made Active in Reports: 10/24/2023 Number of Days to Update: 77	Source: Department of Energy & Environmental Protection Telephone: 860-424-3375 Last EDR Contact: 11/07/2023 Next Scheduled EDR Contact: 02/19/2024 Data Release Frequency: No Update Planned
NJ MANIFEST: Manifest Information Hazardous waste manifest information.	
	Occurrent Description of English and a laboration

Date of Government Version: 12/31/2018 Date Data Arrived at EDR: 04/10/2019 Date Made Active in Reports: 05/16/2019 Number of Days to Update: 36 Source: Department of Environmental Protection Telephone: N/A Last EDR Contact: 09/28/2023 Next Scheduled EDR Contact: 01/15/2024 Data Release Frequency: Annually

NY MANIFEST: Facility and Manifest Data

Manifest is a document that lists and tracks hazardous waste from the generator through transporters to a TSD facility.

Date of Government Version: 01/01/2019Source: Department of EnDate Data Arrived at EDR: 10/29/2021Telephone: 518-402-8651Date Made Active in Reports: 01/19/2022Last EDR Contact: 10/28/2Number of Days to Update: 82Next Scheduled EDR Contact

Source: Department of Environmental Conservation Telephone: 518-402-8651 Last EDR Contact: 10/28/2023 Next Scheduled EDR Contact: 02/05/2024 Data Release Frequency: Quarterly

#### PA MANIFEST: Manifest Information Hazardous waste manifest information.

Date of Government Version: 06/30/2018 Date Data Arrived at EDR: 07/19/2019 Date Made Active in Reports: 09/10/2019 Number of Days to Update: 53

#### RI MANIFEST: Manifest information Hazardous waste manifest information

Date of Government Version: 12/31/2020 Date Data Arrived at EDR: 11/30/2021 Date Made Active in Reports: 02/18/2022 Number of Days to Update: 80 Source: Department of Environmental Protection Telephone: 717-783-8990 Last EDR Contact: 10/05/2023 Next Scheduled EDR Contact: 01/22/2024 Data Release Frequency: Annually

Source: Department of Environmental Management Telephone: 401-222-2797 Last EDR Contact: 11/09/2022 Next Scheduled EDR Contact: 02/26/2024 Data Release Frequency: Annually

### WI MANIFEST: Manifest Information Hazardous waste manifest information.

Date of Government Version: 05/31/2018 Date Data Arrived at EDR: 06/19/2019 Date Made Active in Reports: 09/03/2019 Number of Days to Update: 76 Source: Department of Natural Resources Telephone: N/A Last EDR Contact: 08/30/2023 Next Scheduled EDR Contact: 12/18/2023 Data Release Frequency: Annually

#### **Oil/Gas Pipelines**

Source: Endeavor Business Media

Petroleum Bundle (Crude Oil, Refined Products, Petrochemicals, Gas Liquids (LPG/NGL), and Specialty Gases (Miscellaneous)) N = Natural Gas Bundle (Natural Gas, Gas Liquids (LPG/NGL), and Specialty Gases (Miscellaneous)). This map includes information copyrighted by Endeavor Business Media. This information is provided on a best effort basis and Endeavor Business Media does not guarantee its accuracy nor warrant its fitness for any particular purpose. Such information has been reprinted with the permission of Endeavor Business Media.

Electric Power Transmission Line Data

Source: Endeavor Business Media

This map includes information copyrighted by Endeavor Business Media. This information is provided on a best effort basis and Endeavor Business Media does not guarantee its accuracy nor warrant its fitness for any particular purpose. Such information has been reprinted with the permission of Endeavor Business Media.

Sensitive Receptors: There are individuals deemed sensitive receptors due to their fragile immune systems and special sensitivity to environmental discharges. These sensitive receptors typically include the elderly, the sick, and children. While the location of all sensitive receptors cannot be determined, EDR indicates those buildings and facilities - schools, daycares, hospitals, medical centers, and nursing homes - where individuals who are sensitive receptors are likely to be located.

#### AHA Hospitals:

Source: American Hospital Association, Inc.

Telephone: 312-280-5991

The database includes a listing of hospitals based on the American Hospital Association's annual survey of hospitals. Medical Centers: Provider of Services Listing

Source: Centers for Medicare & Medicaid Services

Telephone: 410-786-3000

A listing of hospitals with Medicare provider number, produced by Centers of Medicare & Medicaid Services,

a federal agency within the U.S. Department of Health and Human Services.

**Nursing Homes** 

Source: National Institutes of Health

Telephone: 301-594-6248

Information on Medicare and Medicaid certified nursing homes in the United States.

**Public Schools** 

Source: National Center for Education Statistics

Telephone: 202-502-7300

The National Center for Education Statistics' primary database on elementary

and secondary public education in the United States. It is a comprehensive, annual, national statistical database of all public elementary and secondary schools and school districts, which contains data that are comparable across all states.

Private Schools Source: National Center for Education Statistics Telephone: 202-502-7300 The National Center for Education Statistics' primary database on private school locations in the United States. Daycare Centers: Licensed Facilities Source: Department of Social Services Telephone: 916-657-4041

Flood Zone Data: This data was obtained from the Federal Emergency Management Agency (FEMA). It depicts 100-year and 500-year flood zones as defined by FEMA. It includes the National Flood Hazard Layer (NFHL) which incorporates Flood Insurance Rate Map (FIRM) data and Q3 data from FEMA in areas not covered by NFHL.

Source: FEMA Telephone: 877-336-2627 Date of Government Version: 2003, 2015

NWI: National Wetlands Inventory. This data, available in select counties across the country, was obtained by EDR in 2002, 2005, 2010 and 2015 from the U.S. Fish and Wildlife Service.

State Wetlands Data: Wetland Inventory Source: Department of Fish and Wildlife Telephone: 916-445-0411

Current USGS 7.5 Minute Topographic Map Source: U.S. Geological Survey

### STREET AND ADDRESS INFORMATION

© 2015 TomTom North America, Inc. All rights reserved. This material is proprietary and the subject of copyright protection and other intellectual property rights owned by or licensed to Tele Atlas North America, Inc. The use of this material is subject to the terms of a license agreement. You will be held liable for any unauthorized copying or disclosure of this material.

# **GEOCHECK ®- PHYSICAL SETTING SOURCE ADDENDUM**

#### TARGET PROPERTY ADDRESS

CACHE SLOUGH NOT REPORTED RIO VISTA, CA 94571

## TARGET PROPERTY COORDINATES

Latitude (North):	38.183453 - 38° 11' 0.43''
Longitude (West):	121.675607 - 121° 40' 32.19"
Universal Tranverse Mercator:	Zone 10
UTM X (Meters):	615993.2
UTM Y (Meters):	4226792.5
Elevation:	6 ft. above sea level

### USGS TOPOGRAPHIC MAP

Target Property Map:	50007645 RIO VISTA, CA
Version Date:	2022

EDR's GeoCheck Physical Setting Source Addendum is provided to assist the environmental professional in forming an opinion about the impact of potential contaminant migration.

Assessment of the impact of contaminant migration generally has two principle investigative components:

- 1. Groundwater flow direction, and
- 2. Groundwater flow velocity.

Groundwater flow direction may be impacted by surface topography, hydrology, hydrogeology, characteristics of the soil, and nearby wells. Groundwater flow velocity is generally impacted by the nature of the geologic strata.

## **GROUNDWATER FLOW DIRECTION INFORMATION**

Groundwater flow direction for a particular site is best determined by a qualified environmental professional using site-specific well data. If such data is not reasonably ascertainable, it may be necessary to rely on other sources of information, such as surface topographic information, hydrologic information, hydrogeologic data collected on nearby properties, and regional groundwater flow information (from deep aquifers).

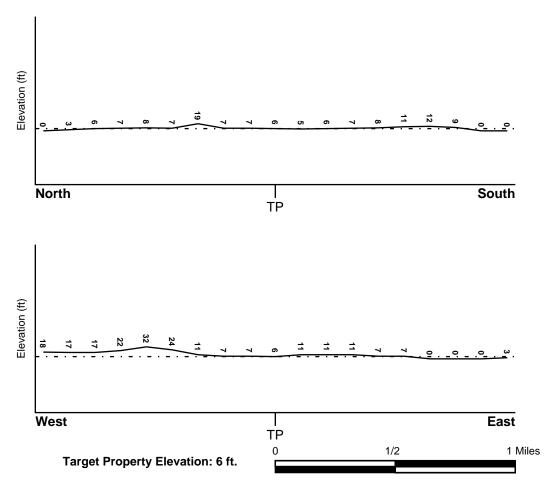
### **TOPOGRAPHIC INFORMATION**

Surface topography may be indicative of the direction of surficial groundwater flow. This information can be used to assist the environmental professional in forming an opinion about the impact of nearby contaminated properties or, should contamination exist on the target property, what downgradient sites might be impacted.

### TARGET PROPERTY TOPOGRAPHY

General Topographic Gradient: General WSW

## SURROUNDING TOPOGRAPHY: ELEVATION PROFILES



Source: Topography has been determined from the USGS 7.5' Digital Elevation Model and should be evaluated on a relative (not an absolute) basis. Relative elevation information between sites of close proximity should be field verified.

## HYDROLOGIC INFORMATION

Surface water can act as a hydrologic barrier to groundwater flow. Such hydrologic information can be used to assist the environmental professional in forming an opinion about the impact of nearby contaminated properties or, should contamination exist on the target property, what downgradient sites might be impacted.

Refer to the Physical Setting Source Map following this summary for hydrologic information (major waterways and bodies of water).

## FEMA FLOOD ZONE

Flood Plain Panel at Target Property	FEMA Source Type
06095C0541E	FEMA FIRM Flood data
Additional Panels in search area:	FEMA Source Type
06095C0530E 06095C0535E 06095C0537E	FEMA FIRM Flood data FEMA FIRM Flood data FEMA FIRM Flood data
NATIONAL WETLAND INVENTORY	
<u>NWI Quad at Target Property</u> RIO VISTA	NWI Electronic <u>Data Coverage</u> YES - refer to the Overview Map and Detail Map

#### HYDROGEOLOGIC INFORMATION

Hydrogeologic information obtained by installation of wells on a specific site can often be an indicator of groundwater flow direction in the immediate area. Such hydrogeologic information can be used to assist the environmental professional in forming an opinion about the impact of nearby contaminated properties or, should contamination exist on the target property, what downgradient sites might be impacted.

Site-Specific Hydrogeological Data*:	
Search Radius:	1.25 miles
Status:	Not found

### **AQUIFLOW®**

Search Radius: 1.000 Mile.

EDR has developed the AQUIFLOW Information System to provide data on the general direction of groundwater flow at specific points. EDR has reviewed reports submitted by environmental professionals to regulatory authorities at select sites and has extracted the date of the report, groundwater flow direction as determined hydrogeologically, and the depth to water table.

MAP ID Not Reported LOCATION FROM TP GENERAL DIRECTION GROUNDWATER FLOW

## **GROUNDWATER FLOW VELOCITY INFORMATION**

Groundwater flow velocity information for a particular site is best determined by a qualified environmental professional using site specific geologic and soil strata data. If such data are not reasonably ascertainable, it may be necessary to rely on other sources of information, including geologic age identification, rock stratigraphic unit and soil characteristics data collected on nearby properties and regional soil information. In general, contaminant plumes move more quickly through sandy-gravelly types of soils than silty-clayey types of soils.

## **GEOLOGIC INFORMATION IN GENERAL AREA OF TARGET PROPERTY**

Geologic information can be used by the environmental professional in forming an opinion about the relative speed at which contaminant migration may be occurring.

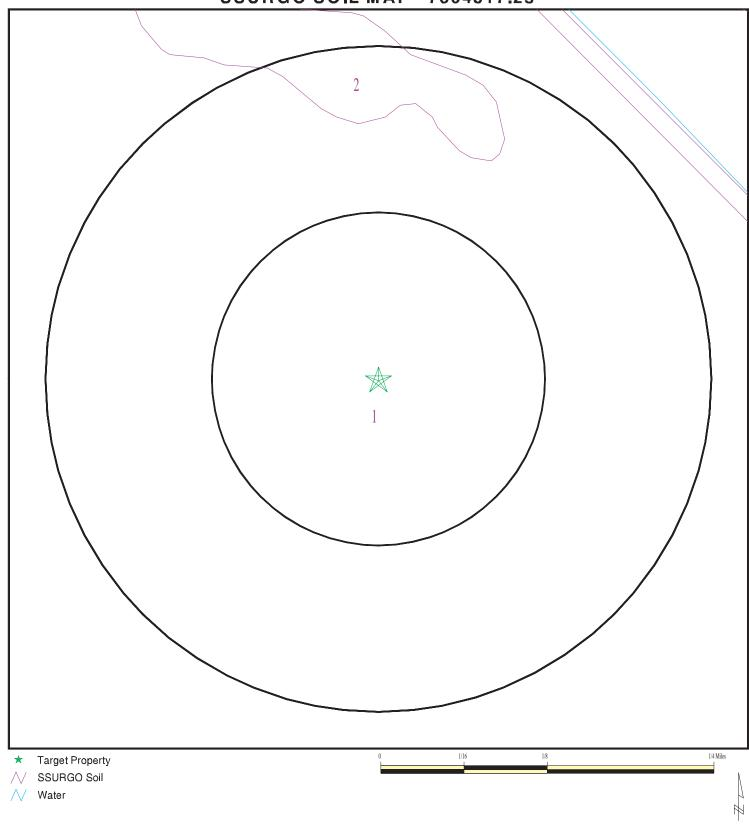
## **ROCK STRATIGRAPHIC UNIT**

## GEOLOGIC AGE IDENTIFICATION

Era: Svstem:	Cenozoic Category: Stratifed Sequence Quaternary
Series:	Quaternary
Code:	Q (decoded above as Era, System & Series)

Geologic Age and Rock Stratigraphic Unit Source: P.G. Schruben, R.E. Arndt and W.J. Bawiec, Geology of the Conterminous U.S. at 1:2,500,000 Scale - a digital representation of the 1974 P.B. King and H.M. Beikman Map, USGS Digital Data Series DDS - 11 (1994).





SITE NAME: Cache Slough ADDRESS: Not Reported Rio Vista CA 94571 LAT/LONG: 38.183453 / 121.675	CONTACT: INQUIRY #:	Geocon Consultants, Inc. Kris Williams 7504317.2s November 22, 2023 2:33 pm
	Copyrig	ht © 2023 EDR, Inc. © 2015 TomTom Rel. 2015.

## DOMINANT SOIL COMPOSITION IN GENERAL AREA OF TARGET PROPERTY

The U.S. Department of Agriculture's (USDA) Soil Conservation Service (SCS) leads the National Cooperative Soil Survey (NCSS) and is responsible for collecting, storing, maintaining and distributing soil survey information for privately owned lands in the United States. A soil map in a soil survey is a representation of soil patterns in a landscape. The following information is based on Soil Conservation Service SSURGO data.

Soil Map ID: 1	
Soil Component Name:	Valdez
Soil Surface Texture:	silt loam
Hydrologic Group:	Class C - Slow infiltration rates. Soils with layers impeding downward movement of water, or soils with moderately fine or fine textures.
Soil Drainage Class:	Poorly drained
Hydric Status: Partially hydric	
Corrosion Potential - Uncoated Steel:	Moderate
Depth to Bedrock Min:	> 0 inches
Depth to Watertable Min:	> 137 inches

	_					Saturated	
	Βοι	Indary		Classification hydraulic		hydraulic	
Layer	Upper	Lower	Soil Texture Class	AASHTO Group	Unified Soil	conductivity micro m/sec	
1	0 inches	11 inches	silt loam	Silt-Clay Materials (more than 35 pct. passing No. 200), Silty Soils.	FINE-GRAINED SOILS, Silts and Clays (liquid limit less than 50%), silt.	Max: 4 Min: 1.4	Max: 8.4 Min: 5.6
2	11 inches	59 inches	silt loam	Silt-Clay Materials (more than 35 pct. passing No. 200), Silty Soils.	FINE-GRAINED SOILS, Silts and Clays (liquid limit less than 50%), silt.	Max: 4 Min: 1.4	Max: 8.4 Min: 5.6

Soil Map ID: 2	
Soil Component Name:	Pescadero
Soil Surface Texture:	clay loam
Hydrologic Group:	Class D - Very slow infiltration rates. Soils are clayey, have a high water table, or are shallow to an impervious layer.
Soil Drainage Class:	Somewhat poorly drained

Hydric Status: Partially hydric

Corrosion Potential - Uncoated Steel: High

Depth to Bedrock Min: > 0 inches

Depth to Watertable Min: > 153 inches

Soil Layer Information							
	Bou	Indary		Classification		Saturated hydraulic	
Layer	Upper	Lower	Soil Texture Class	AASHTO Group	Unified Soil	conductivity micro m/sec	Soil Reaction (pH)
1	0 inches	3 inches	clay loam	Silt-Clay Materials (more than 35 pct. passing No. 200), Clayey Soils.	FINE-GRAINED SOILS, Silts and Clays (liquid limit less than 50%), Lean Clay	Max: 1.4 Min: 0.42	Max: 9 Min: 7.9
2	3 inches	33 inches	clay	Silt-Clay Materials (more than 35 pct. passing No. 200), Clayey Soils.	FINE-GRAINED SOILS, Silts and Clays (liquid limit less than 50%), Lean Clay	Max: 1.4 Min: 0.42	Max: 9 Min: 7.9
3	33 inches	68 inches	clay loam	Silt-Clay Materials (more than 35 pct. passing No. 200), Clayey Soils.	FINE-GRAINED SOILS, Silts and Clays (liquid limit less than 50%), Lean Clay	Max: 1.4 Min: 0.42	Max: 9 Min: 7.9

## LOCAL / REGIONAL WATER AGENCY RECORDS

EDR Local/Regional Water Agency records provide water well information to assist the environmental professional in assessing sources that may impact ground water flow direction, and in forming an opinion about the impact of contaminant migration on nearby drinking water wells.

## WELL SEARCH DISTANCE INFORMATION

DATABASE	SEARCH DISTANCE (miles)
Federal USGS	1.000
Federal FRDS PWS	Nearest PWS within 1 mile

State Database 1.000

FEDERAL USGS WELL INFORMATION

MAP ID

WELL ID

LOCATION FROM TP

## FEDERAL USGS WELL INFORMATION

		LOCATION
MAP ID	WELL ID	FROM TP
No Wells Found		

### FEDERAL FRDS PUBLIC WATER SUPPLY SYSTEM INFORMATION

MAP ID	WELL ID	LOCATION FROM TP
No PWS System Found		

Note: PWS System location is not always the same as well location.

#### STATE DATABASE WELL INFORMATION

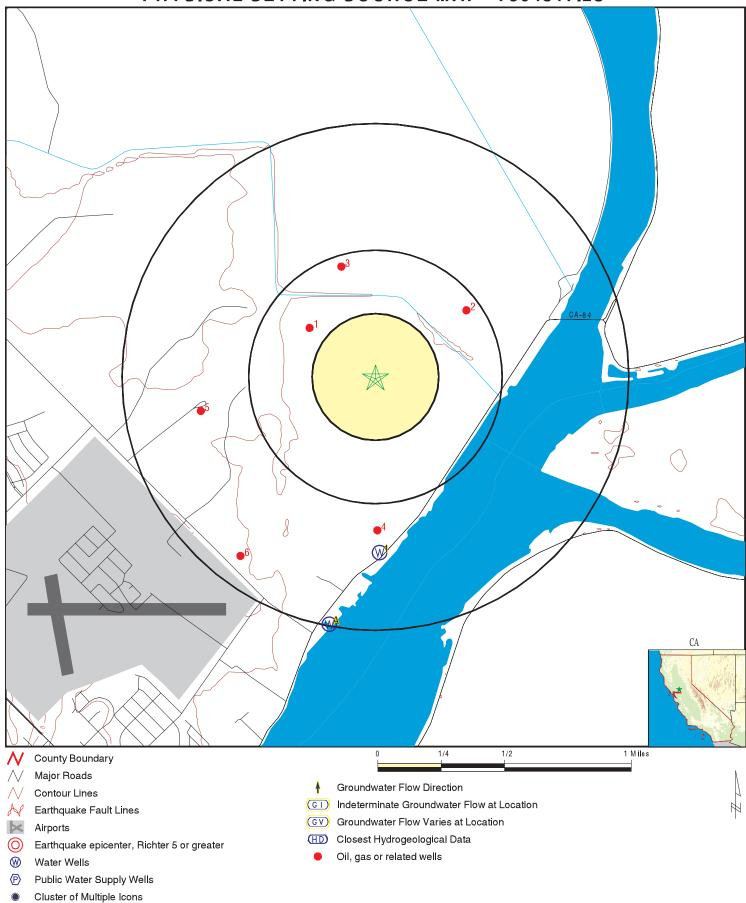
MAP ID	WELL ID	LOCATION FROM TP
1	CADDW0000001458	1/2 - 1 Mile South
A2	CADDW000004668	1/2 - 1 Mile South
A3	CADDW000003513	1/2 - 1 Mile South

## **OTHER STATE DATABASE INFORMATION**

## STATE OIL/GAS WELL INFORMATION

MAP ID	WELL ID	LOCATION FROM TP
1	CAOG15000210685	1/4 - 1/2 Mile NW
2	CAOG15000211007	1/4 - 1/2 Mile NE
3	CAOG15000211006	1/4 - 1/2 Mile NNW
4	CAOG15000211005	1/2 - 1 Mile South
5	CAOG15000211069	1/2 - 1 Mile West
6	CAOG15000210729	1/2 - 1 Mile SW

# **PHYSICAL SETTING SOURCE MAP - 7504317.2s**



Rio Vista CA 94571	CLIENT: Geocon Consultants, Inc. CONTACT: Kris Williams INQUIRY #: 7504317.2s DATE: November 22, 2023 2:33 pm
	Convergent @ 2023 EDB Inc. @ 2015 TomTom Bel 2015

# **GEOCHECK®- PHYSICAL SETTING SOURCE MAP FINDINGS**

Map ID Direction Distance Elevation		Database	EDR ID Number
1 South 1/2 - 1 Mile Higher		CA WELLS	CADDW0000001458
Well ID: Source: Other Name: Groundwater Quality Data: GeoTracker Data:	4810004-004 Department of Health Services WELL 10 https://gamagroundwater.waterboar date=&global_id=&assigned_name= Not Reported	Not F /public/GamaDa	IICIPAL Reported ttaDisplay.asp?dataset=DHS&
A2 South 1/2 - 1 Mile Higher		CA WELLS	CADDW0000004668
Well ID: Source: Other Name: Groundwater Quality Data: GeoTracker Data:	4800810-002 Department of Health Services WELL 01 - INACTIVE https://gamagroundwater.waterboar date=&global_id=&assigned_name= Not Reported	Not F /public/GamaDa	IICIPAL Reported taDisplay.asp?dataset=DHS&
A3 South 1/2 - 1 Mile Higher		CA WELLS	CADDW000003513
Well ID: Source: Other Name: Groundwater Quality Data: GeoTracker Data:	4800555-001 Department of Health Services WELL 01 https://gamagroundwater.waterboar date=&global_id=&assigned_name= Not Reported	Not F /public/GamaDa	IICIPAL Reported ttaDisplay.asp?dataset=DHS&

# **GEOCHECK®- PHYSICAL SETTING SOURCE MAP FINDINGS**

Map ID Direction Distance			Database	EDR ID Number
1 NW 1/4 - 1/2 Mile			OIL_GAS	CAOG15000210685
API #: Well Status: Well Design: Operator ID: Area Name: GIS Source: Directionally Drilled:	0409500230 Idle RVGU 45 C0885 Any Area GPS N	Well #: Well Type: Lease Name: Field Name: Place: Confidential Well: Spud Date:	45 Dry Gas RVGU Rio Vista Gas Solano County N 10/17/1959	
2 NE 1/4 - 1/2 Mile			OIL_GAS	CAOG15000211007
API #: Well Status: Well Design: Operator ID: Area Name: GIS Source: Directionally Drilled:	0409500229 Plugged RVGU 42 A1900 Any Area hud N	Well #: Well Type: Lease Name: Field Name: Place: Confidential Well: Spud Date:	42 Gas RVGU Rio Vista Gas Solano County N 05/08/1943	
3 NNW 1/4 - 1/2 Mile			OIL_GAS	CAOG15000211006
API #: Well Status: Well Design: Operator ID: Area Name: GIS Source: Directionally Drilled:	0409500228 Plugged RVGU 41 A1900 Any Area hud N	Well #: Well Type: Lease Name: Field Name: Place: Confidential Well: Spud Date:	41 Gas RVGU Rio Vista Gas Solano County N 09/23/1942	
4 South 1/2 - 1 Mile			OIL_GAS	CAOG15000211005
API #: Well Status: Well Design: Operator ID: Area Name: GIS Source: Directionally Drilled:	0409500223 Plugged RVGU 40 R3755 Any Area GPS N	Well #: Well Type: Lease Name: Field Name: Place: Confidential Well: Spud Date:	40 Gas RVGU Rio Vista Gas Rio Vista N 04/17/1940	

## **GEOCHECK®- PHYSICAL SETTING SOURCE MAP FINDINGS**

#### Map ID Direction Distance

Database EDR ID Number

#### 5 West 1/2 - 1 Mile

API #: Well Status: Well Design: Operator ID: Area Name: GIS Source: Directionally Drilled: 0409500271 Plugged RVGU 97 A1900 Any Area hud N

#### OIL\_GAS CAOG15000211069

Well #: Well Type: Lease Name: Field Name: Place: Confidential Well: Spud Date: 97 Gas RVGU

Rio Vista Gas Solano County N 04/09/1943

6 SW 1/2 - 1 Mile

- API #: Well Status: Well Design: Operator ID: Area Name: GIS Source: Directionally Drilled:
- 0409500272 Idle RVGU 98 C0885 Any Area GPS N

Well #: Well Type: Lease Name: Field Name: Place: Confidential Well: Spud Date: OIL\_GAS CAOG15000210729

98 Dry Gas RVGU Rio Vista Gas Solano County N 08/04/1944

TC7504317.2s Page A-12

# GEOCHECK® - PHYSICAL SETTING SOURCE MAP FINDINGS RADON

## AREA RADON INFORMATION

State Database: CA Radon

Radon Test Results

Zipcode	Num Tests	> 4 pCi/L
94571	4	0

Federal EPA Radon Zone for SOLANO County: 3

Note: Zone 1 indoor average level > 4 pCi/L. : Zone 2 indoor average level >= 2 pCi/L and <= 4 pCi/L. : Zone 3 indoor average level < 2 pCi/L.

Federal Area Radon Information for Zip Code: 94571

Number of sites tested: 1

Area	Average Activity	% <4 pCi/L	% 4-20 pCi/L	% >20 pCi/L
Living Area - 1st Floor	0.200 pCi/L	100%	0%	0%
Living Area - 2nd Floor	Not Reported	Not Reported	Not Reported	Not Reported
Basement	-0.900 pCi/L	100%	0%	0%

#### **TOPOGRAPHIC INFORMATION**

USGS 7.5' Digital Elevation Model (DEM)

Source: United States Geologic Survey

EDR acquired the USGS 7.5' Digital Elevation Model in 2002 and updated it in 2006. The 7.5 minute DEM corresponds to the USGS 1:24,000- and 1:25,000-scale topographic quadrangle maps. The DEM provides elevation data with consistent elevation units and projection.

Current USGS 7.5 Minute Topographic Map Source: U.S. Geological Survey

#### HYDROLOGIC INFORMATION

Flood Zone Data: This data was obtained from the Federal Emergency Management Agency (FEMA). It depicts 100-year and 500-year flood zones as defined by FEMA. It includes the National Flood Hazard Layer (NFHL) which incorporates Flood Insurance Rate Map (FIRM) data and Q3 data from FEMA in areas not covered by NFHL.

Source: FEMA Telephone: 877-336-2627 Date of Government Version: 2003, 2015

NWI: National Wetlands Inventory. This data, available in select counties across the country, was obtained by EDR in 2002, 2005, 2010 and 2015 from the U.S. Fish and Wildlife Service.

State Wetlands Data: Wetland Inventory

Source: Department of Fish and Wildlife Telephone: 916-445-0411

#### HYDROGEOLOGIC INFORMATION

AQUIFLOW<sup>R</sup> Information System

Source: EDR proprietary database of groundwater flow information

EDR has developed the AQUIFLOW Information System (AIS) to provide data on the general direction of groundwater flow at specific points. EDR has reviewed reports submitted to regulatory authorities at select sites and has extracted the date of the report, hydrogeologically determined groundwater flow direction and depth to water table information.

#### **GEOLOGIC INFORMATION**

#### Geologic Age and Rock Stratigraphic Unit

Source: P.G. Schruben, R.E. Arndt and W.J. Bawiec, Geology of the Conterminous U.S. at 1:2,500,000 Scale - A digital representation of the 1974 P.B. King and H.M. Beikman Map, USGS Digital Data Series DDS - 11 (1994).

### STATSGO: State Soil Geographic Database

Source: Department of Agriculture, Natural Resources Conservation Service (NRCS) The U.S. Department of Agriculture's (USDA) Natural Resources Conservation Service (NRCS) leads the national Conservation Soil Survey (NCSS) and is responsible for collecting, storing, maintaining and distributing soil survey information for privately owned lands in the United States. A soil map in a soil survey is a representation of soil patterns in a landscape. Soil maps for STATSGO are compiled by generalizing more detailed (SSURGO) soil survey maps.

SSURGO: Soil Survey Geographic Database

Source: Department of Agriculture, Natural Resources Conservation Service (NRCS) Telephone: 800-672-5559

SSURGO is the most detailed level of mapping done by the Natural Resources Conservation Service, mapping scales generally range from 1:12,000 to 1:63,360. Field mapping methods using national standards are used to construct the soil maps in the Soil Survey Geographic (SSURGO) database. SSURGO digitizing duplicates the original soil survey maps. This level of mapping is designed for use by landowners, townships and county natural resource planning and management.

### LOCAL / REGIONAL WATER AGENCY RECORDS

FEDERAL WATER WELLS

PWS: Public Water Systems

Source: EPA/Office of Drinking Water

Telephone: 202-564-3750

Public Water System data from the Federal Reporting Data System. A PWS is any water system which provides water to at least 25 people for at least 60 days annually. PWSs provide water from wells, rivers and other sources.

PWS ENF: Public Water Systems Violation and Enforcement Data

Source: EPA/Office of Drinking Water

Telephone: 202-564-3750

Violation and Enforcement data for Public Water Systems from the Safe Drinking Water Information System (SDWIS) after August 1995. Prior to August 1995, the data came from the Federal Reporting Data System (FRDS).

USGS Water Wells: USGS National Water Inventory System (NWIS)

This database contains descriptive information on sites where the USGS collects or has collected data on surface water and/or groundwater. The groundwater data includes information on wells, springs, and other sources of groundwater.

### **OTHER STATE DATABASE INFORMATION**

Groundwater Ambient Monitoring & Assessment Program

State Water Resources Control Board

Telephone: 916-341-5577

The GAMA Program is Californias comprehensive groundwater quality monitoring program. GAMA collects data by testing the untreated, raw water in different types of wells for naturally-occurring and man-made chemicals. The GAMA data includes Domestic, Monitoring and Municipal well types from the following sources, Department of Water Resources, Department of Heath Services, EDF, Agricultural Lands, Lawrence Livermore National Laboratory, Department of Pesticide Regulation, United States Geological Survey, Groundwater Ambient Monitoring and Assessment Program and Local Groundwater Projects.

Water Well Database Source: Department of Water Resources Telephone: 916-651-9648

California Drinking Water Quality Database

Source: Department of Public Health

Telephone: 916-324-2319

The database includes all drinking water compliance and special studies monitoring for the state of California since 1984. It consists of over 3,200,000 individual analyses along with well and water system information.

California Oil and Gas Well Locations

Source: Dept of Conservation, Geologic Energy Management Division Telephone: 916-323-1779 Oil and Gas well locations in the state.

California Earthquake Fault Lines

Source: California Division of Mines and Geology

The fault lines displayed on EDR's Topographic map are digitized quaternary fault lines prepared in 1975 by the United State Geological Survey. Additional information (also from 1975) regarding activity at specific fault lines comes from California's Preliminary Fault Activity Map prepared by the California Division of Mines and Geology.

#### RADON

State Database: CA Radon Source: Department of Public Health Telephone: 916-210-8558 Radon Database for California

# PHYSICAL SETTING SOURCE RECORDS SEARCHED

Area Radon Information Source: USGS Telephone: 703-356-4020 The National Radon Database has been developed by the U.S. Environmental Protection Agency (USEPA) and is a compilation of the EPA/State Residential Radon Survey and the National Residential Radon Survey. The study covers the years 1986 - 1992. Where necessary data has been supplemented by information collected at private sources such as universities and research institutions.

EPA Radon Zones Source: EPA Telephone: 703-356-4020 Sections 307 & 309 of IRAA directed EPA to list and identify areas of U.S. with the potential for elevated indoor radon levels.

#### OTHER

Airport Landing Facilities: Private and public use landing facilities Source: Federal Aviation Administration, 800-457-6656

Epicenters: World earthquake epicenters, Richter 5 or greater Source: Department of Commerce, National Oceanic and Atmospheric Administration

California Earthquake Fault Lines: The fault lines displayed on EDR's Topographic map are digitized quaternary fault lines, prepared in 1975 by the United State Geological Survey. Additional information (also from 1975) regarding activity at specific fault lines comes from California's Preliminary Fault Activity Map prepared by the California Division of Mines and Geology.

#### STREET AND ADDRESS INFORMATION

© 2015 TomTom North America, Inc. All rights reserved. This material is proprietary and the subject of copyright protection and other intellectual property rights owned by or licensed to Tele Atlas North America, Inc. The use of this material is subject to the terms of a license agreement. You will be held liable for any unauthorized copying or disclosure of this material.



## Westervelt Powell Property Phase I ESA

CA-84 Rio Vista, CA 94571

Inquiry Number: 5536591.8 January 17, 2019

# The EDR Aerial Photo Decade Package



6 Armstrong Road, 4th floor Shelton, CT 06484 Toll Free: 800.352.0050 www.edrnet.com

#### Site Name:

#### **Client Name:**

Westervelt Powell Property Ph CA-84 Rio Vista, CA 94571 EDR Inquiry # 5536591.8 Geocon Consultants, Inc. 3160 Gold Valley Drive Rancho Cordova, CA 95742 Contact: Matthew Tidwell



Environmental Data Resources, Inc. (EDR) Aerial Photo Decade Package is a screening tool designed to assist environmental professionals in evaluating potential liability on a target property resulting from past activities. EDR's professional researchers provide digitally reproduced historical aerial photographs, and when available, provide one photo per decade.

Search	Results:			
<u>Year</u>	Scale	Details	Source	
2016	1"=875'	Flight Year: 2016	USDA/NAIP	
2012	1"=875'	Flight Year: 2012	USDA/NAIP	
2009	1"=875'	Flight Year: 2009	USDA/NAIP	
2006	1"=875'	Flight Year: 2006	USDA/NAIP	
1993	1"=875'	Acquisition Date: June 15, 1993	USGS/DOQQ	
1984	1"=875'	Flight Date: June 29, 1984	USDA	
1972	1"=875'	Flight Date: July 06, 1972	USDA	
1968	1"=875'	Flight Date: May 02, 1968	USGS	
1964	1"=875'	Flight Date: May 11, 1964	USDA	
1957	1"=875'	Flight Date: August 02, 1957	USDA	
1952	1"=875'	Flight Date: October 17, 1952	USDA	
1937	1"=875'	Flight Date: August 20, 1937	USDA	

When delivered electronically by EDR, the aerial photo images included with this report are for ONE TIME USE ONLY. Further reproduction of these aerial photo images is prohibited without permission from EDR. For more information contact your EDR Account Executive.

#### **Disclaimer - Copyright and Trademark Notice**

This Report contains certain information obtained from a variety of public and other sources reasonably available to Environmental Data Resources, Inc. It cannot be concluded from this Report that coverage information for the target and surrounding properties does not exist from other sources. NO WARRANTY EXPRESSED OR IMPLIED, IS MADE WHATSOEVER IN CONNECTION WITH THIS REPORT. ENVIRONMENTAL DATA RESOURCES, INC. SPECIFICALLY DISCLAIMS THE MAKING OF ANY SUCH WARRANTIES, INCLUDING WITHOUT LIMITATION, MERCHANTABILITY OR FITNESS FOR A PARTICULAR USE OR PURPOSE. ALL RISK IS ASSUMED BY THE USER. IN NO EVENT SHALL ENVIRONMENTAL DATA RESOURCES, INC. BE LIABLE TO ANYONE, WHETHER ARISING OUT OF ERRORS OR OMISSIONS, NEGLIGENCE, ACCIDENT OR ANY OTHER CAUSE, FOR ANY LOSS OF DAMAGE, INCLUDING, WITHOUT LIMITATION, SPECIAL, INCIDENTAL, CONSEQUENTIAL, OR EXEMPLARY DAMAGES. ANY LIABILITY ON THE PART OF ENVIRONMENTAL DATA RESOURCES, INC. IS STRICTLY LIMITED TO A REFUND OF THE AMOUNT PAID FOR THIS REPORT. Purchaser accepts this Report "AS IS". Any analyses, estimates, ratings, environmental risk levels or risk codes provided in this Report are provided for illustrative purposes only, and are not intended to provide, nor should they be interpreted as providing any facts regarding, or prediction or forecast of, any environmental risk for any property. Only a Phase I Environmental risk for any property is not to be construed as legal advice.

Copyright 2019 by Environmental Data Resources, Inc. All rights reserved. Reproduction in any media or format, in whole or in part, of any report or map of Environmental Data Resources, Inc., or its affiliates, is prohibited without prior written permission.

EDR and its logos (including Sanborn and Sanborn Map) are trademarks of Environmental Data Resources, Inc. or its affiliates. All other trademarks used herein are the property of their respective owners.






























Westervelt Powell Property Phase I ESA CA-84 Rio Vista, CA 94571

Inquiry Number: 5536591.4 January 16, 2019

## EDR Historical Topo Map Report with QuadMatch™



6 Armstrong Road, 4th floor Shelton, CT 06484 Toll Free: 800.352.0050 www.edrnet.com

EDR Historical Topo Map Report 01/16/19			
Site Name:	Client Name:		
Westervelt Powell Property Pha	Geocon Consultants, Inc.		

CA-84 Rio Vista, CA 94571 EDR Inquiry # 5536591.4

1952 1910 Geocon Consultants, Inc. 3160 Gold Valley Drive Rancho Cordova, CA 95742 Contact: Matthew Tidwell



EDR Topographic Map Library has been searched by EDR and maps covering the target property location as provided by Geocon Consultants, Inc. were identified for the years listed below. EDR's Historical Topo Map Report is designed to assist professionals in evaluating potential liability on a target property resulting from past activities. EDRs Historical Topo Map Report includes a search of a collection of public and private color historical topographic maps, dating back to the late 1800s.

Search Results:		Coordinates:	
P.O.#	S1701-03-01	Latitude:	38.183444 38° 11' 0" North
Project:	Powell Property Phase I ESA	Longitude:	-121.675219 -121° 40' 31" West
-		UTM Zone:	Zone 10 North
		UTM X Meters:	616024.36
		UTM Y Meters:	4226998.11
		Elevation:	7.00' above sea level
Maps Provide	ed:		
2012			
1993			
1978			
1968			
1953			

#### **Disclaimer - Copyright and Trademark Notice**

This Report contains certain information obtained from a variety of public and other sources reasonably available to Environmental Data Resources, Inc. It cannot be concluded from this Report that coverage information for the target and surrounding properties does not exist from other sources. NO WARRANTY EXPRESSED OR IMPLIED, IS MADE WHATSOEVER IN CONNECTION WITH THIS REPORT. ENVIRONMENTAL DATA RESOURCES, INC. SPECIFICALLY DISCLAIMS THE MAKING OF ANY SUCH WARRANTIES, INCLUDING WITHOUT LIMITATION, MERCHANTABILITY OR FITNESS FOR A PARTICULAR USE OR PURPOSE. ALL RISK IS ASSUMED BY THE USER. IN NO EVENT SHALL ENVIRONMENTAL DATA RESOURCES, INC. BE LIABLE TO ANYONE, WHETHER ARISING OUT OF ERRORS OR OMISSIONS, NEGLIGENCE, ACCIDENT OR ANY OTHER CAUSE, FOR ANY LOSS OF DAMAGE, INCLUDING, WITHOUT LIMITATION, SPECIAL, INCIDENTAL, CONSEQUENTIAL, OR EXEMPLARY DAMAGES. ANY LIABILITY ON THE PART OF ENVIRONMENTAL DATA RESOURCES, INC. IS STRICTLY LIMITED TO A REFUND OF THE AMOUNT PAID FOR THIS REPORT. Purchaser accepts this Report "AS IS". Any analyses, estimates, ratings, environmental risk levels or risk codes provided in this Report are provided for illustrative purposes only, and are not intended to provide, nor should they be interpreted as providing any facts regarding, or prediction or forecast of, any environmental risk for any property. Only a Phase I Environmental Site Assessment performed by an environmental professional can provide information regarding the environmental risk for any property. Additionally, the information provided in this Report is not to be construed as legal advice.

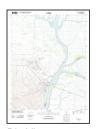
Copyright 2019 by Environmental Data Resources, Inc. All rights reserved. Reproduction in any media or format, in whole or in part, of any report or map of Environmental Data Resources, Inc., or its affiliates, is prohibited without prior written permission.

EDR and its logos (including Sanborn and Sanborn Map) are trademarks of Environmental Data Resources, Inc. or its affiliates. All other trademarks used herein are the property of their respective owners.

## **Topo Sheet Key**

This EDR Topo Map Report is based upon the following USGS topographic map sheets.

## **2012 Source Sheets**



Rio Vista 2012 7.5-minute, 24000

## **1993 Source Sheets**



Rio Vista 1993 7.5-minute, 24000 Aerial Photo Revised 1974

## **1978 Source Sheets**



Rio Vista 1978 7.5-minute, 24000 Aerial Photo Revised 1974

## **1968 Source Sheets**



Rio Vista 1968 7.5-minute, 24000 Aerial Photo Revised 1968

## **Topo Sheet Key**

This EDR Topo Map Report is based upon the following USGS topographic map sheets.

## **1953 Source Sheets**



Rio Vista 1953 7.5-minute, 24000 Aerial Photo Revised 1949

#### **1952 Source Sheets**

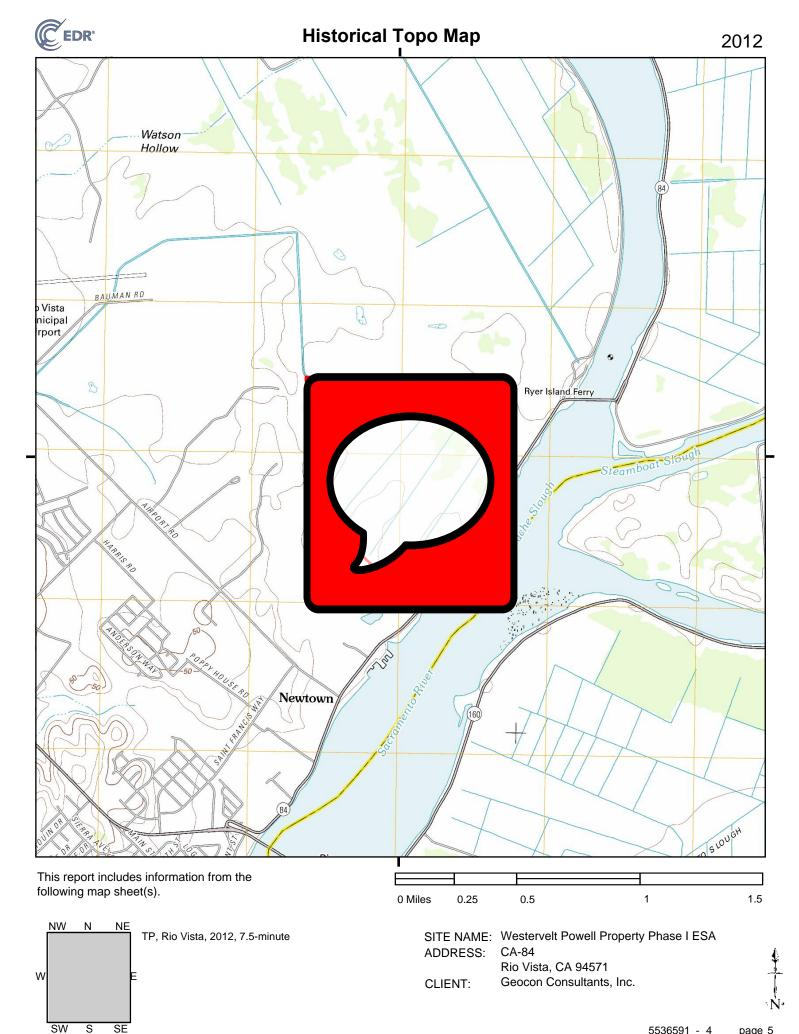


Rio Vista 1952 15-minute, 62500 Aerial Photo Revised 1949

#### **1910 Source Sheets**

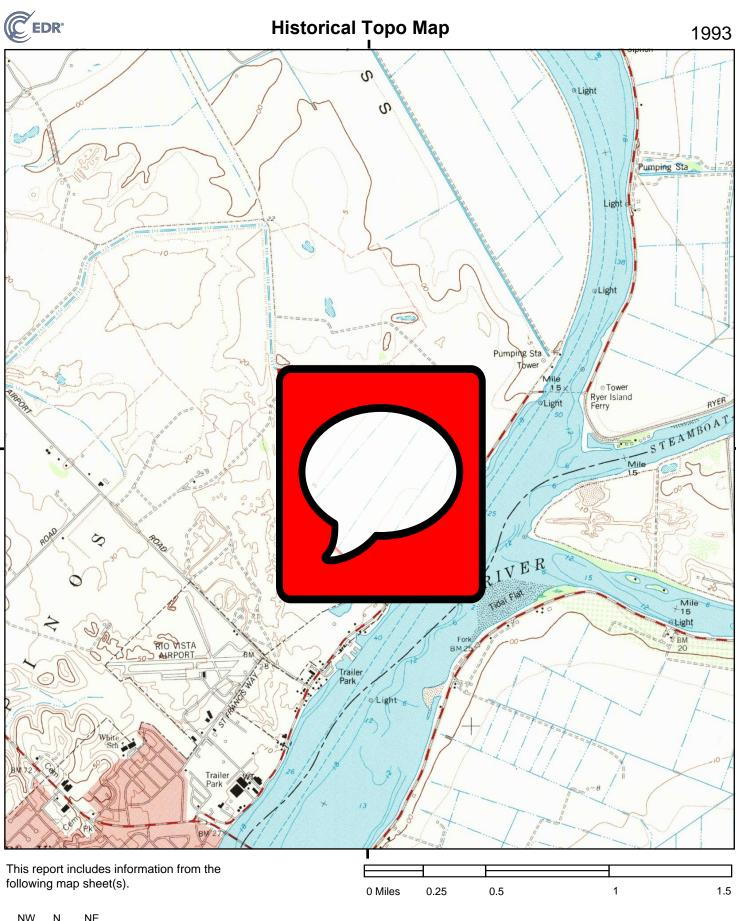



Rio Vista 1910 7.5-minute, 31680



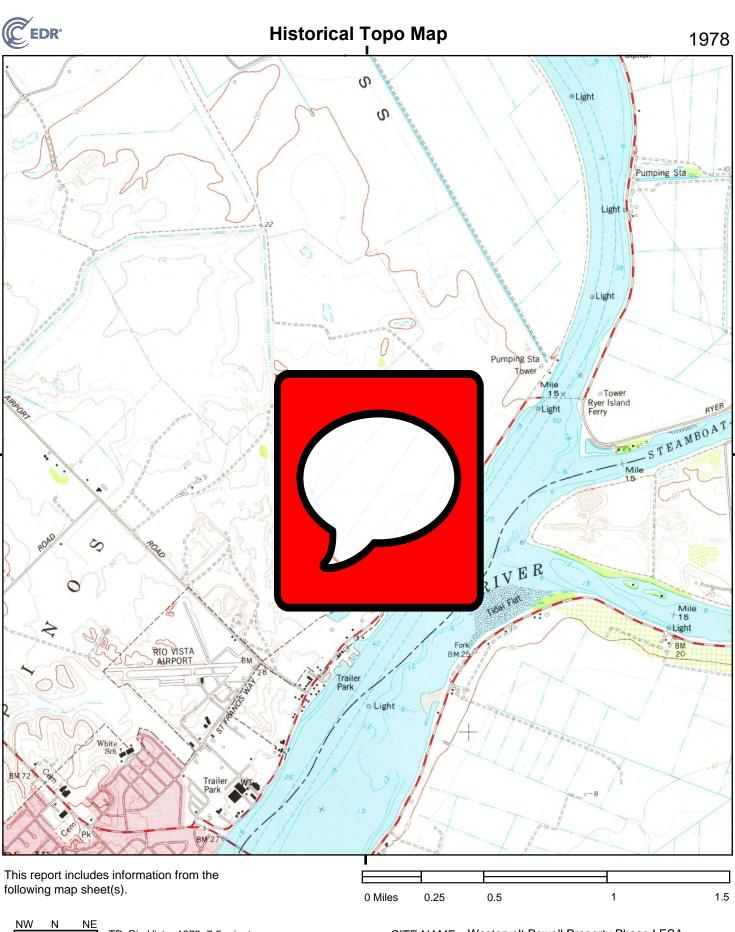
S

SE



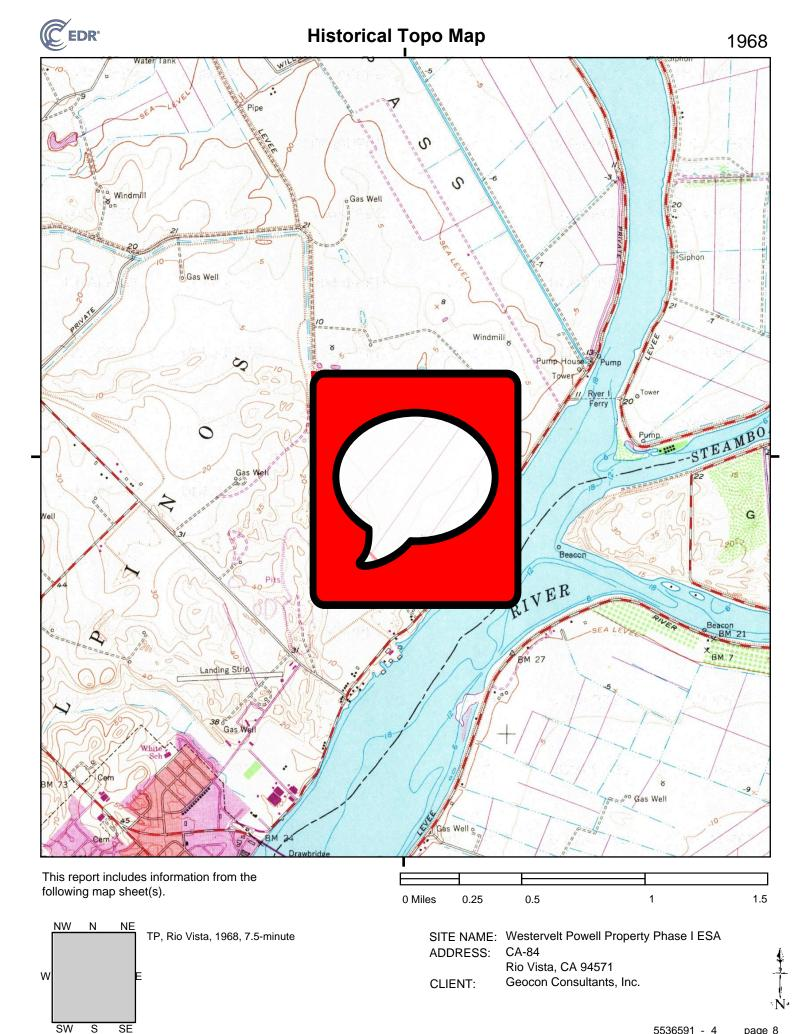


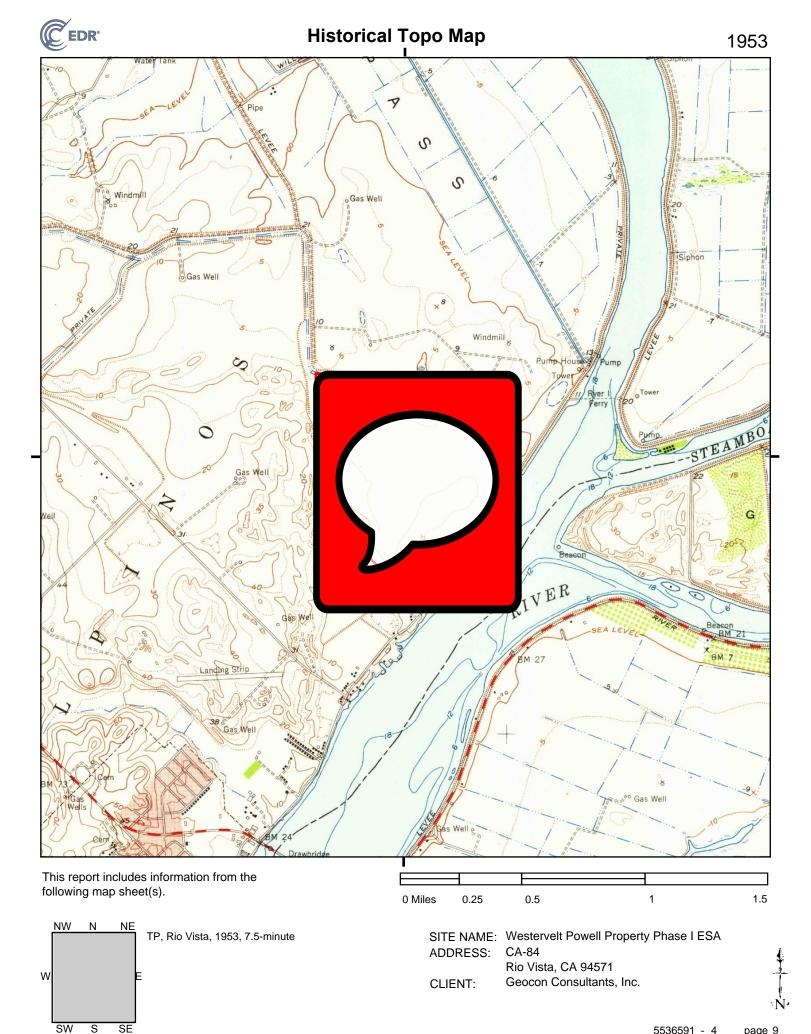
SITE NAME.	Westervelt Powell Property Phase I ESA
ADDRESS:	
	Rio Vista, CA 94571
CLIENT:	Geocon Consultants, Inc.

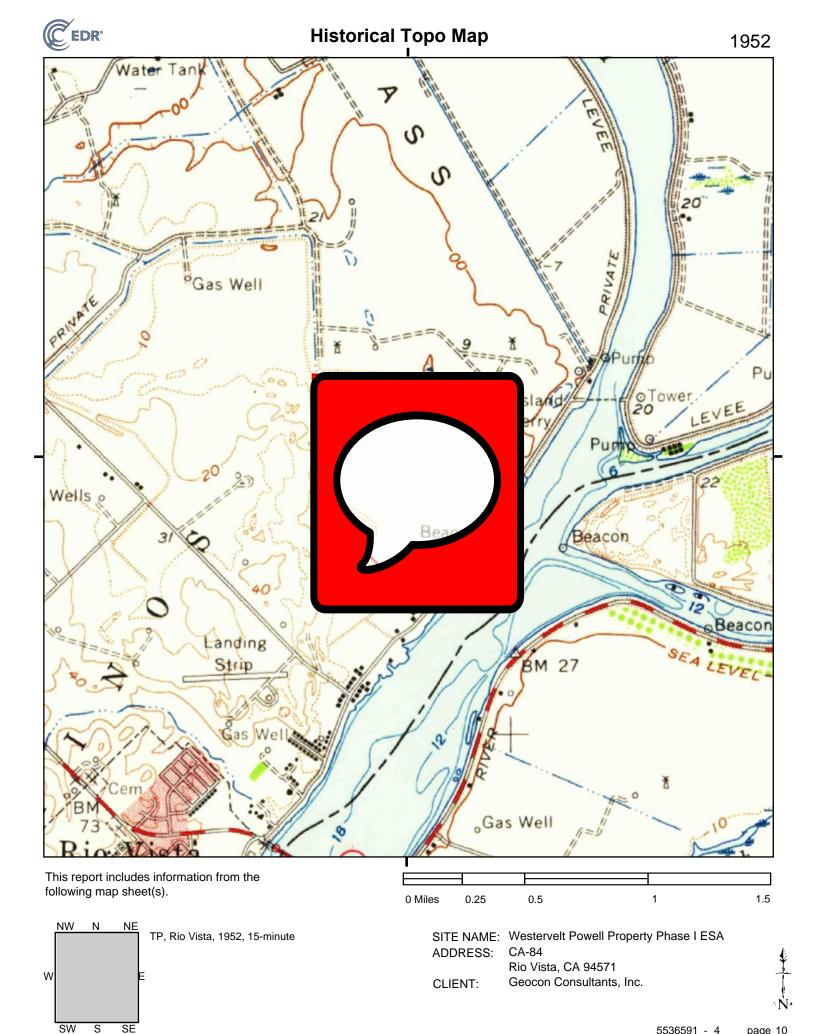


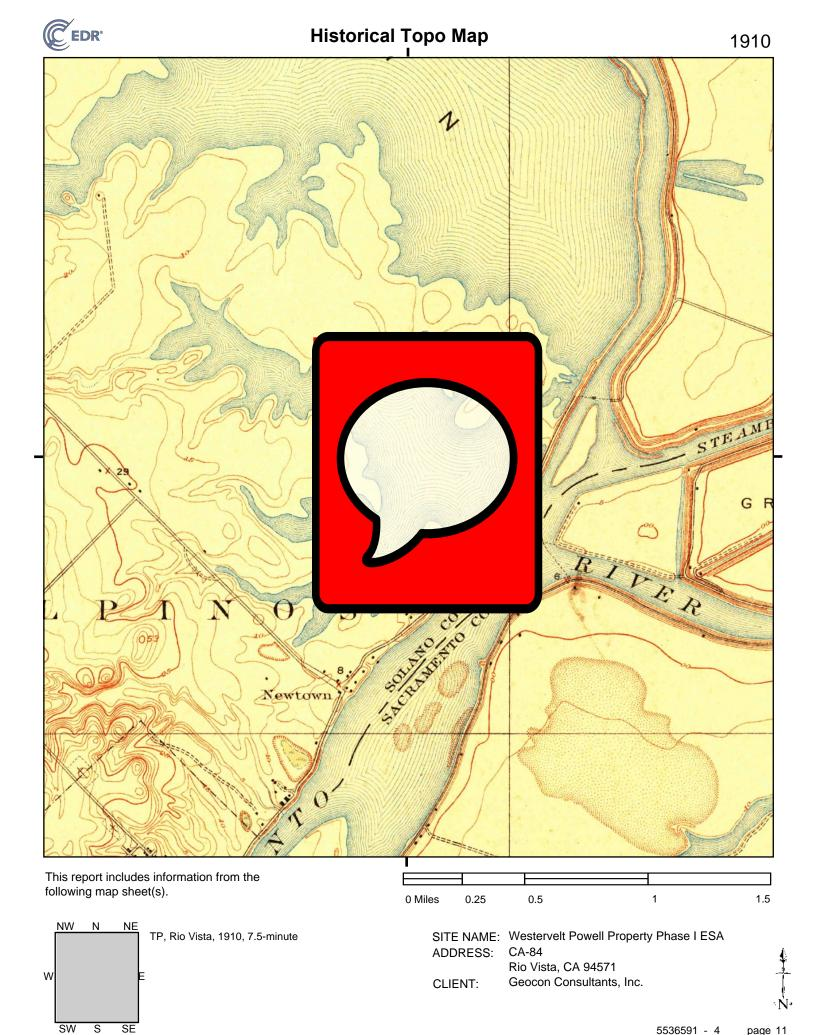
TP, Rio Vista, 1978, 7.5-minute











S

SE



Westervelt Powell Property Phase I ESA

CA-84 Rio Vista, CA 94571

Inquiry Number: 5536591.5 January 22, 2019

## The EDR-City Directory Image Report



6 Armstrong Road Shelton, CT 06484 800.352.0050 www.edrnet.com

## **TABLE OF CONTENTS**

## **SECTION**

**Executive Summary** 

Findings

**City Directory Images** 

*Thank you for your business.* Please contact EDR at 1-800-352-0050 with any questions or comments.

#### **Disclaimer - Copyright and Trademark Notice**

This Report contains certain information obtained from a variety of public and other sources reasonably available to Environmental Data Resources, Inc. It cannot be concluded from this Report that coverage information for the target and surrounding properties does not exist from other sources. NO WARRANTY EXPRESSED OR IMPLIED, IS MADE WHATSOEVER IN CONNECTION WITH THIS REPORT. ENVIRONMENTAL DATA RESOURCES, INC. SPECIFICALLY DISCLAIMS THE MAKING OF ANY SUCH WARRANTIES, INCLUDING WITHOUT LIMITATION, MERCHANTABILITY OR FITNESS FOR A PARTICULAR USE OR PURPOSE. ALL RISK IS ASSUMED BY THE USER. IN NO EVENT SHALL ENVIRONMENTAL DATA RESOURCES, INC. BE LIABLE TO ANYONE, WHETHER ARISING OUT OF ERRORS OR OMISSIONS, NEGLIGENCE, ACCIDENT OR ANY OTHER CAUSE, FOR ANY LOSS OR DAMAGE, INCLUDING. WITHOUT LIMITATION, SPECIAL, INCIDENTAL, CONSEQUENTIAL, OR EXEMPLARY DAMAGES. ANY LIABILITY ON THE PART OF ENVIRONMENTAL DATA RESOURCES, INC. IS STRICTLY LIMITED TO A REFUND OF THE AMOUNT PAID FOR THIS REPORT. Purchaser accepts this Report "AS IS". Any analyses, estimates, ratings, environmental risk levels or risk codes provided in this Report are provided for illustrative purposes only, and are not intended to provide, nor should they be interpreted as providing any facts regarding, or prediction orforecast of, any environmental risk for any property. Only a Phase I Environmental Site Assessment performed by an environmental professional can provide information regarding the environmental risk for any property. Additionally, the information provided in this Report is not to be construed as legal advice.

Copyright 2017 by Environmental Data Resources, Inc. All rights reserved. Reproduction in any media or format, in whole or in part, of any report or map of Environmental Data Resources, Inc. or its affiliates is prohibited without prior written permission.

EDR and its logos (including Sanborn and Sanborn Map) are trademarks of Environmental Data Resources, Inc. or its affiliates. All other trademarks used herein are the property of their respective owners.

## **EXECUTIVE SUMMARY**

## DESCRIPTION

Environmental Data Resources, Inc.'s (EDR) City Directory Report is a screening tool designed to assist environmental professionals in evaluating potential liability on a target property resulting from past activities. EDR's City Directory Report includes a search of available city directory data at 5 year intervals.

## **RECORD SOURCES**

EDR's Digital Archive combines historical directory listings from sources such as Cole Information and Dun & Bradstreet. These standard sources of property information complement and enhance each other to provide a more comprehensive report.

EDR is licensed to reproduce certain City Directory works by the copyright holders of those works. The purchaser of this EDR City Directory Report may include it in report(s) delivered to a customer. Reproduction of City Directories without permission of the publisher or licensed vendor may be a violation of copyright.



#### **RESEARCH SUMMARY**

The following research sources were consulted in the preparation of this report. A check mark indicates where information was identified in the source and provided in this report.

<u>Year</u>	<u>Target Street</u>	<u>Cross Street</u>	<u>Source</u>
2014		$\checkmark$	EDR Digital Archive
2010		$\checkmark$	EDR Digital Archive
		$\checkmark$	Haines Criss-Cross Directory
2005		$\checkmark$	EDR Digital Archive
		$\checkmark$	Haines Criss-Cross Directory
2000		$\checkmark$	EDR Digital Archive
		$\checkmark$	Haines Criss-Cross Directory
1995		$\checkmark$	EDR Digital Archive
		$\checkmark$	Haines Criss-Cross Directory
1990		$\checkmark$	Haines Criss-Cross Directory
1985		$\checkmark$	Haines Criss-Cross Directory
1980		$\checkmark$	Haines Criss-Cross Directory
1975		$\checkmark$	Haines Criss-Cross Directory

## FINDINGS

## TARGET PROPERTY STREET

CA-84 Rio Vista, CA 94571

<u>Year</u>	<u>CD Image</u>	<u>Source</u>	
<u>CA-84</u>			
2014	-	EDR Digital Archive	Street not listed in Source
2010	-	Haines Criss-Cross Directory	Street not listed in Source
2005	-	Haines Criss-Cross Directory	Street not listed in Source
2000	-	Haines Criss-Cross Directory	Street not listed in Source
1995	-	Haines Criss-Cross Directory	Street not listed in Source
1990	-	Haines Criss-Cross Directory	Street not listed in Source
1985	-	Haines Criss-Cross Directory	Street not listed in Source
1980	-	Haines Criss-Cross Directory	Street not listed in Source
1975	-	Haines Criss-Cross Directory	Street not listed in Source

## FINDINGS

## **CROSS STREETS**

<u>CD Image</u>

<u>Source</u>

## 60 RIVER RD

2014	-	EDR Digital Archive	Street not listed in Source
2010	-	Haines Criss-Cross Directory	Street not listed in Source
2005	-	Haines Criss-Cross Directory	Street not listed in Source
2000	-	Haines Criss-Cross Directory	Street not listed in Source
1995	-	Haines Criss-Cross Directory	Street not listed in Source
1990	-	Haines Criss-Cross Directory	Street not listed in Source
1985	-	Haines Criss-Cross Directory	Street not listed in Source
1980	-	Haines Criss-Cross Directory	Street not listed in Source
1975	-	Haines Criss-Cross Directory	Street not listed in Source

## RIVER RD

2014	pg. A2	EDR Digital Archive
2010	pg. A5	EDR Digital Archive
2005	pg. A8	EDR Digital Archive
2000	pg. A11	EDR Digital Archive
1995	pg. A13	EDR Digital Archive
1990	pg. A16	Haines Criss-Cross Directory
1990	pg. A17	Haines Criss-Cross Directory
1985	pg. A18	Haines Criss-Cross Directory
1985	pg. A19	Haines Criss-Cross Directory
1980	pg. A20	Haines Criss-Cross Directory
1980	pg. A21	Haines Criss-Cross Directory
1975	pg. A22	Haines Criss-Cross Directory
1975	pg. A23	Haines Criss-Cross Directory

**City Directory Images** 

Target Street

## RIVER RD 2014

50 ACOSTA, RAYMOND AHLSTROM, CRAIG ANDROSKI, DONNA J ATTERBURY, HEATHER **BLUE SHIELD/CONCUR** BROWN, HAZEL V BURKE, ELLEN T CAHILL, MARY A CASSELL, MARTIN D CAZAREC, MANUEL CHILDRESS, DON DIAZ, ROSA M FLAHERTY, MARK C GOAR, GARY K GOODIE, JOSE **GRIFFIN, JIM H** HOLLIDAY, KERRY A JOYNER, LARRY R JUSTICE, JUSTIN R LAUSTEN, CLAUDE N LIESKE, DONALD A LOFANO, LEN V MARSHALL, KARDN L MCCLURE, DAVID B MCCURDY, CLARENCE M MINGS, LYLE E MITCHELL, HAROLD G MYERS, BILL NICKELL, BILL J OHAN, JOHN OSTROM, ETHEL PIPPIN, NATHAN PRICE, ROBERT RAMOS, ELVIRA RATCHFORD, MIKE D RODIECK, JB B RODRIGUEZ, RAUL B SERPA, MICHAEL J SHULER, GARY SMITH, ARTHUR M SPANGLER, RICHARD A STEINEL, DAVID F STEVENSON, BEVERLY C THOMASON, FLOYD J **TURGEON, CAROL** UPTON, JAMES C VASSEUR, MARYANN VEGA, MIGUEL WEST WIND MOBILE HOME PARK WILSON, M E

-

Cross Street ✓ Source EDR Digital Archive

(Cont'd)

50	YORK, BILL H
50	YOUNGER, ROY T
60	CPN PIPELINE CO
150	RAMOS ROOFING
	SMITH ENGINEERING & CNSTR INC
160	CONTRA COSTA RADIATOR
	D D-M LEASING COMPANY INC
	DUTRA MATERIALS
	FRAMPTONS MARINE SERVICE
	RDA CONTRACTING INC
	U HAUL NEIGHBORHOOD DEALER
180	BARRIER SYSTEMS INC
	LINDSAY TRANSPORTATION
040	SAFE TECHNOLOGIES INC
240	SIMPSON, DANIEL OCCUPANT UNKNOWN,
300 314	ELLIOTT, GAYLE M
400	C & S AUTO PARTS
425	FANTACONI, FRAN M
441	OCCUPANT UNKNOWN.
450	OCCUPANT UNKNOWN,
460	BRONSON, ELIZABETH T
470	MITCHELL, GREGORY G
485	A&E DOOR SYSTEMS INC
	OCCUPANT UNKNOWN,
495	MADERE, MELISSA M
	YOZEN FROGURT
500	KING, RICHARD L
501	HALL, MARGARET D
502	
504	TOWNER, GREGORY S
504	MICHAEL, LESLIE J
505 507	OCCUPANT UNKNOWN,
507	DIRKS, BEVERLY A MS FARM CONSULTING
	SEVRTRN, FREDDIE
	STEVENSON, BASIL R
509	GANS, WALLACE J
510	GLOVER, LENNIS J
	MENDOZA, ANGEL
	TUCKETT, BRET C
	WILMOTH, NICK
511	COHN COMPUTING SERVICES
	OCCUPANT UNKNOWN,
	RIO VISTA YOUTH SERVICES
515	BANK, KAREN D
	CAMPBELL, WILLIAM C
	CAMPOS, MICHELE E
	DEKKER, DALE DENSON, IRENE A
	DENGON, INENE A

	Target Street	<u>Cross Street</u> ✓		<u>Source</u> EDR Digital Archive	
		RIVER RD	2014	(Cont'd)	
515	DUNCAN, KEN A FARMER, JOHNNY L GUNTON, CHEYENNE GURIDI, BARBARA LOPEZ, GILBERTO D MCKENZIE, AL POLK, JARED D RAE, TONYA SIMPSON, DAVID SMITH, NEFRITERI SORENSEN, JAMES A THOMPSON, RHONDA THREDGILL, CHARLES VAUGHAN, BEAU WILDMAN, MACOLM E				
520 550 615 650 680 685 690	WILLIAMS, FELICIA ALVAREZ, DOUGLAS E FARIAS, MONICA JIMENEZ, CARLOS V RAMIRES, JESUS TORRES, SAUL WOODWARD DRILLING DUTRA DREDGING CO DUTRA CONSTRUCTIO DELTA INDUSTRIAL PE HAYWORTH, WALLACE GARLICK, DONALD A	G COMPANY MPANY DN CO INC RPTS LLC			

Cross Street

Source EDR Digital Archive

### RIVER RD 2010

50 DAVIDSON, CYNDE DAVIS, ROBERT N DIAZ, ROSA M FLAHERTY, MARK GOODIE, SHIRLEY A **GRIFFIN**, JIM HENDERSON, BILLYE HOLLAND, ROBERT HOLLIDAY, ASHLEY JENSEN, JAMES A JOHNSON, JEFFREY JOYNER, LARRY R LAUSTEN, ROSELINDA L MACKEY, LINDA K MADER, EILEEN E MADISON, DAISY J MALONE, TINO MARLOWE, JESSICA MARSHALL, KARDN L MCCLURE, DAVID B MCKINNEY, RICK MINGS, LYLE MITCHELL, TERI MORELL, ELEANOR D MORTON, TRINIDAD C NICKELL, BILL J OHAN, JOHN ORTEGA, LORRAINE PERRY, WILLIAM H RAMIREZ, LUIS T RAMOF, E RAMOS, ELVIRA RODIECK, JB B SAINT-JOHN, B SERPA, MICHAEL J SMITH, RICHARD R SMITHER, THERESA L SPANGLER, RICHARD A STARK, REBECCA A STEINEL, DAVID F STEVENSON, BEVERLY C STJOHN, BARBARA J TALBERT, BOB G TEJEDA, NATALIA WEST WIND MOBILE HOME PARK YORK, BILL H 60 **CPN PIPELINE CO** 150 **RIVER CITY READY MIX** SMITH ENGINEERING & CNSTR INC **BAYSIDE SMOG** 160

-

Cross Street ✓ Source EDR Digital Archive

# RIVER RD

(Cont'd)

2010

160	CONTRA COSTA RADIATOR
180	SAFE TECHNOLOGIES INC
240	SIMPSON, DANIELLE
300	OCCUPANT UNKNOWN,
314	ELLIOTT, GEORGE E
400	C & S AUTO PARTS
425	FANTACONI, FRAN M
440	RIVER ROAD STORAGE
450	OCCUPANT UNKNOWN,
460	BRONSON, ELIZABETH T
470	STONE, STEPHINE
485	A&E DOOR SYSTEMS INC
	NICOL, ERIC E
495	YOZEN FROGURT
500	KING, RICHARD L
501	OCCUPANT UNKNOWN,
502	METZLER, RANDALL C
	SWOOPES, NATHASHA R
	TIMMEL, WILLIAM A
503	
504	DIDONNA, NICHOLAS I
505	
507	DIRKS, BEVERLY A
	MS FARM CONSULTING
	OCCUPANT UNKNOWN,
509	STCLAIR, LISA MAUS, ROBERT W
509 510	DEMENDOZA, CRISTINA G
510	DYER, HARVEY
	GLOVER, LENNIS
	MENDOZA, ANGEL
	TUCKETT, BRET C
	WILMOTH NICHOLAS
511	COHN, BRENT
515	BANK, KAREN D
	BOWERS, JAMES R
	CARVALHO, KATHY I
	DUNCAN, KEN A
	FARMER, MELISSA
	GUNTON, KOTA
	HARDESTY, RANDOLPH W
	HULKA, EDWARD H
	LORUSSO, KATHERINE A
	MCKENZIE, AL
	MCLITUS, JULIE
	NEWSOM, VIOLA M
	OESTREICH, JOSEPH
	TILLERY, JASON C
	WABER, JESSE J
	WILDMAN, MALCOLM

Target	Street	

\_

(Cont'd)

### RIVER RD 2010

520 ALVAREZ, DOUGLAS E **GUTIERREZ, LUIS I** JIMENEZ, CARLOS V PEREZ, SANDRA TORRES, SAUL 550 WOODWARD DRILLING COMPANY 615 DUTRA DREDGING COMPANY 650 DUTRA CONSTRUCTION CO INC DELTA INDUSTRIAL PRPTS LLC 680 685 HAYWORTH, WALLACE R 690 GARLICK, DONALD A OCCIDENTAL TRANSACTION 1 LLC 750

Cross Street

Source EDR Digital Archive

#### RIVER RD 2005

50 BYRD, EUGENE N CASSELL, WARREN CONNOLLY, DENNIS COX, JOANNE J CROUSON, HAZEL DEGIOBBI, RUTH M DICKERSON, A J DOTSON, NANCY J EMERY, RENATE C GAMAZA, DENNIS GOODIE, SHIRLEY A HARCARIK, RON HOLMES, WILLIAM H JOHNSON, TROY JUSTICE, JAY R KENDALL, ROBERT A KINNEY, MICHAEL W LAUSTEN, CLAUDE N LESLIE, JERI S MADER, EILEEN E MARCANTELLI, RICHARD R MARSHALL, KARDN L MCKINNEY, RICK MENDELL, EVELYN MORELL, ELEANOR MORTON, TRINIDAD C NICKELL, BETTY NICKELL, BILL J OHAN, JOHN OSTROM, BYRON L RABSKA, WILLIAM G RAMOF, E RAMOS, ELVIRA RODIECK, JB B SERPA, MICHAEL J SHROYER, DONALD M SMITHER, THERESA L SPANGLER, CHARLES W STEVENSON, BEVERLY C STJOHN, BARBARA J TALBERT, BOB G TRIPLETT, JOHN G WEST WIND MOBILE HOME PARK WRAY, JIM WRIGHT, OUITA F YOUNGER, MICHAEL 60 CALPINE PIPELINE CO 160 AMERICAN PILE DRIVING EQP AMERICAN PILEDRIVING EQUIPMENT D D-M LEASING INC

-

Cross Street ✓ Source EDR Digital Archive

RIVER RD

(Cont'd)

2005

160	DUTRA TRAVEL INC
180	BARRIER SYSTEMS INC
	SAFE TECHNOLOGIES INC
240	SIMPSON, DANIELLE
300	ELLIOTT, GARY A
314	ELLIOTT, GEORGE E
400	C & S AUTO PARTS
425	KEELER, MARTIN D
440	RIVER ROAD STORAGE
450	BAILEY, SAMUEL
460	BRONSON, ELIZABETH T
485	A&E DOOR SYSTEMS INC
	NICOL, ERIC E
495	YOZEN FROGURT
500	KING, RICHARD L
501	CLEANERS A DOW JASONS
	HALL, MARGARET D
502	ESCALANTE, MARIO
	JACKOVICK, KATHY A
	NOBLE, TATIANNA Y
	RODRIGUES, BRIAN
	ZIMMERMAN, CARYL M
503	WOODS, RICHARD
505	SEWELL, ANDY
507	MS FARM CONSULTING
	OCCUPANT UNKNOWN,
500	STEVENSON, BASIL R
509	MAUS, ROBERT W
510	MENDOZA, ANGEL WILMOTH NICHOLAS
511	OCCUPANT UNKNOWN,
515	AZEVEDO, ARTHUR F
515	BOWERS, JAMES R
	BROWN, MICHAEL
	BYRNE, JOHN S
	CAMPBELL, C
	CANDLER, HILDA
	DENSON, WILLIAM N
	FREITAS, MIKE
	GARD, N K
	GOODWIN, ALAN E
	HARDESTY, RANDOLPH W
	HUNTER, KEVIN G
	LUDLOW, ROBERT L
	MCKENZIE, AL
	NEWSOM, VIOLA M
	PADILLA, ANNETTE C
	WABER, JESSE J
520	ALVAREZ, DOUGLAS E
	JIMENEZ, CARLOS V

### RIVER RD

(Cont'd)

2005

520 MARTINEZ, BENITO L MURILLO, MARIO

\_

- SANCHEZ, GEORGE
- 550 WOODWARD DRILLING COMPANY
- 615 DUTRA DREDGING CO
- 680 PAUL GRAHAM DRILLING & SVC CO
- 685 HAYWORTH, WALLACE R
- 690 GARLICK, DONALD A
- 750 DUTRA CONSTRUCTION CO INC GAINES WELL SERVICE VINTAGE PETROLEUM INC

Source EDR Digital Archive

#### RIVER RD 2000

BELLMORE, ALICE 50 BIRD, N BOCKMAN, ROY CHAPMAN, J M DICKERSON, A J EMERY, RENATE C EVANS, JOHN K GAMAZA, P GOODIE, S LECOMPTE, HELEN MADER, GEORGE E MARSHALL, GEORGE MITCHELL, R MORELL, NORMAN R MORTON, HELLEN NETTLES, ERNEST W OHAN, JOHN RAMOF, E ROMERO, DANIEL L SANTOS, MANUEL SEPRA, PHILIP SHROYER, DONALD M SMITHER, THERESA STEVENSON, B STJOHN, BARBARA TALBERT, BOB TURNER, E VEST, MINNIE WEST WIND MOBILE HOME PARK YOUNGER, EVERETT W 60 VINTAGE PETROLEUM INC 150 RAMOS FRANKLIN D 160 **DD-M LEASING INC** DUTRA TRAVEL INC 180 BARRIER SYSTEMS INC 302 CLEVELAND DRILLING INC 314 ELLIOTT, GEORGE E 400 C & S AUTO PARTS 441 OCCUPANT UNKNOWN, 450 OCCUPANT UNKNOWN, 460 AREVALO, ALFREDO 470 AVERY, ALAN 485 NICOL, ERIC 500 KING, RICHARD L 503 LORENZ, ELVEN A RIVER CITY BUSINESS SERVICES 504 OCCUPANT UNKNOWN, 505 OCCUPANT UNKNOWN, 507 HUMENYIK, BARRY J MS FARM CONSULTING

-

2000

### RIVER RD

(Cont'd)

509	OCCUPANT UNKNOWN,
510	MENDOZA, ANGEL
	PYBURN JERRY SIGN SYSTEMS
511	OCCUPANT UNKNOWN,
515	ALZIEBLER, ROBERT K
010	BOWERS, JAMES R
	GILMORE, ANTHONY S
	HILL, JAMES
	MACKENZIE, AL
	MYERS, C D
	RIVER BANK MOBILE HOME PARK
	SANDOVAL, R A
	SCHMIDT, LLOYD
520	JIMENEZ, CARLOS V
	MARTINEZ, MARJORY A
	ROBINSON, DEL
	SANCHEZ, GEORGE
550	DANNY THOMAS CUSTOM WELDING
	WOODWARD DRILLING COMPANY
680	CONTROLLED DIRECTIONAL INC
	GRAHAM PAUL DRILLING & SVC CO
	RIG LIFTS
685	

685 OCCUPANT UNKNOWN,690 GARLICK, RONALD

Cross Street

Source EDR Digital Archive

### RIVER RD 1995

50 BELLMORE, A BIRD, N BOCKMAN, ROY **BROWN, CHESTER** CHAPMAN, SYDNEY CONTRERAS, J DELOUIZE, MARY DICKERSON, A J EMERY, RENATE C EVANS, JOHN K FILBERT, ELMER GAMAZA, P GOODIE, S HOLLIDAY, K HOLMES, WILLIAM H JENSEN, JAMES A JORDAN, EARL LECOMPTE, HUGO R MADER, GEORGE E MARSHALL, GEORGE JR MCKINNEY, V E MITCHELL. R MORELL, NORMAN R MORTON, DONALD E NETTLES, REUBEN OHAN, JOHN OPPENHOUSE, HENRY PIERSON, LESLIE RAMOF, E ROSS, T G RUYLE, LISA SANTOS, MANUEL SHIRTS, DENZIL SHROYER, DONALD M SMITH, RUTH G SMITHER, THERESA STEVENSON, B STJOHN, B THIEME, M TURNER, E VEST, JOHN WEST WIND MOBILE HOME PARK WILSON, OLIVER YOUNGER, EVERETT W 150 LIRA, AMELIA **RIVER CITY READY MIX** SMITH ENGINEERING & CNSTR INC 180 BARRIER SYSTEMS INC 240 THREE SANDS BASBAL GOLF RANGE 314 ELLIOTT, GEORGE E

Target	Street	

-

Cross Street ✓

1995

Source EDR Digital Archive

# RIVER RD

(Cont'd)

400	C & S AUTO PARTS
	COSTA & SMITHER TOWING
	OCCUPANT UNKNOWNN
425	OCCUPANT UNKNOWNN
450	FROST, STEVE
460	NEADE, VICKI
470	ROWLES, DENNY
500	KING, RICHARD L
500 501	OCCUPANT UNKNOWNN
502	HERNANDEZ, EMMA O
502	MAXWELL, STANLEY
	METCALF, GAIL
503	KATSUKI, DENNIS
503 504	GALLAGHER, JACK
504 505	OCCUPANT UNKNOWNN
505 507	
510	CLEMENT, JEFF PYBURN JERRY SIGN SYSTEMS
<b>E</b> 4 4	
511	UPHAM, EVERETT C
515	BALLARD, BILL
	BANKS, KAREN
	BURDICK, BYRON
	COLEGROVE, L L
	DAVIS, ROBERT
	DUNCAN, KEN
	GAUSTAD, W J
	GILMORE, ANTHONY S
	HILL, JAMES
	HUNTER, L
	LESLEY, KENNETH J
	MOCABEE, BARRY
	MOORE, BARBARA
	NEWSOM, O L
	RIVER BANK MOBILE HOME PARK
	ROSE, M M
	SHELDON, MINNIE
	SMITH, GEORGE A
	STROPEK, FRANK
520	ALVAREZ, DOUGLAS
	DUCKETT, WILLIAM
	JIMENEZ, CARLOS V
	ROBINSON, DEL
	SANCHEZ, GEORGE
550	FISHER BROS INC
575	OCCUPANT UNKNOWNN
680	GRAHAM PAUL DRILLING & SVC CO
	RIG LIFTS
685	OCCUPANT UNKNOWNN
690	GARLICK, RONALD

	Target Street	Cross Street		<u>Source</u>	
	-	$\checkmark$		EDR Digital Archive	
		RIVER RD	1995	(Cont'd)	
750	DCC ENGINEERING C	O INC			
	RECLAMATION SERV				

-

Source Haines Criss-Cross Directory

IO VISTA	
50 BILLS VILLA	
ADCOCK Charles	374-2220 5
ANDERSON Robert L	374-2096
BARNES Darwin G	374-2985
BECKHAM Robert A	374-2477
BELL Frank	374-5738 3
BELLMORE A	374-2109 5
BENNETT Mary A BENSON Russell M	374-2654
*BILLS VILLA	374-2810 374-6389
BIRD N	374-5366
BOCKMAN Roy	374-2351
BROWN Chester	374-2909 1
BROWN Monty D	374-2441 8
CHAMBERS Francis L	374-5716 +0
CHAPMAN Sydney	374-6653
COLE W CONTRERAS J	374-2786 374-6759
DAFNIS Marie C	374-5819
DANVERS Joan	374-5254 6
DICKERSON A J	374-2602 +0
DUNCAN Edwin	374-5624
EVANS John K	374-5403 8
FILBERT Elmer	374-2969
GAMAZA P	374-2379 8
GRAHAM Robert HACK Leland	374-2159 374-2898
HANSEN Vernon	374-6698 4
HOLM V	374-5360
JONES A M	374-5014 7
JORDAN Earl	374-6610
LECOMPTE Hugo R	374-5545
LERNER Ernie	374-5812
LERNER Nena	374-5812 374-2905
MACHADO Constance F MADER George E	374-2905
MCKINNEY V E	374-2528
MCWATTERS H H	374-5394
MITCHELL Basil	374-2444
MORELL Norman R	374-2140 9
MORTON Donald E Mrs	374-6759
MUELLER Fred	374-5156
NETTLES Reuben	374-2739 8
OHAN John OPPENHOUSE Henry	374-5672 8
PRATHER Bernard	374-5196
ROSE P N	374-2619
SHIRTS Denzil	374-5019 2
SHROYER Donald M	374-5106
SMITH Ruth G	374-5081
SMITHER Theresa	374-5312 6
STANPHILL Glenn STEVENSON B	374-2013 374-2279
STJOHN B	374-2279 374-5148 6
THIEME M	074 0774
TUCKEY Dorothy	374-6044 8
VEST John	374-2283
WAY Clyde	374-5450 +0
WEAK James	374-2937
WHITE William S	374-2632 8
WILSON Oliver YOUNGER Everett W	374-2650
SO	374-5822 8

-

Source Haines Criss-Cross Directory

RIVER		4571 CONT.
150	<b>*RIVER CTY READY MIX</b>	374-5763 1
	<b>*SMITH ENGNRNG&amp;CONST</b>	374-5336
207	XXXX	00
300	GAUSTAD Walt J	374-6568 6
302	*MCKINNEY DRILLING	374-6622 6
JUL	*THREE SANDS COMPANY	374-2124 9
	*WEST COAST CRANE	374-6774 5
314	ELLIOTT George E	374-2241
-	*A A A CA STATE ASN	374-2820+0
400		
	*COSTA&SMITHER TOWNG	
	*SCHOLTING CHARLES	374-2820
425	XXXX	00
441	XXXX	00
450	FROST Steve	374-2106 3
460	XXXX	00
470	WINTERS Danny	374-5823 8
485	XXXX	00
495	GULLION Drew Rev	374-2276 +0
500	KING R L	374-2209
501	RAMIREZ Herman	374-5923 2
	RAMIREZ Mary	374-5923
502	XXXX	3/4-5923
502		
		374-5917 9
504	GALLAGHER Jack	374-2776
505	XXXX	00
507	FRIEDEL L M	374-2634 9
	HEAL Coleen	374-4357 +0
	HEAL Gary Jr	374-4357 +0
5 1	KATSUKI Dennis	374-6393 2
509	XXXX	00
510		374-5543 +0
511	UPHAM Everett C	374-2090 6
515	RIVER BANK MBL HM	514-2000 0
515		274 5770 0
	BERG Jerome O	374-5778 2
	BRODERICK E	374-2231 1
	COLEGROVE L L	374-2613 3
	COLLIER Ann	374-5166
	DAVIS Anna	374-4325 +0
	DAVIS Robert	374-4325 +0
	DRAKE Robert	374-5090 7
CO.	GILMORE Anthony S	374-2368
	<b>GOODWIN Charles</b>	374-5662 9
	HILL James	374-6138 4
	HUNTER Gregory	374-5023 2
	HUNTER Lawrence	374-5593
	JOHNSON Ethel M	374-5488 1
	LANZ James F	
		374-2668 1
	LENCIONI Louis J	374-2007 3
	NEWSOM O L	374-2851 2
	PRITCHARD J L	374-5561
	<b>*RIVER BNK MBL HM PK</b>	374-9992
	ROSE N G	374-5117
	SHELDON Minnie	374-2625
515	MOL-MORE SHOW SHOWS	HEMON
	ALVAREZ Lupe	374-6180 +0
550		374-6353
620	XXXX	
630	XXXX	00
680	*GRAHAM P DRILLING	374-5123 3
123	*GRAHAM P J DRILLING	374-6712
685	XXXX	00
690	GARLICK Ronald	374-2487
750	<b>*DUTRA CONSTRUCTION</b>	374-6339 6
	<b>*DUTRA DREDGING CO</b>	374-5701 4
	*SHELLMAKER INC	374-6901 6
NO #	BALDWIN Page Jr	374-5551
		374-2008 6
10 #		11 NEW
	17 BUS 110 RES	IT NEW

-

Source Haines Criss-Cross Directory

RIVER RD 94571 RIO VISTA	NAPA	
50 BILLS VILLA		1
ADCOCK CHARLES	374-2220 +5	
ANDERSON ROBERT L		
	374-5396 6	
ASPINWALL JOHN	374-6320 1	
BARNES DARWIN G	374-2985 9	
BECKHAM ROBERT A	374-2477	
BELL FRANK	374-5738 3	
BELLMORE A	374-2109 +5	
BENNETT MARY A	374-2654	
BENSON RUSSELL M	374-2810	
BILLS VILLA	374-6389	
BIRD CHESTER R	374-5366	
BITZER CARLTON	374-2085 6	
BOCKMAN ROY	374-2351 9	1
BRINSER CLINTON W	374-5449 9	
BROWN CHESTER	374-2909 1	
BURGESS SUSAN	374-6209 4	
CHAPMAN SYDNEY	374-6653 9	
COLE W	374-2786	
CONTRERAS J	374-6759 9	
COX VERNE E	374-5539 6	
DAFNIS MARIE C	374-5819 8	
DELP ADAM	374-6662 1	
DRAKE LEONARD E	374-2963 0	
DRAKE WESLEY T	374-5808 8	
DUNCAN EDWIN	374-5624 7	
ELLIS R L	374-2762	
FILBERT ELMER	374-2969	
GRAHAM ROBERT	374-2159	1

-

Source Haines Criss-Cross Directory

RIV	ER RD	1985
RIVER	RD S	374-2898
	HANSEN VERNON	374-2898 4
	HARRIS CHRYSTAL L	374-5557 9
	HENDRIX JAMES W	374-2431 +5 374-5360 8
	JORDAN EARL	374-6610
a street	KINCAID S W LANDON K M	374-2565 374-2561 0
12000	LAWSON JERRY	374-6633 0
	LECOMPTE HUGO R LOKEY FRANK S	374-5545 1 374-5382 +5
	MACHADO CONSTANCE F	374-2905 +5
	MADER GEORGE E MARTIN D L	374-5919 +5 374-5218
	MCKINNEY V E MCWATTERS H H	374-2528
	MEDEIROS ANTHON	374-5394 374-2448 6
	MITCHELL BASIL MORTON DONALD E MRS	374-2444 374-6759
	MUELLER FRED	374-5156
	MYERS J C OLIVER J J	374-5316 374-2418 3
	OPPENHOUSE HENRY	374-2199 3
	PRATHER BERNARD QUINLIVEN CLYDE	374-5196 2 374-5289
	ROSE P N	374-2619
	SHIRTS DENZIL SHROYER DONALD M	374-5019 2 374-5106
	SMITH RUTH G	374-5081 +5
		374-2013 374-2386 8
	STEVENSON F R	374-2279
	THIEME M VEST JOHN	374-2774 374-2283 1
	VEST JOHN WEAK JAMES	374-2937
	WHITE WILLIAM S WILSON OLIVER	374-5961 1 374-2650
	WOODS OTIS	374-5505 7
50 60	CHEVRON USA INC	374-6332 9
150	RIVER CTY READY MIX	374-5763 1
207	SMITH ENGNRNG&CONST XXXX	374-5336 9 00
300 302	XXXX	00
302	NORTHERN TRCK&CRANE WEST COAST CRANE	374-2124 374-6774 +5
314	ELLIOTT GEORGE E	374-2241
400	CAS AUTO WRECKING SCHOLTING CHARLES	374-2820 374-2820
425	WILSON YVONNE HIGHLEY EARL K FROST STEVE	374-5444
441 450	FROST STEVE	374-2691 374-2106 3
	KERR RONNA D	374-2106 3
460 470	XXXX NELSON LES	00 374-2918 +5
485	XXXX	00
495 500	CONTRADES DOMINIC KING R L	374-6192 4 374-2209
501	RAMIREZ HERMAN	374-5923 2
502 503	TURK JOSEPH XXXX	374-6244 +5 00
504 505	GALLAGHER JACK MARTIN E J	374-2776 374-6194 4
507A	KATSUKI DENNIS	374-6393 2
509 510	AMINOIL U S A	00 374-5499 9
	LARSEN PETE	374-6183 4
511 515	XXXX RIVER BANK MBL HM	00
	ALVES JOE R	374-2859 +5
	BARBEE KARL BERG JEROME O	374-2920 9 374-5778 2
	BRODERICK KENNETH	374-2231 1
	COLEGROVE L L COLLIER ANN	374-2613 3 374-5166
	CUTINO TOM J	374-5245 +5
	GILMORE ANTHONY S GRUNDY VERDA	374-2368 0 374-2441 3
	HANSEN F W	374-2779
	HIGGINS WM HILL JAMES	374-5911 +5 374-6138 4
2413	HOLT A M	374-6078 +5
	HUNTER GREGORY HUNTER LAWRENCE	374-5023 2 374-5593 7
	HUNTER ROBT A	374-5629 3
	JOHNSON ETHEL M	374-5488 1 374-2668 1
	LENCIONI LOUIS J	374-2007 3
	MCANDREWS WILLIAM NEWSOM O L	374-5085 2 374-2851 2
	PRITCHARD J L	374-5561 374-2481 3
	PRYS ROBERT REDINGTON JUANITA	374-5536
	REDINGTON JUANITA RIVER BNK MBL HM PK	374-5536 374-9992
	REDINGTON JUANITA RIVER BNK MBL HM PK ROBERTS ERNEST ROSE N G	374-5536 374-9992 374-2186 4 374-5117 6
	REDINGTON JUANITA RIVER BNK MBL HM PK ROBERTS ERNEST ROSE N G ROUDA SAMUEL B	374-5536 374-9992 374-2186 4 374-5117 6 374-5786 2
	REDINGTON JUANITA RIVER BNK MBL HM PK ROBERTS ERNEST ROSE N G ROUDA SAMUEL B SHELDON MINNIE SHELDON MINNIE	374-5536 374-9992 374-2186 4 374-5117 6 374-5786 2 374-2625 8 374-2051 6
615	REDINGTON JUANITA RIVER BNK MBL HM PK ROBERTS ERNEST ROSE N G ROUDA SAMUEL B SHELDON MINNIE	374-5536 374-9992 374-2186 4 374-5117 6 374-5786 2 374-2625 8
515 520	REDINGTON JUANITA RIVER BNK MBL HM PK ROBERTS ERNEST ROJEA SAMUEL B SHELDON MINNIE SMITH MAXINE YOUNG ERWIN BURKE WILLIAM	374-5536 374-9992 374-2186 4 374-5117 6 374-5786 2 374-2625 8 374-2051 6 374-5066 + 5 374-50700 + 5
520 550	REDINGTON JUANITA RIVER BNK MBL HM PK ROBERTS ERNEST ROSE N G ROUDA SAMUEL B SHELDON MINNIE SMITH MAXINE YOUNG ERWIN BURKE WILLIAM FISHER BROS INC	374-5536 374-9992 374-2186 4 374-5176 2 374-5786 2 374-5786 2 374-2625 8 374-2051 6 374-5051 6 374-5066 + 5 
520	REDINGTON JUANITÀ RIVER BINK MBL HM PK ROBERTS ERNEST ROSE N G ROUDA SAMUEL B SHELDON MINNIE SMITH MAXINE YOUNG ERWIN BURKE WILLIAM FISHER BROS INC PAC INTL PIPE&ENGR SUGAR MHTN CONCRETE	374-5536 374-2186 4 374-5117 6 374-5117 6 374-5265 8 374-2625 8 374-2051 6 374-2051 6 374-506 + 5 374-500 + 5 374-6353 374-6173 4 374-6179 4
520 550 620	REDINGTON JUANITA RIVER BANK MBL HIL PK ROBERTS ERNEST ROSE N G ROUDA SAMUEL B SHELDON MINNIE SHELDON MINNIE YOUNG ERWIN BURKE WILLIAM FISHER BROS INC PAC INTL PIPE&ENGR SUGAR MINTN CONCRETE GRAHAM F J DRILLING	374-5536 374-2186 4 374-5117 6 374-5117 6 374-5786 2 374-2625 8 374-2625 8 374-2625 8 374-2051 6 374-5066 + 5 374-5066 + 5 374-5173 4 374-6173 4 374-6179 4 374-6172 8
520 550 620 630	REDINGTON JUANITA RIVER BAN WBL HI PK ROBERTS ERNEST ROSE N G ROUDA SAMUEL B SHELDON MINNIE SMITH MAXINE YOUNG ERWIN BURKE WILLIAM FISHER BROS INC PAC INTL PIPE&ENGR SUGAR MINTN CONCRETE GRAHAM P JO DRILLING GRAHAM PAUL DRILLING XXXX	374-5536 374-9992 374-2186 4 374-5117 6 374-5786 2 374-5786 2 374-2625 8 374-2051 6 374-5051 6 374-5056 +5 374-5053 374-6173 4 374-6173 4 374-6172 8 374-5123 3 00
520 550 620 630 680 685 690	REDINGTON JUANITA RIVER BANK MBL HIB PK ROBERTS ERNEST ROSE N G ROUDA SAMUEL B SHELDON MINNIE SMITH MAXINE YOUNG ERWIN BURKE WILLIAM FISHER BROS INC PAC INTL PIPE&INGR SUGAR MINTN CONCRETE GRAHAM P JO DILLLING XXXX CARLICK RONALD	374-5536 374-9992 374-2186 4 374-5117 6 374-5786 2 374-2625 8 374-2625 8 374-2051 6 374-5066 +5  374-6353 374-6179 4 374-6179 4 374-6172 8 374-6172 8 374-5123 3 00 374-2487 6
520 550 620 630 680 685	REDINGTON JUANITA RIVER BAN WBL HM PK ROBERTS ERNEST ROSE N G ROUDA SAMUEL B SHELDON MINNIE SMITH MAXINE YOUNG ERWIN BURKE WILLIAM FISHER BROS INC PAC INTL PIPE&ENGR SUGAR MINTN CONCRETE GRAHAM P JO DILLING GRAHAM PAUL DRILLING XXXX	374-5536 374-9992 374-2186 4 374-5117 6 374-5786 2 374-5786 2 374-2625 8 374-2051 6 374-5051 6 374-5056 +5 374-5053 374-6173 4 374-6173 4 374-6172 8 374-5123 3 00
520 550 620 630 680 685 690 750	REDINGTON JUANITA RIVER BIN WBL HIM PK ROBERTS ERNEST ROSE N G ROUDA SAMUEL B SHELDON MINNIE SMITH MAXINE YOUNG ERWIN BURKE WILLIAM FISHER BROS INC PAC INTL PIPEAENGR SUGAR MHTN COMCRETE GRAHAM P J DRILLING GRAHAM PAUL DRILLNG GRAHAM PAUL DRILLNG JUCX GABLICK RONALD DUTRA CONST CO DUTRA CONST CO DUTRA CONST CO	374-5536 374-9992 374-2186 4 374-5176 2 374-525 8 374-525 8 374-525 8 374-525 8 374-506 5 374-506 5 374-500 5 374-500 5 374-512 374-512 374-51
520 550 620 630 680 685 690	REDINGTON JUANITA RIVER BANK MBL HIL PK ROBERTS ERNEST ROSE N G ROUDA SAMUEL B SHELDON MINNIE SMITH MAXINE YOUNG ERWIN BURKE WILLIAM FISHER BROS INC FISHER BROS INC FISHER BROS INC FISHER BROS INC FISHER BROS INC GRAHAM PAUL DRILLING XXXX GARLICK RONALD GARLICK RONALD DELTA SERVICES LTD DUTRA CONST CO	374-5536 374-2982 374-2186 4 374-5786 2 374-2625 8 374-2625 8 374-2051 6 374-2051 6 374-5066 +5 374-6335 374-6179 4 374-6179 4 374-6179 8 374-5123 3 00 374-5123 3 374-51613 7 374-6513 7 374-6513 8 374-6513 8 374-6513 8 374-6513 8 374-6513 8 374-6513 8 374-6513 8 374-6513 8 374-6513 8 374-6513 8 374-6513 8 374-5518 8 374-5518 8 374-5718 8 374-5718 8 374-5718 8 374-5718 3
520 550 620 630 680 685 690 750 NO #	REDINGTON JUANITA RIVER BANK MBL HIL PK ROBERTS ERNEST ROSE N G ROUDA SAMUEL B SHELDON MINNIE SMITH MAXINE YOUNG ERWIN BURKE WILLIAM FISHER BROS INC PAC INTL PIPEAENGR SUGAR MINTN CONCRETE GRAHAM PAUL DRILLING XXXX GARLICK RONALD DELTA SERVICES LTD DUTRA CONST CO DUTRA CONST CO DUTRA CONST CO DUTRA CONST CO DUTRA CONST CO DUTRA CONST CO DUTRA CONST CO	374-5536 374-9992 374-2186 4 374-5786 2 374-2625 8 374-2625 8 374-2051 6 374-2051 6 374-2051 6 374-5066 +5 374-6173 4 374-6173 4 374-6173 4 374-613 7 374-613 7 374-633 8 00 374-5701 4 374-5701 8 374-5701 8 374-5701 8 374-5701 8 374-5701 8 374-5701 8 374-5701 8 374-5701 8 374-5701 8 374-5701 8 374-5701 8 374-5701 374-5700 374-57000 374-57000 374-57000 374-57000 374-5700000000000000000000000000000000000

-

Source Haines Criss-Cross Directory

	ADDA MARADOM STREAM	
50	BILLS VILLA	
	ANDERSON ROBERT L	374-2096
	ANDREW J B	374-5396 6
	BARNES DARWIN G	374-2985 9
	BECKHAM ROBERT A	374-2477
	BENNETT MARY A	374-2654
	BENSON RUSSELL M	374-2810
*	BILLS VILLA	374-6389
	BIRD CHESTER R	374-5366
	BITZER CARLTON	374-2085 6
	BOCKMAN ROY	374-2351 9
	BRINSER CLINTON W	374-5449 9
	BURKE ALICE O	374-5485
	CARTER RICK	374-2243 8
	CHAPMAN SYDNEY	374-6653 9
	COLE W	374-2786
	CONTRERAS J	374-6759 9
	COX VERNE E	374-5539 6
	DAFNIS MARIE C	374-5819 8
	DRAKE LEONARD E	374-2963+0
	DRAKE WESLEY T	374-5808 8
	DUNCAN EDWIN	374-5624 7
	ECKARD ALICE BURKE	374-5485
	ELLIS R L	374-2762
	EYMAN JESSE R JR	374-5948+0
	FILBERT ELMER	374-2969
	GRAHAM ROBERT	374-2159
	HACK LELAND HARRIS CHRYSTAL L	374-2898
	HARRIS CHRYSTAL L	374-5557 9
	HISE FRED	374-2567
	HOLM V HOLMES CHARLES C	374-5360 8
	HOLMES CHARLES C	374-5457+0
	HUCKABY R	374-2932 9
	JONES FRANKLIN D	374-5375
	JORDAN EARL	374-6610
	IOV CECIL B	374_2374 0
	KELLEY STACEY	374-5153
	KINCAID S W	374-2565
	KINCAID S W KUDELKA H W LANDON KATHERINE	374-2495 8
	LANDON KATHERINE	374-2561+0
	LAUSTEN CHARLES	374-2170
	LAWSON JERRY	
	LCEOMPTE HUGO R	

-

Source Haines Criss-Cross Directory

RIV	EK KD	1980
200200		
RIVER		94571 CONT.
	LECKLITER EDNA	374-2248 8
	LOSH WALLACE G	374-5824 9
	MALCOLM G W MARTIN D L	374-2615 374-5218
	MCKINNEY BEN C	374-2488
	MCKINNEY V E	374-2528
	MCWATTERS H H	
		374-2448 6
	MORTON DONALD E-MR	S 374-6759
	MUELLER FRED	374-5156
	MYERS J C	374-5316
	OGLE LILLIAN PAHL JOHN	374-5562 374-2576
	PAINE JAMES	374-5518
	POORE J J	374-2418
	QUINLIVEN CLYDE	374-5289
	RATLIFF RAYMOND F REID GEROGE L-MRS	374-2956 374-2737
	ROSE P N	374-2619
	SHROYER DONALD M	374-5106
	STANPHILL GLENN	374-2013
	STEVENS MYRTLE STEVENSON F R	374-2386 8 374-2279
+	SWIPE DISTRIBUTOR	374-5485 7
	THIEME MARGARET	374-2774
	WEAK JAMES	374-2937
	WILSON OLIVER	374-2650 374-5656 9
	WOOD HARRY WOODS OTIS	374-5656 9 374-5505 7
	ZYWICKI FRANK	374-5353
50		10.10/ h = Ov. 1
60 <b>*</b> 150 <b>*</b>	CHEVRON USA INC SMITH ENGNRNG&CONS	374-6332 9 T 374-5336 9
207	XXXX	00
300	ALLEN COYT W	374-5501 9
302*	NORTHERN TRCK&CRANE	
314 400+	ELLIOTT GEORGE E C&S AUTO WRECKING	374-2241 374-2820
400#	SCHOLTING CHARLES	374-2820
	SMITHER THERESA	374-5312 6
425	WILSON YVONNE	374-5444
441 450	HIGHLEY EARL K ECKARD BRYAN	374-2691 374-5257+0
460	XXXX	00
470	and the second of the second sec	
485	VALENTINE R J WILLIS TOM KING R L	374-5914+0
500	KING R L OWENS V I	374-2209 374-6635
501 502	STEVENSON S J	374-0035
503	SIMMS THOMAS	374-2716+0
504	GALLAGHER JACK	374-2776
505	HOUSER JOHN F	374-5175+0
507A 509	MILLER DAVID JANSEN JAN H	374-2393+0 374-5532+0
510*	AMINOIL U S A	374-5499 9
511	SERPA FRANK	374-5300
515	RIVER BANK MBL HM	274 222010
	ADCOCK CHARLES ANNAS A N	374-2220+0 374-2150 9
	BARBEE KARL	374-2920 9
	BRINSER CLINTON	374-2542+0
	BROCK WE	374-2668 6
	COLLIER ANN DOIG JACK	374-5166
	DOIG JACK ELDER HAROLD FLETCHER W K	374-5281
	FLETCHER W K	374-5840 8
	GILMORE ANTHONY S	374-2368+0
	HALSEY HURERT	374-5692+0
	GILMORE ANTHONY S GRAHAM H C HALSEY HUBERT HANSEN F W HUNTER LAWRENCE	374-2779
	HUNTER LAWRENCE	374-5593 7
	LAFLAMME HENRY J	374-2859+0
	HUNTER LAWRENCE LAFLAMME HENRY J LANZ JAMES PRITCHARD J L	374-2547
	LANZ JAMES PRITCHARD J L REDINGTON JUANITA <b>RIVER BNK MBL HM PK</b> ROSE N G SEWELL E	374-5536
*	RIVER BNK MBL HM PK	374-9992
	ROSE N G	374-5117 6
	SEWELL E	374-2143 6
	SMITH MAXINE	374-2051 6
	SEWELL E SHELDON MINNIE SMITH MAXINE SUMMA PAUL	374-5246 6
	WIENKE EDWARD	374-5867 9
	WIENKE EDWARD WILSON ALBERT R ZUMWALT ARTHUR J	374-5899+0
515		
520	MCKENZIE JOHN FISHER BROS INC GRAHAM P J DLG & SV FERREIRA THOMAS	374-5424+0
550 <b>*</b>	FISHER BROS INC	374-6353
680 <b>*</b>	FERREIRA THOMAS	374-2471+0
000	INCOLF OTFILE	014 5004 0
690	GARLICK RONALD	374-2487 6
750*	BURGETT DIESEL SERV	374-6617 9
*	DUTRA CONST CO	374-5613 7
*	REED TRUCKING	374-5533
NO #	BALDWIN PAGE JR	374-5551 8
NO # *	INGLE STEVE GARLICK RONALD BURGETT DIESEL SERV DELTA SERVICES LTD DUTRA CONST CO REED TRUCKING BALDWIN PAGE JR BLACKMORE R I SHOP 15 RUS 122 RES	374-2030
*	15 BUS 122 RES	23 NEW

-

Source Haines Criss-Cross Directory

RIVER RD 94571 RIO VIS	TA
50 BILLS VILLA	
AKERS ROSE E MRS	374-2931
ANDERSON ROBERT L BAILEY CARL	374-2096
BAIN WILLARD J	374-2320
BECKHAM ROBERT A	374-2477
BENNETT MARY A	374-2654
BENSON RUSSELL M *BILLS VILLA	374-2810
BIRD CHESTER R	374-6389 374-5366
BURKE ALICE O	374-5485
BURKE HUGH	374-5485
COLE W CRISMAN M N	374-2786
DANIEL C B	374-5436 374-6633
DICKENSON ROBERT G	374-5342
DONNELLY W V	374-5413
ELLIS R L	374-2762
FILBERT ELMER FRANKENSTEIN G	374-2969 374-5262
*GIBSON DRCTNL DRLNG	374-5514
GRAHAM ROBERT	374-2159
HACK LELAND	374-2898
HARDING F J	374-2185
HARRIS JAMES K HISE FRED	374-5535
HOLM FRED	374-2567 374-5360
HOSHALL H T	374-5132
HUTSON BLAINE	374-5125
JONES FRANKLIN D	374-5375
JORDAN EARL KELLEY STACEY	374-6610 374-5153
KINCAID S W	374-2565
KNITTLE CARMELA M LAMBERT CHARLES A	374-2653
LAMBERT CHARLES A	374-5567
LAUSTEN CHARLES	374-2170
LECOMPTE HUGO R MALCOLM G W	374-5545 374-2615
MARTIN D L	374-5218
MCKINNEY BEN C	374-2488
MCKINNEY V E	374-2528
MEWATTERS H H	374-5394
MITCHELL BASIL MORTON DONALD E MRS	374-2444
MUELLER FRED	374-5156
MYERS J C	374-5316
NELSON RAY F	374-2885
NORTON TED	374-5254
OGLE LILLIAN PAHL JOHN	374-5562 374-2576
PAINE JAMES	374-5518
PIERSON GEORGE	374-5116
POORE ROBERT	374-2418
PORTO FAYE OUINLIVEN CLYDE	374-2683 374-5289
RATLIFF RAYMOND F	374-2956
READ VERNIE	374-5356
REID GEROGE L MRS	374-2737
RENIFF VICTOR ROSE P N	374-5541
SHROYER DONALD M	374-2619
SILVEY M	374-2809
STANPHILL GLENN	374-2013
STEVENSON F R	374-2279
THIEME MARGARET	374-2774
TROXEL D R WEAK JAMES	374-5284 374-2937
WHITE RAY	374-2181
WHITEZELL H B	374-5216
WILSON OLIVER	374-2650 374-5353
ZYWICKI FRANK	
50 60*STANDARD OIL CO CAL 150*MOBIL OIL CO DSTRBR	374-6332
150*MOBIL OIL CO DSTRBR	374-5421
207A MARHOLD ROBERT MRS	374-2403
300 COPPOCK CHARLES SANCHEZ LAWRENCE	374-2704 374-2166
302*NORTHERN TRCK&CRANE	374-2124
314 ELLIOTT GEORGE E	374-2241
314 ELLIOTT GEORGE E 400*A A A CALIF ST AUTO	374-2820
*C&S AUTO WRECKING	374-2820
SCHULTING CHARLES	374-2820 374-5444
425 WILSON YVONNE 441 HIGHLEY EARL K	374-2691
450 BIRDSELL RAYMOND	374-2254
460 CARADEMOS THEODORE	374-5578
470 TOOLE VI	374-2929
403 HANSEN SILFHEN	374-2607
495 NIELSON ARDEN J 500 KING R L	374-2443 374-2209
501 OWENS LEN	374-6635
502 STEVENSON S J	374-2594
503 LESLIE STANLEY	374-2005
504 GALLAGHER JACK	374-2776
505 HOLLINGSWORTH JOHN 507A BROWN MARGARET G	374-2402 374-2403
509 HOLMES CHARLES C JR	374-6681
	374-2263

Tarc	let	Str	eet	

-

Cross Street ✓ Source Haines Criss-Cross Directory

RIVER	RD	1975

RIVER RD 94	571 CONT.
CHOCALAS PATRICIA	
*SIGNAL DILEGAS CO	
WALKER CORETTA	374-2258
511 SERPA FRANK	374-5300
515 RIVER BNK MBL HM	
ASTA PEARL	374-5458
BARRETT JAMES P	374-5249
BROOKS L G	374-2798
COLLIER ANN	374-5166
CONLEY H V	374-2423
DOIG JACK	374-6795
ELDER HAROLD	374-5281
FORD AGNES	374-6665
HANSEN F W	374-2779
JONAS GERALDINE	374-2787
LANZ JAMES	374-2547
LECKLITER EDNA	374-2248
LEFEVRE CHUCK	374-5224
MCCRAY GEORGE	374-6665
PRITCHARD J L	374-5561
RASMUSSEN C V	374-2613
REDINGTON JUANITA	374-5536
*RIVER BNK MBL HM PH	×374-9992
SHELDON ROY	374-2625
WATERMAN OSCAR	374-5279
515	
520 VARGAS ANDREA	374-2046
550*FISHER BROS INC	374-6353
651*OLYMPIAN DREDGING	374-2264
680 CHILSON JUDY	374-2581
685 CERES JAMES	374-2778
690 KOLKO JOHN MRS	374-2137
750*DUTRA CONST CO	374-6339
+GRAHAM PAUL DRILLNO	6374-6712
*REED TRUCKING	374-5533
NO #*BLACKMORE R I SHOP	
* 15 BUS 115 RES	CHIE LOR



#### Site Owner/Occupant Questionnaire

The following questions are for: (1) the current owner of the property, (2) any major occupant of the property or, if the property does not have any major occupants, at least 10% of the occupants of the property, and (3) in addition to the current owner and the occupants identified in (2), any occupant likely to be using, treating, generating, storing, or disposing of hazardous substances and/or petroleum products on or from the property. A major occupant is any occupant using at least 40% of the leasable area of the property or any anchor tenant when the property is a shopping center. In a multi-family property containing both residential and commercial uses, residential occupants do not need to respond to this questionnaire unless they are involved in or have knowledge of the commercial or other uses.

#### Address: APNs 177-110-130; 0177-110-260; 0177-150-010, Rio Vista, CA 94571

Description of Site: Approximately 350 acres of undeveloped grassland/managed wetlands at south end of Yolo Bypass bounded by Cache Slough/Sacramento River on southeast.

Question	Owner		Occupants (if applicable)			
1a. Is the property used for an industrial use?	Yes	(No)	Unk	Yes	No	Unk
Explain if yes:		U				
1b. Is any adjoining property used for an industrial use?	(Yes)	No	Unk	Yes	No	Unk
Explain if yes: <b>Property to southwest is a quarry</b>			1			
2a. Have you observed evidence of or do you have any knowledge that the property has been used for an industrial use in the past?	Yes	No	Unk	Yes	No	Unk
Explain if yes:						
2b. Have you observed evidence of or do you have any knowledge that any adjoining property has been used for an industrial use in the past?	Yes	No	Unk	Yes	No	Unk
Explain if yes: <b>Property to southwest is a quarry</b>	•			_	_	
3a. Is the property used as a gasoline station, motor repair facility, commercial printing facility, dry cleaners, photo developing laboratory, junkyard or landfill, or as a waste treatment, storage, disposal, processing, or recycling facility (if applicable, identify which)?	Yes	No	Unk	Yes	No	Unk
Explain if yes:						
3b. Is any adjoining property used as a gasoline station, motor repair facility, commercial printing facility, dry cleaners, photo developing laboratory, junkyard or landfill, or as a waste treatment, storage, disposal, processing, or recycling facility (if applicable, identify which)?	Yes	No	Unk	Yes	No	Unk
Explain if yes:	_	_	_		_	

Question		Owne	r	Occupants (if applicable)			
4a. Have you observed evidence of or do you have any knowledge that the property was previously used as a gasoline station, motor repair facility, commercial printing facility, dry cleaners, photo developing laboratory, junkyard or landfill, or as a waste treatment, storage, disposal, processing, or recycling facility (if applicable, identify which)?	Yes	No	Unk	Yes	No	Unk	
Explain if yes:							
4b. Have you observed evidence of or do you have any knowledge that any adjoining property was previously used as a gasoline station, motor repair facility, commercial printing facility, dry cleaners, photo developing laboratory, junkyard or landfill, or as a waste treatment, storage, disposal, processing, or recycling facility (if applicable, identify which)?	Yes	No	Unk	Yes	No	Unk	
Explain if yes:							
5a. Are there currently any damaged or discarded automotive or industrial batteries, petroleum products, pesticides, paints or other chemicals in individual containers of $>$ 5gal (19L) in volume or 50gal (190L) in the aggregate, stored on or used at the property or facility?	Yes	No	Unk	Yes	No	Unk	
Explain if yes:							
5b. Have you observed evidence of or do you have any knowledge that there have been previously any damaged or discarded automotive or industrial batteries, petroleum products, pesticides, paints or other chemicals in individual containers of $>$ 5gal (19L) in volume or 50gal (190L) in the aggregate, stored on or used at the property or facility? Explain if yes:	Yes	No	Unk	Yes	No	Unk	
Explain if yes:							
6a. Are there currently any industrial drums (typically 55 gal [208L]) or sacks of chemicals located on the property or at the facility?	Yes	No	Unk	Yes	No	Unk	
Explain if yes:							
6b. Have you observed evidence of or do you have any knowledge that there have been previously any industrial drums (typically 55 gal [208L]) or sacks of chemicals located on the property or at the facility?		No	Unk	Yes	No	Unk	
Explain if yes:							
7a. Have you observed evidence of or do you have any knowledge that fill dirt has been brought onto the property that originated from a contaminated site?	Yes	No	Unk	Yes	No	Unk	

		-				
7b. Have you observed evidence of or do you have any knowledge that fill dirt has been brought onto the property	Yes	No	Unk	Yes	No	Unk
that is of an unknown origin? Explain if yes:						
8a. Are there currently any pits, ponds, or lagoons located on the property in connection with waste treatment or disposal?	Yes	No	Unk	Yes	No	Unk
Explain if yes:		~				
8b. Have you observed evidence of or do you have any knowledge that there have been previously any pits, ponds, or lagoons located on the property in connection with waste treatment or disposal?	Yes	No	Unk	Yes	No	Unk
Explain if yes:						
9a. Is there currently any stained soil on the property? Explain if yes:	Yes	No	Unk	Yes	No	Unk
I to J to the		~				
9b. Have you observed evidence of or do you have any knowledge that there has been previously any stained soil on the property?	Yes	No	Unk	Yes	No	Unk
Explain if yes:						
10a. Are there currently any registered or unregistered storage tanks (aboveground or underground) located on the property?	Yes	No	Unk	Yes	No	Unk
Explain if yes:						
10b. Have you observed evidence of or do you have any knowledge that there have been previously any registered or unregistered storage tanks (aboveground or underground) located on the property?	Yes	No	Unk	Yes	No	Unk
Explain if yes:						
11a. Are there currently any vent pipe, fill pipes, or access ways indicating a fill pipe protruding from the ground on the property or adjacent to any structure located on the property?	Yes	No	Unk	Yes	No	Unk
Explain if yes:						
11b. Have you observed evidence of or do you have any knowledge that there have been previously any vent pipe, fill pipes, or access ways indicating a fill pipe protruding from the ground on the property or adjacent to any structure located on the property?	Yes	No	Unk	Yes	No	Unk
Explain if yes:						

Yes	No	Unk	Yes	No	Unk
Yes	No	Unk	Yes	No	Unk
Yes	No	Unk	Yes	No	Unk
Yes	No	Unk	Yes	No	Unk
N		TT 1	N/	N	TT 1
Yes		Unk	Yes	No	Unk
Yes	No	Unk	Yes	No	Unk
Yes	No	Unk	Yes	No	Unk
Yes	No	Unk	Yes	No	Unk
Yes	No	Unk	Yes	No	Unk
	Yes         Yes         Yes         Yes         Yes         Yes         Yes         Yes         Yes         Yes	Yes     No       Yes     No	Yes       No       Unk         Yes       No       Unk	Yes     No     Unk     Yes       Yes     No     Unk     Yes	Yes     No     Unk     Yes     No       Yes     No     Unk     Yes     No

16. Do you have any knowledge of any environmental site assessment of the property or facility that indicated the presence of hazardous substances and/or petroleum products on, or contamination of, the property or recommended further assessment of the property?	Yes	No	Unk	Yes	No	Unk
Explain if yes:						
17. Do you know of any past, threatened, or pending lawsuits or administrative proceedings concerning a release or threatened release of any hazardous substances and/or petroleum products involving the property by any owner or occupant of the property?	Yes	No	Unk	Yes	No	Unk
Explain if yes:	•					
18a. Does the property discharge wastewater, on or adjacent to the property, other than stormwater, into a stormwater sewer system?	Yes	No	Unk	Yes	No	Unk
Explain if yes:	1					
18b. Does the property discharge wastewater, on or adjacent to the property, other than stormwater, into a sanitary sewer system?	Yes	No	Unk	Yes	No	Unk
Explain if yes:	1	1			1	
19. Have you observed evidence of or do you have any knowledge that any hazardous substances and/or petroleum products, unidentified waste materials, tires, automotive or industrial batteries, or any other waste materials have been dumped above grade, buried and/or burned on the property?	Yes	No	Unk	Yes	No	Unk
Explain if yes:						
20. Is there a transformer, capacitor, or any hydraulic equipment for which there are records indicating the presence of PCBs?	Yes	No	Unk	Yes	No	Unk
Explain if yes:	•	•	·		•	

Unk – "unknown" or "no response"

#### Additional Questions

A) Describe the current use of the property.

#### **Grazing/waterfowl hunting**

B) How long has the property been used for this purpose?

#### **Approximately 30 years**

*C)* How long have you owned the property?

#### 4 years

*D*) *List the existing structures on the property and their age.* 

#### Natural gas well – approximately 70 years – Idle well, scheduled for abandonment/removal in 2024.

*E)* Describe the past uses, owners, and operators of the property. (Be as detailed as possible and note approximate time periods.)

Past uses have been entirely agriculture and natural gas exploration. Freshwater marsh until early 1940's.

*F)* Do any environmental documents exist for the Site such as environmental site assessment reports, environmental compliance audit reports, environmental permits, registrations for storage tank or any other environmentally related documents for the property?

# Yes, a Phase I was completed by GEOCON for the property under project name Powell Property in February 2019 and Cache Slough Mitigation Bank in 2022 (Project No. S1701-03-01)

This questionnaire was completed by:

Angela Lagneaux
Senior Conservation Planner
3636 American River Drive, Suite 120, Sacramento, 95864
916-622-7898
November 28, 2023